RESOURCE MAP 24

Mining Districts and Prospect Areas in New Mexico

by Virginia T. McLemore edited by Shari Kelley



New Mexico Bureau of Geology and Mineral Resources A division of New Mexico Institute of Mining and Technology

Socorro, New Mexico 2017

Mining Districts and Prospect Areas of New Mexico

by Virginia T. McLemore Shari A. Kelley (editor)

Copyright © 2017 New Mexico Bureau of Geology and Mineral Resources Nelia Dunbar, Director and State Geologist

> MAP ARC-GIS & CARTOGRAPHY Virginia T. McLemore, Mark M. Mansell, Adam Read, Leo Gabaldon

> > MANAGING EDITOR Gina D'Ambrosio

Booklet Layout & Editing Gina D'Ambrosio, Richard Arthur

> GRAPHICS Leo Gabaldon

ENVELOPE DESIGN Maureen Wilks

A division of New Mexico Institute of Mining and Technology Dr. Stephen G. Wells, President 801 Leroy Place Socorro, New Mexico 87801

> BOARD OF REGENTS Ex Officio Susana Martinez, Governor of New Mexico Dr. Barbara Damron, Secretary of Higher Education Appointed Deborah Peacock, President, 20011-2016, Corrales Jerry A. Armijo, Secretary/Treasurer, 2015-2020, Socorro Donald Monette 2015–2018, Socorro David Gonzales, 2015-2020, Farmington Myissa Weiss, Student Member, 2015–2016, Farmington

ISBN XXXXXXXXXXXXXX

New Mexico Bureau of Geology and Mineral Resources First Printing 2017

Published by Authority of State of New Mexico, NMSA 1953 Sec. 63-1-4

Printed in the United States of America Starline Printing, Albququerque, New Mexico

Available from New Mexico Bureau of Geology and Mineral Resources 801 Leroy Place, Socorro, NM 87801 (575) 835-5490 Visit our website at geoinfo.nmt.edu

Mining Districts and Prospect Areas in New Mexico

by Virginia T. McLemore edited by Shari Kelly New Mexico Bureau of Geology and Mineral Resources, Socorro, New Mexico 87801

Abstract

Minerals have been and still are an important contribution to the economy of New Mexico. More than \$43 billion worth of minerals have been produced from New Mexico since the early 1800s from 246 mining districts and prospect areas (excluding coal, oil and gas). Today, mining is still an important part of the economy of New Mexico, although to a lesser extent compared to the late 1800s and early 1900s. A mining district, as used in this report, is a group of mines and/or mineral deposits that occur in a geographically defined area (such as a mining district or coal field) that locally are determined by geologic criteria (distribution of mines and deposits, mineralogy, faults, lithology, stratigraphic horizons, common mineralization processes, age, etc.) and has had some mineral production. A prospect area is an area defined by geologic criteria (distribution of mines and deposits, mineralogy, faults, lithology, stratigraphic horizons, age, etc.) that has had no mineral production. This resource map updates reports on mining districts last published in 1966 and 1971.

Introduction

In industry, minerals refer to any rock, mineral, or other naturally occurring material of economic value, including metals, industrial minerals, energy minerals, gemstones, and aggregates. New Mexico's mineral wealth is among the richest endowments of any state in the United States. Although oil and gas are the most important mineral resource to New Mexico in terms of production value (Broadhead, 2016; McLemore et al., 2016), coal, copper, potash, industrial minerals, and aggregates are important commodities produced in the state (Table 1). Other important commodities include a variety of industrial minerals (perlite, cement, zeolites, etc.). sulfuric acid, molybdenum, gold, uranium, and silver. More than \$43 billion worth of minerals have been produced from New Mexico since the early 1800s (Table 1; excluding coal, oil and gas).

There are 246 mining districts and prospect areas described in New Mexico, summarized in Appendix 1 and located on the map. However, not all sand and gravel, crushed stone, and dimension stone operations are located in a specific mining district or prospect area, even if they were actually mined, because these low-value commodities are not constrained by geologic criteria. Undoubtedly new occurrences of metallic and industrial minerals will be located that also are not in a mining district or prospect area designated in this resource map. Thus new mining districts or prospect areas will be added to this resource map in the future. File and Northrop (1966) recognized a Guadalupe Mountains district in Otero County, but there is no evidence of mineral deposits in that exact area, so that district is no longer included as a district in this report.

Only five commodities have cumulative production from New Mexico exceeding \$1 billion (Table 1): copper, potash, uranium, aggregates, and cement. The combined total of many industrial minerals (excluding potash and aggregates) also is greater than \$1 billion. Only seven mining districts in New Mexico have total cumulative value of production exceeding \$1 billion (Appendix 2): Carlsbad potash, Ambrosia Lake subdistrict (Grants uranium district), Laguna subdistrict (Grants uranium district), Fierro-Hanover, Santa Rita, Burro Mountains (Tyrone), and Tijeras Canyon (Tijeras Cement Plant). Mardirosian (1979) reported five of these districts exceeding \$100 million in 1978. Metals production by mining district in New Mexico is in Appendix 2. Uranium production by district is in McLemore and Chenoweth (1989) and by mine in McLemore (1983a).

This report accompanies the resource map that shows the mining districts and prospect areas, and updates File and Northrop (1966), Howard (1967), and Mardirosian (1971), the last comprehensive summaries of all mining districts in New Mexico. This report begins with a brief description of the history of mining in New Mexico and is followed by discussions of previous work, mining claims, definition of a mining district, methods, and classification of mineral deposits. Short descriptions of the individual mining districts and prospect areas in New Mexico are in Appendix 1, and Appendix 2 includes metal production from selected districts. Appendix 3 is a summary of previous mining districts maps.

TABLE 1. Estimated total production of major commodities in New Mexico. Commodities are in order of estimated cumulative value (from USGS, 1902-1927; New Mexico State Inspector of Mines, 1912-1982; USBM, 1927-1990; Kelley, 1949; Northrop, 1959, 1996; Harrer, 1965; USGS, 1965; Howard, 1967; New Mexico Energy, Minerals and Natural Resources Department, 1986-2015; McLemore and Lueth, 2016; McLemore and Austin, 2016). Figures are subjected to change as more data are obtained (these are conservative estimates). *Data are from New Mexico Energy, Minerals and Natural Resources Department (2015). **Industrial minerals include the combined total of several industrial minerals (e.g., perlite, cement, decorative stone, pumice, zeolites, etc.), but excluding potash and aggregates. ***Aggregates include only sand and gravel from 1951–1997, after 1997 aggregates include crushed stone and scoria.

Commodity Years of production		Estimated quantity of production	Estimated cumulative value (\$)	Quantity of production in 2014*	Value in 2014(\$)*	Ranking in U.S. in 2014	
Copper	1804–2014	>11.5 million tons	>\$20.6 billion	171,646 short	\$1,071,057,411	3	
Potash	1951–2014	112,054,218 short tons	>\$15 billion	2,130,352 short tons	\$1,093,208,523	1	
Uranium	1948–2002	>347 million pounds	>\$4.7 billion	none	—	_	
Aggregates***	1951–2014	>666 short tons	>\$2.6 billion	11,339,585 short tons	\$93,439,942	—	
Industrial minerals**	1997–2014	40,276,083 short tons	>\$2.6 billion	1,199,137 short tons	\$77,800,389	—	
Cement	1959–2014		>\$1 billion	Included in indus- trial minerals			
Molybdenum	1931–2014	>176 million pounds	>\$852 million	13,183 pounds	\$150,194	—	
Gold	1848-2014	>3.2 million troy ounces	>\$463 million	8,580 troy ounc- es	\$10,858,944	9	
Zinc	1903–1991	>1.51 million tons	>\$337 million	none	_	_	
Silver 1848–2014		>118.7 million troy ounces	>\$279 million	22,617 troy ounces	\$431,333	7	
Lead	1883-1992	>367,000 tons	>\$56.7 million	none	—	_	
Iron	1888–2014	>6.7 million long tons	\$23 million	71,352 short tons	\$982,217		
Fluorspar	1909–1978	>721,000 tons	\$12 million	none	_	_	
Manganese	1883–1963	>1.9 million tons	\$5 million	none	—	_	
Barite	1918-1965	>37,500 tons	>\$400,000	none	_	_	
Tungsten	1940–1958	113.8 tons (>60% WO ₃)	—	none	—	—	
Niobium-tantalum	1953–1965	34,000 pounds of concentrates	_	none	_	_	
TOTAL (excluding coal)	1804–2014		>\$43 billion	_	\$2,010,776,277	13	

Beryl, tin, antimony, arsenic, vanadium, selenium, tellurium, thorium, REE, titanium, bismuth also have been produced.

Purpose of this Report

The purpose of this report is to: 1) define a mining district , 2) identify, locate, and briefly describe the mining districts and history of mining in New Mexico, 3) define the types of mineral deposits found in New Mexico, and 4) provide production data and other information on the mining districts of New Mexico.

This Mining Districts and Prospect Areas of New Mexico Resource Map is intended to provide the best data available on mining districts and prospect areas in the state. Throughout the appendices associated with this report, the district identification numbers, prefixed by DIS, and mine identification numbers, prefixed by NM, are from the New

Mexico Mines Database and refer to the districts and mines in the database listed in the text (McLemore et al., 2002, 2005a, b). Appendix 1 summarizes the mining districts found in New Mexico, whereas Appendix 2 summarizes the metal production from selected districts where non-confidential production statistics are available.

One of the concerns about releasing these data is that the general public will have ready access to locations of inactive mines and mining districts. RECREATION IN OR AROUND INACTIVE MINE SITES IS EXTREMELY DANGEROUS, AND CAN RESULT IN SERIOUS INJURY OR DEATH. STAY OUT AND STAY ALIVE! ALSO RESPECT PRIVATE LANDS! OBTAIN PERMISSION FROM PRIVATE LAND OWNERS.

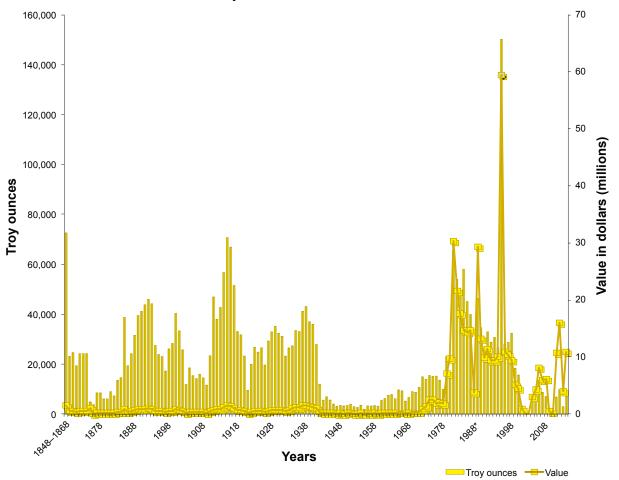


FIGURE 1. Gold production in New Mexico from 1828 to 2014.

Mining History

Mining has been an integral part of the economy of New Mexico since prehistoric times. The earliest mining in New Mexico was by Native Americans, who recovered obsidian, chert, basalt, turquoise, malachite, azurite, and fluorite for ornaments and stone tools. They also collected hematite and other mineral pigments and clay for decoration and pottery. Their houses were made of stone, adobe, and clay. Native Americans collected native copper from porphyry copper deposits along with turquoise.

The Spanish first entered New Mexico about 1534 with the expedition led by Álvar Nuñez Cabeza de Vaca. That exploration was followed in 1539 by Fray Marcos de Niza, who reported of seven cities of gold at Zuni and coined the phrase, "Land of Cibola" or "Land of the golden cities." In 1540, Francisco Vasques de Coronado led an expedition looking for gold (Jones, 1904; Christiansen, 1974). Coronado did not find any gold or silver, but he did find turquoise and led the way to future colonization. Another 40 years would pass before Juan de Oñate marched north to colonize New Mexico in 1598.

Early Spanish mining in New Mexico was centered around Mount Chalchiuitl in the Cerrillos district and also in the Old Placers (Santa Fe County) and Burro Mountains

(Grant County) districts. The first mining claim in New Mexico was established by Pedro de Abalos in the Fra Cristobal Mountains, Sierra County on March 26, 1685 (Northrop, 1996), but there is no record of any production from that claim. The Pueblo Revolt in 1680 was in part attributed to Spanish enslavement of Native Americans to work in the mines, but there is little documentation to support such accounts (Jones, 1904; Northrop, 1959). Mining by the Spanish in southern New Mexico did not

amount to much until ca. 1798, when an Apache Indian told Lt. Col. Josè Manuel Carrasco about the copper deposits inwhat is now known as the Santa Rita district. Carrasco interested Francisco Manuel Elguea to form a partnership and they were issued a land grant, the Santa Rita del Cobre Grant. By 1803 Elguea bought out Carrasco and began mining the copper at Santa Rita in earnest (Lundwall, 2012). Elguea found a ready market for copper in Mexico City for coinage. Actual production records are lacking, but Christiansen (1974) estimated that he shipped 200 mule trains annually, amounting to approximately 6,000,000 pounds of copper per year. The U.S. Army expedition of Lieutenant Pike in 1807 encountered mining at Santa Rita (Jones, 1904). The ore was shipped with little or no processing and the processing that was required involved smelting in simple adobe furnaces. Elguea died in 1809 and mining at

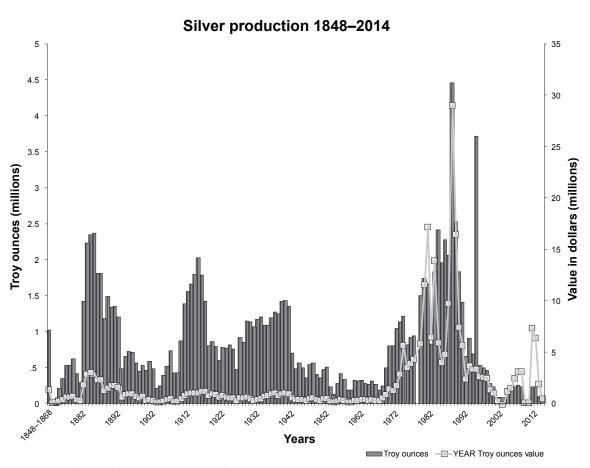


FIGURE 2. Silver production in New Mexico from 1828 to 2014.

Santa Rita diminished as a result of increasing costs, difficult transportation, Native Americans uprisings, declining copper demands in Mexico, and finally the Mexican Revolution in 1810. The records are conflicting as to who owned and operated the mines after 1809 and the mines finally closed in 1834. They were still inactive when Kearney's army visited the area in 1846 (Jones, 1904; Milbauer, 1983).

New Mexico was part of the Spanish empire until 1821, when Mexico, including New Mexico, became an independent nation. The Santa Fe Trail opened up during this time. Gold was discovered in the Ortiz Mountains in 1828, attracting many prospectors, even though New Mexico was still under the control of the Mexican government. This was one of earliest gold rushes in the West, 21 years before the California gold rush in 1949, and this discovery drew an estimated 2,000-3,000 miners to New Mexico. When the gold played out at Ortiz, many of these miners began prospecting throughout New Mexico.

The arrival of Anglos after New Mexico became part of the United States in 1848 triggered the beginning of the great metal mining period of New Mexico history. Some prospectors traveling through the state heading for the gold fields in California in the 1850s, found New Mexico to their liking and stayed. Written records of mining activity and production were still rarely preserved and conflicting stories exaggerating the mineral wealth in New Mexico are abundant in early accounts.

At first, mining was by small groups of individuals; large mining companies were not formed until the late 1880s. Prospectors had already discovered the mineral deposits in the Organ Mountains in the 1830s; the Stephenson-Bennett mine was discovered in 1849 (Dunham, 1935; Eveleth, 1983). Placer gold was discovered in the Piños Altos district in 1860, when more than 700 miners were working in the district (Milbauer, 1983). Mining had resumed at Santa Rita by the late 1850s. Mining began in the Fierro–Hanover district in 1850, Bayard district in 1858, and Fremont and Steeple Rock districts in 1860. But then the Civil War erupted in the east and the soldiers stationed in New Mexico to protect the miners from raids by Native Americans were needed in the east. Most mining in New Mexico ceased in 1862 with the invasion of New Mexico by the Confederate forces (Milbauer, 1983). Many districts remained inactive until after the war.

The end of the Civil War brought tremendous change to mining in New Mexico. Better records were kept in the late 1800s and were preserved for the future. Yearly production statistics for gold and silver are available for New Mexico starting in 1869 and for copper starting in 1882 (Figs. 1, 2, 3; USGS, 1902-1927; USBM, 1927-1990). Settlers and prospectors fled the war torn east to start new lives in the west. Soldiers were sent to New Mexico and Arizona to eliminate interference by Native Americans. The first Federal Mining Act of 1866 established rules and regulations governing prospecting and mining with provisions to

obtain private ownership of federal land containing valuable mineral resources. The act was subsequently amended in 1870 and 1872 and in the years since. The mining act further encouraged mining and prospecting in New Mexico and the mining boom of 1870–1890 began. Many districts opened up and production began as the threat by raids from Native Americans subsided. The arrival of the telegraph sent firsthand accounts of the success of miners in the area as mining continued to flourish. New mining and metallurgical techniques were developed in the late 1800s. The cyanide process was perfected in 1891 and revolutionized gold recovery. Times were exciting for the miner in the late 1800s as metal prices soared. Larger mining companies were formed to develop many deposits.

The construction of railroads in the New Mexico Territory between 1878 and 1882 brought a new wave of prospectors (Christiansen, 1974). Silver became an important product in the 1880s in many districts (Fig. 2; Appendix 1). In 1890 the Sherman Silver Act was passed, which increased the price and demand for silver. This demand was short lived. The Sherman Silver Act required the U.S. government to purchase 4.5 million troy ounces of silver per month and, hopefully, would result in inflation that would help farmers and miners in the United States. However, the U.S. Treasury soon had a surplus of silver dollars and at the same time, a number of

New mining and milling technologies were developed throughout the 20th century, which encouraged exploration and development of many deposits in the state that had been ignored in the 1800s. But booms and busts were the norm for most mining towns in New Mexico as world wars and financial slumps controlled the metals markets, as seen in the cumulative production graphs (Figs. 1, 2, 3). Demand for new commodities such as manganese, uranium, fluorite, and barite increased. Since 1900, thousands of mines and prospects have been located and numerous names given to the mining districts (File and Northrop, 1966).



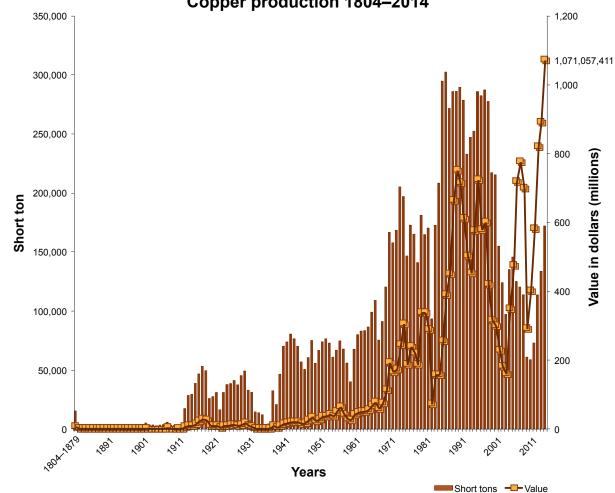


FIGURE 3. Copper production in New Mexico from 1882 to 2014.

larger industrial firms went bankrupt, resulting in the Panic of 1893. It was believed that the inflation created by the Sherman Silver Act caused the Panic and the Sherman Silver Act was repealed in 1893 by Congress. Without a guaranteed market, most silver mines in the Southwest closed, never to reopen. A depression resulted and, in some districts, only gold ore was the important resource.

In 1904, Daniel C. Jackling opened the first large, openpit mine to produce low-grade copper ore (less than 2% Cu) at Bingham Canyon, Utah. At the same time, John M. Sully arrived at Santa Rita and recognized the similarity of ore at Santa Rita to that mined at Bingham Canyon. Sully thoroughly explored the area and attempted to obtain backers (Sully, 1908). Finally, in 1909 he obtained financial backing

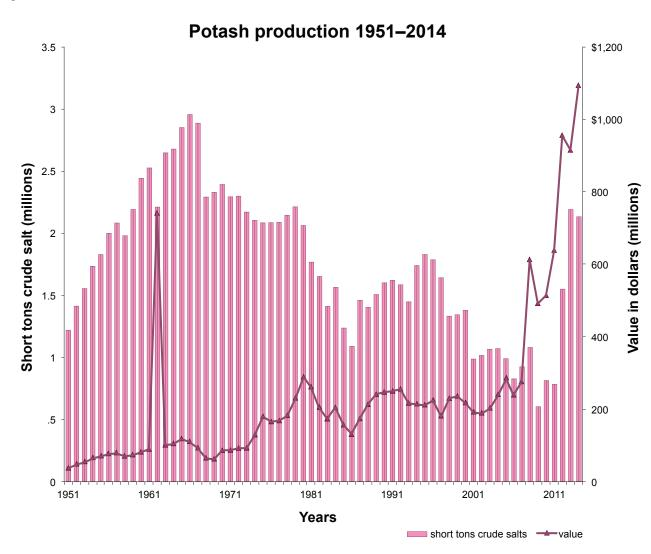


FIGURE 4. Potash production in New Mexico from 1951 to 2014.

and in 1910 production began. The first concentrator mill was erected at Hurley in 1911: flotation concentration was added in 1914 (Hodges, 1931).

Other commodities were soon developed. Fluorite was discovered and mined at Fluorite Ridge in 1909 and manganese was produced from the Little Florida Mountains in 1918 (Griswold, 1961). Manganese production resumed throughout New Mexico in 1916 for use as smelter flux at Pueblo, Colorado (Dorr, 1965). Molybdenum production began in 1918 at the Questa mine; the Questa mine finally closed in 2014.

New Mexico became a state in 1912 and in 1914 World War I began. Metal prices and production increased as metals were needed for the war effort. The annual production of minerals in New Mexico reached a peak of over \$43 million. In 1918, World War I ended and was followed by another depression, which closed many mines (Northrop, 1959). Fluorite was produced from the Cooke's Peak district in 1918 and from the Tonuco and Tortugas Mountains districts in 1919 (Appendix 1). The Ground Hog mine in the Fierro-Hanover district began production in 1928.

In 1930, the price of copper dropped from 18 to less than 10 cents per pound, but production continued at the big

mines in the area. Copper was only 5 cents per pound in 1932, forcing most of the copper mines to close (Northrop, 1959). Recovery did not occur until 1938. These fluctuations in copper, gold, and silver production are illustrated in Figures 1, 2 and 3.

Potash minerals, used in manufacturing fertilizers and in the chemical industry, were discovered by drilling for oil and gas around 1925 in the Carlsbad area, although production did not begin until 1931 (Fig. 4). Today, the Carlsbad potash district is the largest potash producing area in the United States, and New Mexico is ranked number one in national potash production.

World War II began in 1940 and once again war increased demand for metals. On October 6, 1942, the U.S. War Department closed all gold mines in the United States. Only base metals and other strategic minerals such as tin. tungsten, manganese, bervllium, fluorite, vanadium, and iron were mined. Exploration for these commodities increased and many mines went into production. The war ended in 1945 as did the Federal ban on gold mining.

Mining in New Mexico continued after the war; booms and busts in exploration and production continued to be the trend. In 1948, drilling in the Piños Altos area by the U.S.

Mining, Smelting, and Refining Co. first encountered lead-zinc ore bodies that have been more recently mined by Cyprus Metals Co. (Osterberg and Muller, 1994). The Federal government initiated incentive buying programs for domestic production of manganese (Agev et al., 1959), tungsten, and uranium in 1951. Miners could get loans from the Federal government to develop their resources. Tungsten and uranium mines in the state began production (Fig. 2) and exploration for these commodities intensified. Termination of these programs in 1956 (tungsten), 1959 (manganese) and 1965 (uranium) effectively closed many of these mines for good. In 1958, Ideal Basic Industries began construction of the Tijeras cement plant in the Tijeras Canyon district. This plant is now owned by Groupo Cementos Chihuahua, and is the only cement plant in New Mexico. Many mining districts in the state continued to see some exploration into the 1960s and 1970s as company after company examined the state, looking for the missed deposit. But most mining districts have seen insignificant production since the 1950s (Appendix 2).

For a period of nearly three decades (1951–1980), the Grants uranium district in northwestern New Mexico produced more uranium than any other uranium district in the world (Fig. 5). More than 340 million pounds of uranium oxide (U_3O_8) were produced from these uranium deposits from 1948 through 2002 (Table 1; McLemore and Chenoweth,

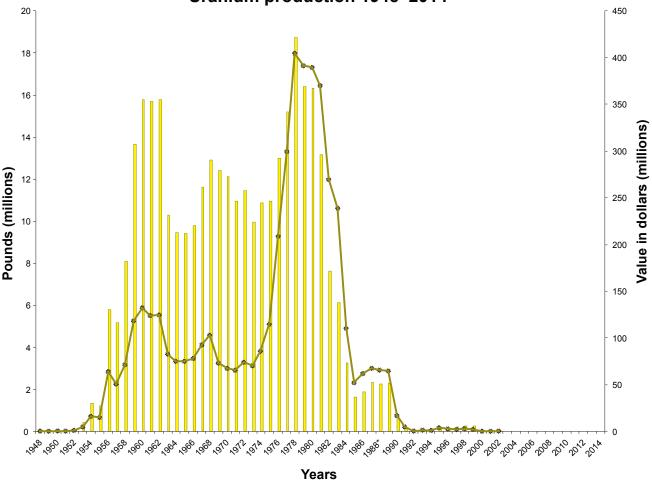


FIGURE 5. Uranium production in New Mexico from 1948 to 2002.

1989, 2016), accounting for 37.8% of the total uranium production in the United States. Uranium demand and production in New Mexico began to decline in 1980 after the Three Mile Island nuclear accident (Fig. 5), which resulted in a decrease in uranium price as the construction of many nuclear reactors throughout the United States were cancelled as the country moved to cheaper and presumably safer coalfired power plants.

Changes in the public's perception of mining and associated environmental issues during the 1970s and 1980s resulted in more than three dozen Federal environmental laws and regulations that were passed governing mine reclamation and safety, including the Clean Water Act (CWA), Comprehensive Environmental Response, Compensation and Liability Act of 1980 (CERCLA or Superfund act), Federal Mine Safety and Health Act of 1977, among others. In 1993, the Mining Act Reclamation Program (MARP) was created under the New Mexico Mining Act of 1993 to regulate mining reclamation activities for most minerals in the state.

At the same time, the production and flow of minerals in the United States and the world increased dramatically in the last 50 years as the quality of life has improved, a result of the tremendous increase in population in the world (Wagner, 2002). A shift to a more global economy has occurred in recent decades, where commodities are mined throughout the

Uranium production 1948–2014

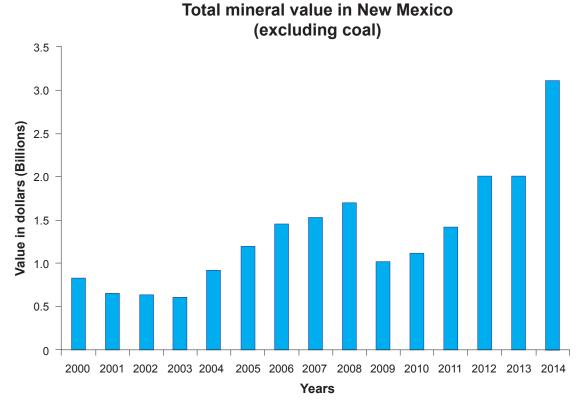


FIGURE 6. Cumulative value of mineral production produced from New Mexico from 2000 to 2014.

world and shipped to the United States cheaper than we can produce them in this country. Different types of commodities, such as rare earth elements (REE; McLemore, 2015c), tellurium (McLemore, 2016), and beryllium (McLemore, 2010c), must be mined now and in the future to support our technological life style. For example, in the 1980s computer chips were manufactured using 12 elements, whereas today more than 60 elements are required to manufacture computer chips and those elements are mined throughout the world (Committee on Critical Mineral Impacts of the U.S. Economy, 2008). Some of these commodities are referred to as critical and strategic minerals. Although no official definition of critical minerals really exists, critical minerals can be defined as any mineral that is important to industry if supply of that mineral becomes an issue. A strategic mineral can be defined as a mineral that is important to the Nation's economy (particularly for defense purposes), doesn't have many replacements, and primarily comes from foreign countries. Some of these commodities are found in New Mexico, but these areas must be evaluated to determine if they can be economically developed. Today, another important aspect of mine planning in a modern regulatory setting is the philosophy, actually, the requirement in most cases, that new mines and mine expansions must have plans and designs for closure. This philosophy is relatively new and attempts to prevent environmental accidents common in the past and has increased the cost of mining.

Although, the actual dollar value of mineral production is at record high levels because of higher commodity prices (Fig. 6), the number of mining claims, mines, and actual tonnage of produced minerals has declined in New Mexico in recent years. Figure 7 shows the active mines and exploration permit sites in New Mexico. In 2014, 226 active mines and mills were registered in New Mexico and included four coal, eight potash, 11 metallic minerals, 33 industrial minerals, and 170 aggregate and stone operations (New Mexico Mining and Minerals Division, 2015). This decline is a result of numerous complex and interrelated factors. Some of the more important factors include declining profits in mineral operations, decreased quality of ore (for example, lower grades and more difficult ore to process), competition from the global market, and a shift from coal-generated electricity to alternative energy sources. New mines face a multitude of challenges including water availability, water rights issues, public perception, access to available land, and public opposition to mining. These factors are paired with the complex regulatory process at local, state, and federal levels that requires a substantial amount of time for obtaining permits to open a mine in the United States. Permitting a mine today can take 10-25 years to complete before production can begin. All of these factors add to the increased cost of mining, resulting in fewer mines being economical to operate.

Previous Work

Since 1870, a number of maps and reports locating and describing the mining districts and prospect areas of New Mexico have been published (Table 2). One of the first mining districts maps, Jones (1915), is shown in Figure 8.

For the past 90 years, the New Mexico Bureau of Geology and Mineral Resources (NMBGMR, formerly New Mexico Bureau of Mines and Mineral Resources) has collected information on mining districts and prospect areas in the state of New Mexico. This information, mostly on paper, is currently being transformed to digital format. A preliminary report showing the mining districts in New

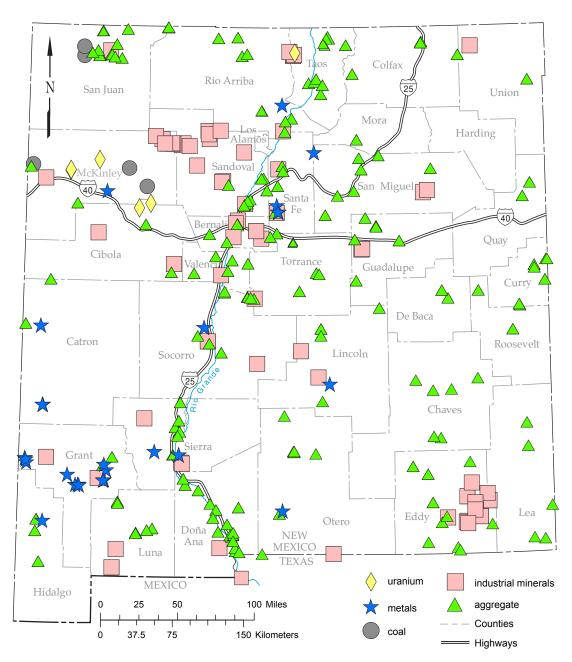


FIGURE 7. Active mines and permit sites in New Mexico.

Mexico as of 2005 was released as an Open-File Report (McLemore et al., 2005a, b). This resource map is an update of that endeavor. The map includes information from the New Mexico Mines Database on the mining districts in the state and includes most industrial minerals found in New Mexico (McLemore and Austin, 2017). Industrial minerals and rocks are any rock, mineral, or other naturally occurring substance of economic value, excluding most metals and gemstones. Industrial minerals and rocks are used in the manufacture of many products, from ceramics to plastics and refractories to paper. The coal fields are described in Hoffman (1996, 2017) and are not included in this resource map. Uranium districts are included in this resource map, primarily from McLemore and Chenoweth (1989, 2017 [in press]), because most of the uranium districts also have subsequent Federal regulations. Typical locatable minerals

produced or have potential to produce other metals.

The Mining Act of 1872 grants United States citizens the right to prospect, explore, and develop minerals on public domain lands that have not been "withdrawn" from mineral entry by Congress or the Secretary of the Interior. Most mineral activities on or adjacent to Federal land are administered by the U.S. Bureau of Land Management (BLM) or the U.S. Forest Service. There are several types of mining claims. On Federal land, the Mining Act of 1872 and subsequent legislation designated minerals as locatable, leasable, or saleable (see definitions at http://www.blm.gov/id/st/en/ prog/energy___minerals/minerals.html). Locatable minerals are any minerals on Federal land that are not leasable or salable, and are managed under the Mining Act of 1872 and

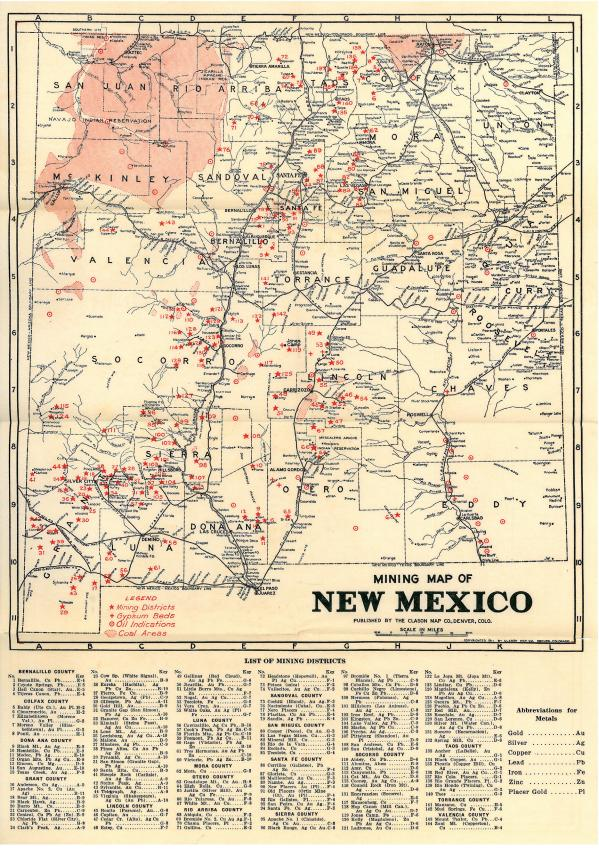


FIGURE 8. Mining districts of New Mexico. (Jones, 1915).

are gold, silver, copper, lead, zinc, molybdenum, uranium, barite, gypsum, gemstones, and certain varieties of high calcium limestone. A locatable mining claim, also known as an unpatented mining claim, provides the right to extract minerals, but no land ownership is conveyed. There are several types of locatable mining claims, as designated by the Mining Act of 1872: lode (deposits having well defined boundaries, such as veins), placer (typically unconsolidated, sedimentary deposits), mill site (site designated for milling and other processing, but must be on unmineralized ground), and tunnel site (site designated for a tunnel or adit required to develop the deposit). The locatable claims and related information can be obtained from the BLM website http://www. blm.gov/lr2000/.

Leasable minerals on Federal land include oil and gas, oil shale, geothermal resources, potash, sodium, native asphalt, solid and semisolid bitumen, bituminous rock, phosphate, sulfur, and coal that are managed by the BLM under the Mineral Leasing Act of 1920, other leasing acts, and BLM regulations. Salable minerals, also known as mineral materials, are common varieties of minerals and building materials such as sand, stone, gravel, pumice, pumicite, cinders, and clay and are managed under the Materials Act of 1947, as amended by subsequent legislation.

In addition, minerals are owned by private individuals or companies and are typically obtained by actual miners by obtaining mining leases. Patented mining claims are previous locatable mining claims where the Federal government has issued a mining patent, which gives the owner full title (ownership) to the land surface, minerals, and other resources on the claim, as specified under the Mining Act of 1872 and

the claim, as specified under the Mining Act of 1872 and non-cosubsequent legislation. However, the Interior and Related public

Table 2. Summary of reports on mining districts in New Mexico

Author(s)	Number of mining districts recognized	Мар	Types of commodities
Jones (1904, 1908)	>100	no	Mostly metals
Lindgren et al. (1910)	81	yes	Mostly metals
Hill (1912)	85	yes	Mostly metals
Jones (1915)	144	yes	Mostly metals
Ellis (1929)	75	no	Mostly metals
Lasky and Wooton (1933)	119		Metals
Northrop (1942, revised in 1959 and 1996) 14SSA-5	156 in 1941; 177 in 1959	yes	Metals, industrial minerals, coal, uranium
Falmage and Wootton (1937)	175	yes	Industrial minerals
Anderson (1955)	140	no	Metals
File and Northrop (1966)	196 (71 prospect areas)	no	Metals, industrial minerals, coal, uranium
Howard (1967)	136	no	Metals, industrial minerals, coal, uranium
Mardirosian (1971)	254		Metals, industrial minerals, coal, uranium
North and McLemore (1986)	149	yes	Silver, gold districts
Hoffman (1996)		yes	Coal
McLemore (2001)	163	yes	Silver, gold districts
McLemore and Chenoweth (1989)	87	yes	Uranium
Ackerly (1997)	140	yes	Metals, uranium
McLemore et al. (2005a, b)	269	yes	Metals, industrial minerals, coal, uranium

Agencies Appropriation Act of 1994 included a moratorium on the acceptance of new mineral patent applications, starting October 1, 1994. All mineral patent applications received after October 1, 1994, until the moratorium expires, are returned to the applicant without further action. Most Federal homestead and other Federal land patents reserved the Federal ownership of the minerals and only the surface ownership was transferred. These mixed ownership lands are known as split-estate lands.

The New Mexico State Land Office offers leases to mining companies for minerals on state trust land (see http:// www.nmstatelands.org/). The various Native American tribes throughout New Mexico control their mineral resources and offer mining leases.

The Federal Land Policy and Management Act of 1976 (FLPMA) did not amend the Mining Act of 1872, but required that all mining claims must be recorded with the BLM as well as the county courthouse. A mining plan must be filed and approved with the BLM for any mining operations on Federal land. Exploration and mining permits must be obtained from the New Mexico Mining and Minerals Division under the New Mexico Mining Act of 1993 for all disturbances to the ground, including exploration drilling and other activities and mining, for all minerals except potash, sand, gravel, caliche, borrow dirt, quarry rock, natural petroleum, coal, geothermal resources, activities regulated by the federal Nuclear Regulatory Commission and except for lands owned by Indian tribes http://www.emnrd.state.nm. us/MMD/MARP/marpmainpage.html.

Rock collecting (or rock hounding), prospecting, and non-commercial gold panning are considered a casual use of public lands under most circumstances, and are not subjected

to the Mining Act of 1872 and the New Mexico Mining Act of 1993. However, it is up to each individual to know the laws and land ownership before prospecting and mining.

Definition of a Mining District

During the California Gold Rush in 1849, the Military Governor of California established that gold can be produced from federal land without charge or hindrance (Lacy, 1995), and thus, set the stage for subsequent legislation and mining culture in the western United States, including New Mexico. Most mining laws prior to the California Gold Rush already established that the minerals on Federal land belonged to the government, even though prospecting and development were encouraged. In practice, miners typically established local mining district boundaries and regulations for prospecting and mining, essentially a consensual group of bylaws agreed to by the individual miners. Local and regional conflicts between miners still occurred and the United States Congress was asked to formalize these arrangements. In 1865, Congress established Committees on Mines and Mining in both the House and Senate.

In May 1872, after many discussions and variations of legislation, Congress passed a general mining law called, "An Act to promote the Development of the mining resources of the United States." This act declared that mineral deposits on lands belonging to the United States are free and open to exploration and purchase by citizens of the United States, according to provisions detailed in the law, and also according to local customs and to the rules established by miners in various organized districts. The 1872 Mining Law validated existing organized mining districts and authorized formation of new mining districts. At that time, some mining districts were legally defined lawful governmental entities. formed by the miners themselves to establish law and order. By-laws were written and filed at the county courthouse that defined the boundaries of the district, provided a name, and established rules and procedures for the miners (Hill, 1912; Tingley, 1998). In some mining districts, these laws included procedures for punishment of claim jumpers, robbers and murderers. Today these mining districts are often referred to as traditional or organized mining districts (Foley, 2011). The full text of the 1872 Mining Act can be found at http:// www.usminer.com/the-general-mining-act-of-1872/. The 1872 Mining Act has been modified and revised by subsequent legislation since. The discussion of these changes is beyond the scope of this report.

The importance of the traditional or organized mining districts diminished throughout western United States after the 1872 Mining Law was passed. Since the 1872 Mining Act was passed, miners no longer felt the need for formalizing the districts and the term mining district has been loosely applied to areas of mineral production in New Mexico, in some cases without regard to legal definitions and formation of bylaws (Hill, 1912). One of the earliest uses of mining districts was by Raymond (1870), who reported metal production by district in 1870. Jones (1904) stated that "most mining districts in New Mexico are very indefinite in regard to their extent or area ... "Lindgren et al. (1910, p. 46) was one of the first to recognize the geological importance of mining districts by observing that, "deposits of metallic ores rarely occur in single occurrences. They cluster characteristically in certain localities and these are designated as 'districts'. Each district is delimited simply by customs or regulations of miners within its confines, and

may contain several subdistricts or camps." File and Northrop (1966) and Howard (1967) also recognized that most mining districts in New Mexico were never formalized as prescribed by law.

Elsewhere in the western United States, the term mining district was used to include any area of mineral production. especially when reporting state and mining district mineral production by the U.S. Geological Survey (USGS) and later the U.S. Bureau of Mines (USBM) (USGS, 1902-1927; USBM, 1927-1990). Since 1990, the USGS has published the mineral yearbooks (http://minerals.usgs.gov/minerals/ pubs/myb.html) and mineral production is generally reported only for the entire state. Clark (1970) defined gold districts in California as any area that yielded gold in commercial amounts. More recently, mining districts have been defined by geologic criteria and mineral production. Keith et al. (1983) defined the mining districts in Arizona on the basis of geologic criteria, specifically similar age and style of mineralization. In the description of mining districts in Nevada, Tingley (1998) included the traditional, historical organized mining districts, but also included areas where concentrations of specific mineral deposits are known to occur in Nevada, including the nonmetallic or industrial minerals as mining districts. See Appendix 3 for more information on the evolution of the definition of mining districts in New Mexico through time.

A *mining district*, as used in this resource map, is a group of mines and/or mineral deposits that occur in a geographically defined area (such as a mining district or coal field) that locally are determined by geologic criteria (distribution of mines and deposits, mineralogy, faults, lithology, stratigraphic horizons, common mineralization processes, age, etc.) and has had some mineral production. A prospect area is an area defined by geologic criteria (distribution of mines and deposits, mineralogy, faults, lithology, stratigraphic horizons, age, etc.) that has had no mineral production. A mineral deposit is any occurrence of a valuable commodity or mineral that is of sufficient size and grade (concentration) for potential economic development under past, present, or future favorable conditions. An ore deposit is a well-defined mineral deposit that has been tested and found to be of sufficient size, grade, and accessibility to be extracted and processed at a profit over a specific time. Mineral deposits are not commonly found just anywhere in the world. Instead they are relatively rare and their formation and distribution depends upon specific natural geologic conditions or processes to form, as described in this resource map and McLemore et al. (2017). Mineral deposits require a source of constituent elements, transport and concentration mechanisms or processes, and preservation from subsequent geochemical and mechanical destruction. The requirement that an ore deposit must be extracted at a profit makes them even rarer. Mineral deposits also formed at various geologic times, through a combination of geological processes that are closely related in time (McLemore and Lueth, 2017; McLemore and Austin, 2017). Thus, mineral deposits are commonly clustered in geological provinces (i.e., mineral or mining districts) in terms of both location and time (Lindgren et al., 1910; Lindgren, 1933).

Note that many mining districts and prospect areas in New Mexico have more than one type of mineral deposit (Appendix 1). Most mining districts, prospect areas, and coal fields in New Mexico were previously defined by File and Northrop (1966). North and McLemore (1986). McLemore and Chenoweth (1989), Hoffman (1996), and

McLemore (2001) (see Appendix 3), but some districts and prospect areas have been combined and new districts and prospect areas have been added, as explained in Appendix 1. Traditionally, the USGS and USBM reported mineral production by mining districts, not by individual mines (Appendix 2; USGS, 1902-1910; USBM, 1927-1957). Because of this reporting policy, many of the districts shown on this resource map also are based on USBM-defined districts as described in these yearly reports. Most sand and gravel, crushed stone, and dimension stone mines are scattered throughout New Mexico, are found in many geologic units, and were never designated as belonging to specific mining districts. Mardirosian (1971) attempted to delineate some of these areas of common industrial minerals production as districts, but not all of them are included on this resource map. These active and inactive, low-value industrial minerals operations are generally not included in specific mining districts, because development of these operations depends upon being close to cities or highways where they are used and not because of geologic criteria. New Mexico has potential for several critical and strategic mineral resources (REE, tellurium, beryllium, etc.) and several prospect areas were added on this resource map to include these areas.

The naming of a mining district or prospect area is a complex and sometimes an arbitrary and emotional issue. File and Northrop (1966) found five factors that enter into the naming of a mining district or prospect area: 1) lode and placer mining claim names, 2) survey names, 3) post office names, 4) agency names, and 5) names from other sources. These are in themselves complicating factors, and become more so when local custom imposes a local name for a place officially named something else on a topographic map or in the official government records.

The 1872 Mining Law established procedures for locating mining claims using the public land survey, i.e. township, range, and sections. The original surveyor was allowed to name mining districts that he surveyed, but these names could be changed by mining claim owners and anyone else. Some mining districts were simply named after the nearby U.S. Post Office. Although this resource map attempts to standardize the naming of mining districts and prospect areas in New Mexico, other names will undoubtedly be used.

The names of mining districts and prospect areas as established by File and Northrop (1966) are used wherever possible on this resource map. All mining districts and prospect areas on this resource map have mineral potential and some exploration has been performed. A subdistrict is any part of the mining district that has been subdivided for any reason. Mining areas and mining regions as defined by Howard (1967) are obsolete terms and their use is no longer recommended, although these areas can be identified as a subdistrict. Mining camps are now defined as mining districts or subdistricts. The boundaries of mining districts and prospect areas on this resource map are generally determined by historical convention or custom, geologic criteria and the

distribution of known mining claims, mines and deposits, especially producing mines. Even the mining district boundaries are expected to change with time as additional prospecting and development occurs and as inventories of historical mines are completed.

Some of the challenges in identifying a unique mining district and prospect area name include synonyms or aliases, spelling variations, confusion with names of mining camps and subdistricts, legislative changes in the county boundar-

Mining and production records are generally poor, particularly for the earliest times and many early records are conflicting. The data reported in this report are the best data available and were obtained from publically available published and unpublished sources (NMBGMR file data). Proprietary data were not included in this report. However, mining district data are subject to change as new data are obtained, therefore updates to this resource map are expected. The dollar value of production used throughout this resource map represents the estimated dollar value at the time of production and was not adjusted for inflation.

Gold and silver grades (or concentration), by convention are generally reported as ounces per short ton (oz/ton). Other metals and many industrial minerals are reported in weight percent (%). Uranium grades, by convention, are generally reported as weight percent (%) or parts per million (ppm) U₃O₈. Uranium production and reserves in the United States are typically reported in pounds or short tons, although many companies are beginning to use the international system that uses grams per metric ton and metric tons. Historic conventions are used in this report, unless otherwise noted.

ies, and the same name applied to different areas. Thus the assignment of a DISTRICT ID number becomes important to uniquely identify a particular mining district. This resource map attempts to include all of the known synonyms or aliases in Appendix 1.

Methods

Published and unpublished data were inventoried and compiled from lists of existing mining claims, mines and mills within New Mexico, from a literature search of published data, and from unpublished file data. Mineralized areas were examined and sampled in 1980 through 2016 by NMBGMR staff. Some information on the individual mines are included in the New Mexico Mines Database (McLemore et al., 2005a), which will be available on the NMBGMR web site sometime in the future. This resource map only includes the district portion of the New Mexico Mines Database. The New Mexico Mines Database consists of a finite collection of tables, which are linked to one another through use of unique alphanumeric mining district identification number (DISTRICT ID). This alphanumeric mining DISTRICT ID, termed "primary key" in the database, allows for information to be queried, entered without redundancy, and reported as standard output.

The production figures are the best non-confidential data available and were obtained from published and unpublished sources (NMBGMR file data). Production figures are subject to change as new data are obtained. Some resource and reserve data presented in this resource map are historical, are provided for informational purposes only, unless otherwise stated, and do not conform to Canadian National Instrument NI 43-101 requirements (http://web.cim.org/standards/documents/Block484_Doc111.pdf, accessed November 12, 2015). Historic and recent production and reserve/resource data are reported in metric or English units, according to the original publication, in order to avoid conversion errors. Stratigraphic nomenclature is currently being revised as the geologic mapping program administered by the NMBGMR progresses. An attempt has been made to use the most current stratigraphic nomenclature as suggested by Chapin et al. (2004) and Cather et al. (2013). However, changes in the stratigraphic nomenclature are expected in the future.

TABLE 3. Types of mineral deposits in New Mexico, in order of perceived age (oldest to youngest), excluding coal deposits (modified from North and McLemore, 1986, 1988; Cox and Singer, 1986; McLemore and Chenoweth, 1989, 2017; McLemore and Lueth, 1996, 2017; McLemore, 1996a, 1996b, 2001; McLemore and Austin, 2017). USGS (U.S. Geological Survey) classification from Cox and Singer (1986) and subsequent reports (see http://minerals.usgs.gov/products/depmod.html). PGE=platinum group metals. REE=rare earth elements. See Table 5 for definitions of abbreviations.

NMBGMR classification	USGS classification (USGS model number)	Commodities	Perceived age of deposit in New Mexico
Volcanogenic massive sulfide (VMS) USGS classification (USGS model number)	Volcanogenic massive sulfide (24a,b, 28a)	Au, Ag, Cu, Pb, Zn	1650–1600 Ma
Pegmatite	Pegmatite (13a-h)	Be, Li, U, Th, REE, Nb, Ta, W Sn, Zr, Hf	Probably 1450–1400 Ma, 1100–1200? Ma, some Tertiary
Vein and replacement deposits in Proterozoic rocks (formerly Precambrian veins and replacements)	Polymetallic veins, fluorite veins (22c, 26b)	Au, Ag, Cu, Pb, Zn, Mn, F, Ba	Proterozoic to Tertiary
Proterozoic iron formation	Volcanic hosted magnetite (25i)	Fe, Au	Proterozoic
Syenite/gabbro-hosted Cu-Ag-PGE	Gabbroid-associated Ni-Cu (7a)	Cu, Ag, PGE	Probably 1450–1400 Ma, could be older
Disseminated Y-Zr deposits in alkaline rocks	Alkaline complex associated zircon (11c)	Y, Zr, REE, U. Th, Hf	1100–1200 Ma
Carbonatites	Carbonatite and peralkaline intrusion-related REE deposits (10)	REE, U, Th, Nb, Ta, Zr, Hf, Fe, Ti, V, Cu, apatite, barite	400–600 Ma, one about 22 Ma
Episyenites and REE-Th-U veins	Th-REE veins (10b, 11d)	REE, U, Th, Nb, Ta	400–600 Ma
Sedimentary-iron deposits	Oolitic iron (34f)	Fe	Cambrian–Ordovician
Sedimentary-copper deposits	Sediment-hosted copper (30b)	Cu, Ag, Pb, Zn, U, V	Pennsylvanian–Permian, Triassic
Uraniferous collapse-breccia pipe (including clastic plug deposits)	Solution-collapse breccia pipe U deposits (32e)	Cu, Ag, U, Co, Se, REE?	Triassic, Jurassic
Limestone uranium deposits	none	U, V, Se, Mo	Jurassic
Sandstone uranium deposits	Sandstone uranium (30c)	U, V, Se, Mo, REE?	Pennsylvanian-Permian– Miocene
Beach placer sandstone deposits	Shoreline placer Ti (39c)	Th, REE, Zr, Hf, Ti, U, Fe, Nb, Ta	Cretaceous
Replacement iron	Iron skarn (18d)	Fe	Cretaceous–Miocene (75–50 Ma)
Porphyry Cu, Cu-Mo (±Au)	Porphyry copper (17, 20c, 21a)	Cu, Mo, Au, Ag	75–50 Ma
Cu, Pb, Zn, Fe skarn	Skarn (18a, 18c, 19a)	Au, Ag, Cu, Pb, Zn	75–40 Ma
Polymetallic vein	Polymetallic veins (22c)	Au, Ag, Cu, Pb, Zn	75–40 Ma
Porphyry Mo (±Cu, W)	Porphyry Mo-W (16, 21b)	Mo, W, Au, Ag, Be, Cu	Probably 35-25 Ma
Carbonate-hosted W-Be replacement and skarn (Mo-W-Be, F-Be, Fe-Mn)	W-Be skarns (14a)	Mo, W, Be, Pb, Zn, Cu, F, Mn	Probably 35–25 Ma
Carbonate-hosted Pb-Zn (Cu, Ag) replacement	Polymetallic replacement (19a)	Pb, Zn, Cu, Ag	75–25 Ma
Carbonate-hosted Ag-Mn (Pb) replacement	Polymetallic replacement, re- placement manganese (19a, b)	Ag, Mn, Pb, Zn	75–25 Ma
Great Plains Margin (GPM or alkaline-related) deposits (including polymetallic epithermal to mesothermal veins; gold-bearing breccias and quartz veins; porphyry Cu- Mo-Au; Cu, Pb/Zn, and Au skarns and carbonate-hosted replacement deposits; Fe skarns and replacement bodies; Th-REE-fluorite (with U and and Nb) epithermal veins)	Porphyry copper, polymetallic veins, copper skarns, iron skarns, placer gold (17, 22c, 18a,b, 18d, 39a), Th-REE veins (10b, 11d)	Au, Ag, Cu, Pb, Zn, Mo, Mn, Fe, F, Ba, Te, REE, Nb, Zr, U, Th	47–25 Ma

(continued on the next page).

TABLE 3. Types of mineral deposits in New Mexico, in order of perceived age (oldest to youngest), excluding coal deposits.

NMBGMR classification	USGS classification (USGS model number)	Commodities	Perceived age of deposit in New Mexico
Volcanic-epithermal veins	Quartz-adularia, quartz- alunite, epithermal manganese (25b,c,d,e,g, 26b, 35ª)	Au, Ag, Cu, Pb, Zn, Mn, F, Ba	35–16 Ma or younger
Rhyolite/granite-hosted tin (topaz rhyolites)	Rhyolite-hosted tin (25h)	Sn, Be, REE	28 Ma
Tin skarns	Tin skarns (15c, 14b, 14c)	Sn	_
Volcanogenic Be (volcanic-hosted replacement, volcanic-epithermal, Spor Mountain Be-F-U deposits)	Volcanogenic Be deposits	Be, F, U	Miocene-Pliocene
Carbonate-hosted Mn replacement	Replacement Mn (19b)	Mn	Miocene-Pliocene
Copper-silver (±U) vein deposits	Polymetallic veins (22c)	Cu, Ag, U	Miocene-Pliocene
Mississippi Valley-type (MVT) (here restricted to Permian Basin)	Mississippi Valley-type (MVT) (32a-d)	Cu, Pb, Ag, Zn, Ba, F	Oligocene-Pliocene
Surficial uranium deposits	none	U	Miocene-Recent
Rio Grande Rift (RGR) epithermal Mn	Epithermal Mn (25g)	Mn	Miocene-Recent
Rio Grande Rift (RGR) barite-fluorite veins	Fluorite and barite veins, poly- metallic replacement (IM26b, c, 27e, 19a)	Ba, F, Pb, Ag, U	12 Ma-Recent
Placer tungsten	none	W	Pliocene-Recent
Placer tin	Stream placer tin (39e)	Sn	Pliocene-Recent
Placer gold	Placer gold-PGE (39a)	Au, Ag	Pliocene-Recent

Classification of Mineral Deposits

Numerous classifications have been applied to mineral deposits to aid in exploration and evaluation of mineral resources (Lindgren et al., 1910; Lindgren, 1922, 1933; Eckstrand, 1984; Guilbert and Park, 1986; Cox and Singer, 1986; Roberts and Sheahan, 1988; Sheahan and Cherry, 1993; Dill, 2010). Early classifications were based on the form of the deposit or a combination of form and perceived chemical conditions of formation, such as Lindgren's (1933) classification of mineral deposits associated with igneous rocks into epithermal, mesothermal, and hydrothermal. In the 1960s and 1970s, wide acceptance of plate tectonic theories led to the recognition that similar mineral deposits occur in areas of similar tectonic settings and resulted in classifications of mineral deposits according to tectonic settings (Sillitoe, 1972, 1981, 2005; Guilbert and Park, 1986). In the 1980s, mineral deposit models became popular, incorporating tectonic setting and physical and chemical characteristics of the deposits (Cox and Singer, 1986; Roberts and Sheahan, 1988; Sheahan and Cherry, 1993). In New Mexico, North and McLemore (1986, 1988) and McLemore (2001) classified the silver and gold deposits of New Mexico according to age, mineral assemblages, form, alteration, tectonic setting, and perceived origin. Industrial minerals and rocks have been classified in many ways as well, but the most practical is alphabetically according to Kogel et al. (2006) and Dill (2010). These classification schemes, mostly based upon Guilbert and Park (1986), Cox and Singer (1986, and subsequent reports (see http://minerals.usgs.gov/products/depmod.html and Kogel et al., 2006) with some modifications and additions, is retained in this resource map (Table 3, 4).

The geologic processes that have led to the wealth of energy and mineral resources found in New Mexico are reviewed in volumes included in McLemore et al. (2017) and are only summarized Tables 3 and 4.

Acknowledgments

Robert Eveleth began collecting and archiving mining records that are part of the New Mexico Mine Archives at NMBGMR and were used in this report. Maureen Wilks deserves special recognition for her long commitment in archiving and organizing other mine data used in this resource map, providing comments in revising this resource map, and providing some of the information in Appendix 3. Special thanks to Gretchen K. Hoffman, Glen R. Jones, Christian B. Krueger, Mark Mansell, Steve Raugust, John Asafo-Akowuah, William Chenoweth, Susan Bartsch-Winkler and Miles Silberman for their involvement and assistance with this project over the years. This resource map was reviewed by David Ennis (New Mexico Mining and Minerals Division), Kevin Cook (Freeport McMoRan Inc.), Robert Eveleth (NMBGMR) and Maureen Wilks (NMBGMR). Chris Teske and Ray Hewitt of the U.S. Bureau of Land Management in Las Cruces provided mine location data and suggestions on revising some district boundaries. Funding for this project over the years was provided directly or indirectly by a variety of sources. Mineral resource assessments of northwestern New Mexico in the 1980s was funded by the U.S. Bureau of Land Management and provided the first descriptive inventory of mines, mills, prospects, and mineral deposits in that part of the state (McLemore, 1984; McLemore et al., 1984, 1986a, b, c, d, e).

(Continuted from Acknowledgments page 15.) The first compilation of uranium districts, occurrences, prospects, mills, and mines was funded by the U.S. Department of Energy and the NMBGMR, and released as McLemore (1983a). Funding for inputting uranium data into a GIS computerized database was provided in part by the U.S. Environmental Protection Agency (McLemore et al., 2002). The New Mexico State Land Office funded a mineral resource assessment of Luna County (McLemore et al., 2001). The USGS funded over the years a minerals deposit and mining district map of New Mexico, identifying significant deposits in New Mexico (Long et al., 1998), and mineral resource assessments of southern New Mexico (McLemore, 1996c; Bartsch-Winkler, 1997). The Army Corps of Engineers and USGS funded the input of data for a computerized database of Sierra and Otero Counties (Green and O'Neill, 1998). Numerous mining companies provided some production and reserve data.

TABLE 4. Types of industrial minerals and rocks deposits in New Mexico in alphabetical order (modified from Cox and Singer, 1986; Dill, 2010; McLemore and Austin, 2017). USGS classification from Cox and Singer (1986) and subsequent reports (see http://minerals. usgs.gov/products/depmod.html). Some deposits are listed in Table 2 because they are also considered to be metallic mineral resources as well as industrial minerals and rocks. Gems are included in this table, but are generally not considered industrial minerals and rocks. See Table 5 for definitions of abbreviations.

NMBGMR classification	USGS classification (USGS model number)
Adobe and earthen construction	_
Aggregate (sand and gravel)	_
Alunite and alum	_
Asbestos	Serpentine hosted asbestos (8d)
Barium minerals (Ba)	Bedded barite (31b), vein barite (31b, 27e)
Bauxite	
Beryllium minerals (Be)	_
Boron and borates	Lacustrine borates (35b.3)
Bromide	Bromine brines (35an)
Chromite	_
Clay	Sedimentary clay (31K), hydrothermal bentonite (251.1), hydrothermal kaolin (251.2), sedimentary bentonite (28e.1, 28e.2), sedimentary kaolin (31k.1, 31k.2, 31k.3), palygoskite (34e), residual kaolin (38h)
Diatomite	Lacustrine diatomite (31s)
Evaporite	_
Feldspar	Feldspar in pegmatite (13e)
Fluorspar	Fluorite veins (26b)
Garnet	_
Gems	_
Gilsonite	_
Glauconite	_
Graphite	Amorphous graphite (18k)
Gypsum and anhydrite	Bedded gypsum (35ae), lacustrine gypsum (35b.4)
Iron, iron oxide and magnetite	_
Kyanite, sillimanite, and andalusite	_
Lime	_
Limestone and dolomite	Limestone (32g)
Lithium	Lithium brines (35bm), lithium in smectites (251c)
Magnesium minerals and compounds (excluding dolomite)	Metasomatic and metamorphic replacement magnesite (1981)
Manganese	Sedimentary Mn (34b)
Mica	_
Nepheline syenite	_
Nitrogen and nitrates (guano)	_
Olivine	_
Perlite	_
Potash	Potash bearing-bedded salt (35ab)
Pozzolans and supplementary cementitious materials	_
Pumice, pumicite, and scoria (volcanic cinder)	Pumice scoria-volcanic cinders (IM25kb)
Pyrophyllite	_
Rare earth elements (REE)	Thorium-rare earth veins (11d)
Salt	Bedded salt, marine evaporite (35ac), lacustrine halite (35b.5)
continued on the next page).	

TABLE 4. Types of industrial minerals and rocks deposits in New Mexico.

	ne/quartzite carbonate (
	carbonate (
Soda ash Sodium o	
Sodium sulfate —	
Soil amendments (including humate)	
Stone (crushed, dimension) —	
Strontium minerals	
Sulfur Fumarol	lic sulfur (2
Talc Metason	natic and m
Tellurium —	
Titanium —	
Vermiculite	
Wollastonite Wollasto	onite skarn
Zeolites Sedimen	tary zeolite

As arsenic	Cd cadmium	Ge germanium	Sn tin
Au gold	Co cobalt	Mn manganese	Te tellurium
Ag silver	Cr chromium	Mo molybdenum	Th thorium
Ba barium	Cu copper	Ni nickel	U uranium
Be beryllium	F fluorine	Pb lead	V vanadium
Bi bismuth	Fe iron	REE rare-earth elements	W tungsten
Br bromine	Ga gallium	Sb antimony	Zn zinc

SGS classification (USGS model number)

te silica (30e), silica sand (39i) (35ba)

(25) metamorphic talc (18m)

n (18g) tes (250a, 250b)

125-137.

39, 183 p.

RI-4099, 9 p.

67, p. 207–220.

- Abramson, B.S., 1981, The mineralizing fluids responsible for skarn and ore formation at the Continental mine, Fierro, New Mexico, in light of REE analyses and fluid inclusion studies [M.S. thesis]: New Mexico Institute of Mining and Technology, Socorro, 143 p.
- Ackerly, N.W., 1997, An overview of the historic characteristics of New Mexico's mines: Dos Rios Consultants, Inc. Silver City, 330 p.
- Agey, W.W., Batty, J.V., Knutson, E.G., and Hanson, G.M., 1959, Operations of manganese-ore-purchasing depots at Deming, New Mexico and Wende, Arizona: U.S. Bureau of Mines, Report of Investigations RI-5462, 18 p.
- Akright, R.L., 1979, Geology and mineralogy of the Cerrillos copper district, Santa Fe County, New Mexico, in Ingersoll, R.V., Woodward, L.A., and James. H.L., eds., Santa Fe Country: New Mexico Geological Society, 30th Annual Field Conference, Guidebook, p. 257–260.
- Albritton, C.C., and Nelson, V.E., 1943, Leadzinc, and copper deposits of the Organ district, New Mexico: U.S. Geological Survey Open-File Report 43, 39 p.
- Allen, B.R., Wilson, J.L., and Hunter, J.C., 1984, Sunset Ridge fluorite deposits, Fra Cristobal Range, Sierra County, New Mexico: New Mexico Geology, v. 6, no. 1, p. 14, 33.
- Allen, M.S. and Foord, E.E., 1991, Geological, geochemical and isotopic characteristics of the Lincoln County porphyry belt: implications for regional tectonics and mineral deposits, in Barker, J.M., Kues, B.S., Austin, G.S., and Lucas, S.G., eds., Geology of the Sierra Blanca, Sacramento, and Capitan Ranges, New Mexico: New Mexico Geological Society, 42nd Annual Field Conference, Guidebook, p. 97–113.
- Allen, M.S. and McLemore, V.T., 1991, The geology and petrogenesis of the Capitan pluton, New Mexico, in Barker, J.M., Kues, B.S., Austin, G.S., and Lucas, S.G., eds., Geology of the Sierra Blanca, Sacramento, and Capitan Ranges, New Mexico: New Mexico Geological Society, 42nd Annual Field Conference, Guidebook, p. 115-127.
- Allen, P., 1979, Geology of the west flank of the Magdalena Mountains south of the Kelly mining district, Socorro County, New Mexico [M.S. thesis]: New Mexico Institute of Mining and Technology, Socorro, New Mexico Bureau of Mines and Mineral Resources Open-File Report 119, 161 p.
- Allmendinger, R.J., 1975, A model for ore genesis in the Hansonburg mining district, New Mexico [Ph.D. dissertation]: New Mexico Institute of Mining and Technology, Socorro, 190 p.
- Almquist, C L., 1986, Mineral investigation of the Sabinoso Wilderness Study area (NM-010-055), San Miguel County, New Mexico: U.S. Bureau of Mines, Report MLA 28-86, 11 p.

- Amindyas, C.A., and Brookins, D.G., 1988, Bachman, G.O., and Harbour, R.L., 1970, Geochemical study of hydrothermally Geologic map of the northern part of the altered rocks, Cerrillos porphyry copper San Andres Mountains, central New deposit, Santa Fe County, New Mexico: Mexico: U.S. Geological Survey New Mexico Journal of Science, v. 28, p. Miscellaneous Geologic Investigations Map I-600, scale 1:62,500. Anderson, E.G., 1957, The metal resources of
 - Bachman, G.O., and Mehnert, H.H., 1978, New K-Ar dates and the late Pliocene to Holocene geomorphic history of the central Rio Grande region, New Mexico: Geological Society of America Bulletin, v. 89, no. 2, p. 283–292.
 - Bachman, G.O., and Myers, D.A., 1963, Geology of the Bear Peak NE quadrangle, Doña Ana County, New Mexico: U.S. Geological Survey Miscellaneous Geologic Investigations Map I-374, scale 1:31,680.
 - Bachman, G.O., and Myers, D.A., 1969, Geology of the Bear Peak area, Doña Ana County, New Mexico: U.S. Geological Survey Bulletin 1271-C, 46 p.
 - Bachman, G.O., and Stotelmeyer, R.B., 1967, Mineral appraisal of the Bosque del Apache National Wildlife Refuge, Socorro County, New Mexico: U.S. Geological Survey Bulletin 1260-B, 9 p.
 - Bachman, G.O., Vine, J.D., Read, C.B., and Moore, G.W., 1959, Uranium-bearing coal and carbonaceous shale in La Ventana Mesa area, Sandoval County, New Mexico, in Uranium in Coal in the Western United States: U.S. Geological Survey Bulletin 1055-J, 12 p.
 - Backer, H.A., 1974, Geology of the Gila fluorspar district (Brock Canyon volcanic complex), Grant County, New Mexico [abs.], in Siemers, C. T., Woodward, L. A., and Callender, J. F., eds. Ghost Ranch: New Mexico Geological Society, 25th Annual Field Conference, Guidebook 25, p. 377.
 - Baird, C.W., Martin, K.W., and Lowry, R.M., 1980, Comparison of braided-stream depositional environments and uranium deposits at Saint Anthony underground mine, in Rautman, C.A., compiler, Geology and Mineral Technology of the Grants uranium region 1979: New Mexico Bureau of Mines and Mineral Resources Memoir 38, p. 292-298.
 - Baker, D.L., 1986, The geology and gold deposits of selected areas of the Jicarilla district, Lincoln County, New Mexico [M.S. thesis]: New Mexico Institute of Mining and Technology, Socorro, 73 p.
 - Balk, R., 1962, Geologic map of Tres Hermanas Mountains, Luna County, New Mexico: New Mexico Bureau of Mines and Mineral Resources Geologic Map 16, scale 1:48,000.
 - Ball, S.H., 1913, Sandstone copper deposits at Bent, New Mexico: Mining and Scientific Press, v. 107, p. 132–135.
 - Banks, D.A., Yardley, B.W.D., Campbell, A.R., and Jarvis, K.E., 1994, REE composition of an aqueous magmatic fluid: A fluid inclusion study from the Capitan pluton, New Mexico, USA: Chemical Geology, v. 113, p. 259-272.

- Barker, D.S., Long, L.E., Hoops, C.K., and Hodges, F.N., 1977, Petrology and Rb-Sr isotope geochemistry of intrusions in the Diablo Plateau, northern Trans-Pecos Texas magmatic province, Texas and New Mexico: Geological Society of America Bulletin, v. 88, p. 1437–1446.
- Barker, J.M., and Austin, G.S., 1999, Overview of the Carlsbad Potash District, in Potash Resources at WIPP Site: New Mexico, New Mexico Bureau of Mines and Mineral Resources Circular 207, p. 7-16.
- Barker, J.M., McLemore, V.T., Wilson, M.L. and Austin, G.S., 1989, East Grants ridge-A mineral potpourri, in Anderson, O.I., Lucas, S.G., Love, D.W., Cather, S.M., eds, Southeastern Colorado Plateau: New Mexico Geological Society, 40th Annual Field Conference, Guidebook, p. 325–329.
- Bartsch-Winkler, S., ed., 1997, Geology, Mineral and Energy Resources of the Mimbres Resource Area, New Mexico: U.S. Geological Survey Open-File Report 97-521, CD-ROM.
- Bartsch-Winkler, S. and Donatich, A.J., ed., 1995, Geology, Mineral and Energy Resources of the Roswell Resource Area, New Mexico: U.S. Geological Survey Bulletin 2063, 145 p.
- Bauer, P.W. and Lozinsky, R.P., 1991, The Bent dome-part of a major Paleozoic uplift in southern New Mexico, in Barker, J.M., Kues, B.S., Austin, G.S., and Lucas, S.G., eds. Geology of the Sierra Blanca, Sacramento, and Capitan Ranges, New Mexico: New Mexico Geological Society, 42nd Annual Field Conference, Guidebook 42, p. 175–181.
- Bazrafshan, K., 1989, Geology and geochemistry of the Hermosa mining district, Sierra County, New Mexico [Ph.D. dissertation]: New Mexico Institute of Mining and Technology, Socorro, 470 p.
- Beane, R.E., Jaramillo, C.L.E., and Bloom, M.S., 1975, Geology and base metal mineralization of the southern Jarilla Mountains. Otero County, New Mexico, in Seager, W.R., Clemons, R.E., and Callender, J.F., eds., Las Cruces Country: New Mexico Geological Society, 26th Annual Field Conference, Guidebook, p. 151–156.
- Beard, R.D., 1987, Geology and geochemistry of the central part of the Gold Hill mining district, Hidalgo and Grant Counties, New Mexico [M.S. thesis]: University of New Mexico, Albuquerque, 157 p.
- Beard, R.D., and Brookins, D.G., 1988. Geology and mineral deposits of the Gold Hills, Hidalgo and Grant Counties, New Mexico, in Mack, G.H., Lawton, T.F., and Lucas, S.G., eds., Cretaceous and Laramide tectonic evolution of southwestern New Mexico: New Mexico Geological Society, Annual Field Conference, Guidebook 39, p. 203–210.
- Behr, C., 1988, Geochemical analyses of ore fluids from the St. Cloud-U.S. Treasury vein system, Chloride mining district, New Mexico [M.S. thesis]: New Mexico Institute of Mining and Technology, Socorro, 125 p.

- Benjovsky, T.D., 1945, Reconnaissance survev of the Headstone mining district, Rio Arriba County, New Mexico: New Mexico Bureau of Mines and Mineral Resources Circular 11, 10 p.
- Biggerstaff, B.P., 1974, Geology and ore deposits of the Steeple Rock-Twin Peaks area, Grant County, New Mexico [M.S. thesis]: University of Texas at El Paso, 102 p. Bingler, E.C., 1963, Niobium bearing Sanostee heavy mineral deposit, San Juan Basin, northwestern New Mexico: New Mexico Bureau of Mines and Mineral
- Resources Circular 68, 63 p. Bingler, E.C., 1965, Titanium, in Mineral and water resources of New Mexico: New Mexico Bureau of Mines and Mineral Resources Bulletin 87, p. 240-241.
- Bingler, E.C., 1968, Geology and mineral resources of Rio Arriba County, New Mexico: New Mexico Bureau of Mines and Mineral Resources Bulletin 91, 158 p.
- Blakestead, R.B., 1978, Revised geology of a portion of the Kelly mining district, Socorro County, New Mexico [M.S. thesis]: University of Colorado, Boulder, 149 p., also New Mexico Bureau of Mines and Mineral Resources Open-File Report 43.
- Bloom, M.S., 1975, Mineral paragenesis and contact metamorphism in the Iarilla Mountains, Orogrande, New Mexico [M.S. thesis]: New Mexico Institute of Mining and Technology, Socorro, 107 p. Boadi, I.O., 1986, Gold mineralization and
- Precambrian geology of the Hopewell area, Rio Arriba County, New Mexico [M.S. thesis]: New Mexico Institute of Mining and Technology, Socorro, 128 p. Bornhorst, T.J., and Kent, G.R., 1985,
- Geochemistry of host-rock alteration at the Eberle mine, Mogollon mining district, southwestern New Mexico: New Mexico Bureau of Mines and Mineral Resources Circular 199, p. 7-16.
- Bradbury, J.P., 1966, Pleistocene-Recent geologic history of Zuni Salt Lake, New Mexico, in Northrop, S.A., Read, C.B, eds., Taos-Raton-Spanish Peaks Country (New Mexico and Colorado), New Mexico Geological Society, 17th Annual Field Conference, Guidebook p. 119.
- Bradbury, J.P., 1967, Origin, paleolimnology, and limnology of Zuni Salt Lake maar, west-central New Mexico [Ph.D. dissertation]: University New Mexico, Albuquerque, 248 p.
- Briggs, J. P., 1981, Mines and prospects map of the Hells Hole Further Planning Area (RARE II), Greenlee County, Arizona and Grant County, New Mexico: U.S. Geological Survey, Miscellaneous Field Studies Map MF-1344-C, scale 1:62,500.
- Briggs, J.P., 1982, Mineral investigation of the Hells Hole Roadless Area, Greenlee County, Arizona and Grant County, New Mexico: U.S. Bureau of Mines, MLA 137-82, 22 p. Briggs, J.P., 1983, Mineral investigation of the west face Sacramento Mountains
 - Roadless Area, Otero County, New Mexico: U.S. Bureau of Mines, Report MLA 27-83, 8 p.

References

New Mexico and their economic features

through 1954: New Mexico Bureau of

Mines and Mineral Resources Bulletin

1947, Lake Valley manganese deposits,

Sierra County, New Mexico: U.S. Bureau

of Mines Report of Investigations

Oscarson, R.L., 1995, Comparison of

hydrothermal alteration of Carboniferous

carbonate and siliclastic rocks in the

Valles caldera with outcrops from the

Socorro caldera, New Mexico: Journal of

Volcanology and Geothermal Research, v.

Armstrong, A.K., Silberman, M.L., Todd, V.R.,

Hoggatt, W.C., and Carten, R.B., 1978,

Geology of central Peloncillo Mountains,

Hidalgo County, New Mexico: New

Mexico Bureau of Mines and Mineral

Coronado National Forest, Part 4,

Peloncillo Mountains Unit, Cochise

County, Arizona, and Hidalgo County,

New Mexico: U.S. Bureau of Mines,

Mineral Lands Assessment, Open-File

deposits of Little Whitewater Canyon,

Holt Gulch, and Goddard Canyon,

Catron County, New Mexico [M.S. the-

sis]: University of Texas at El Paso, 63 p.

tematics of bentonite and shale in a con-

tact metamorphic zone, Cerrillos, New

Mexico: Clays and Clay Minerals, v. 34,

Pedro Mountains, Santa Fe County, New

Mexico: New Mexico Bureau of Mines

and Mineral Resources Bulletin 77, 50 p.

tion of ring fracture domes and their

control in the Mogollon mining district,

Catron County, New Mexico [M.S. the-

sis]: Las Cruces, New Mexico State

Bachman, G.O., 1968, Geology of the

Mockingbird Gap quadrangle, Lincoln

and Socorro Counties, New Mexico:

U.S. Geological Survey Professional Paper

1957, Reconnaissance of geology and

uranium occurrences of the upper

Alamosa Creek Valley, Catron County,

New Mexico: U.S. Geological Survey

Trace Elements Investigation Report TEI

Bachman, G.C, Baltz, E.H. and Griggs, R.L.

Avery, D.C., 1988, Flow structures and zona-

Atkinson, W.W., Jr., 1961, Geology of the San

Aronson, J.L., and Lee, M., 1986, K/Ar sys-

Arnold, R.I., 1974, Geology and mineral

Armstrong, R.C., 1993, Mineral appraisal of

Resources Circular 158, 18 p.

Report MLA 18-93, 38 p.

p. 483–487.

University, 53 p.

594-J, 43 p.

521, 40 p.

Armstrong, A.K., Renault, J.R., and

Apell, G.A., Hazen, S.W., and Howe, E.G.,

- Broadhead, R., 2016, Petroleum geology, in McLemore, V.T., Timmons, S., and Wilks, M., eds., Energy and Mineral deposits in New Mexico: New Mexico Bureau of Geology and Mineral Resources, Memoir 50 and New Mexico Geological Society, Special Publication 13, (in press).
- Broderick, J.C., 1984, The geology of Granite Hill, Luna County, New Mexico [M.S. thesis]: University of Texas at El Paso, 89 p.
- Bromfield, C.S., and Wrucke, C.T., 1961, Reconnaissance geologic map of the Cedar Mountains, Grant and Luna Counties, New Mexico: U.S. Geological Survey, Mineral Investigations Field Studies Map MF-159, scale 1:62,500.
- Bundy, W.M., 1958, Wall-rock alteration in the Cochiti mining district, New Mexico: New Mexico Bureau of Mines and Mineral Resources Bulletin 59, 71 p.
- Campbell, A.R., Banks, D.A., Phillips, R.S., and Yardley, B.W.D., 1995, Geochemistry of the Th-U-REE mineralizing fluid. Capitan Mountains, New Mexico, USA: Economic Geology, v. 90, p. 1273–1289.
- Campbell, A.R., Porter, J.A., and Douglass, S.E., 1991, Fluid inclusion investigation of the mid-Tertiary Helen Rae gold mine, Nogal district, New Mexico, in Barker, I.M., Kues, B.S., Austin, G.S., and Lucas, S.G., eds., Geology of the Sierra Blanca, Sacramento and Capitan Ranges, New Mexico: New Mexico Geological Society 42nd Annual Field Conference, Guidebook, p. 317-321.
- Cather, S.M., Zeigler, K.E., Mack, G.H., and Kellev, S.A., 2013, Toward standardization of Phanerozoic stratigraphic nomenclature in New Mexico: Rocky Mountain Geology, v. 48, p. 101–124.
- Chamberlin, R.M., 1974, Geology of the Council Rock district, Socorro County, New Mexico [M. S. thesis]: New Mexico Institute of Mining and Technology, Socorro, 143 p., also New Mexico Bureau of Mines and Mineral Resources Open-File Report 40.
- Chamberlin, R.M., 1980, Cenozoic stratigraphy and structure of the Socorro Peak volcanic center, central New Mexico [Ph.D dissertation]: Colorado School of Mines, Golden, 532 p., also New Mexico Bureau of Mines and Mineral Resources Open-File Report 118.
- Chamberlin, R.M., 1981, Uranium potential of the Datil Mountains-Pie Town area, Catron County, New Mexico: New Mexico Bureau Mines Mineral Resources Open-File Report, 138, 58 p.
- Chamberlin, R.M., Logsdon, M.J., Eveleth, R.W., Bieberman, R.A., Roybal, G.H., Osburn, J.C. North, R.M., McLemore, V.T., and Weber, R.H., 1982, Preliminary evaluation of the mineral-resource potential of the Sierra Ladrones Wilderness Study Area, Socorro County, New Mexico: New Mexico Bureau of Mines and Mineral Resources Open-File Report 179, 168 p.

- Chamberlin, R.M., McIntosh, W.C., and Peters, L., 2009, 40Ar/39Ar Geochronlogy of the Jones Camp Dike, central New Mexico: an eastward projection of the Magdalena Radial Dike Swarm from under the Oligocene Socorro-Magdalena Caldera Cluster, in Lueth, V., Lucas, S.G., Chamberlin, R.M., eds., Geology of the Chupadera Mesa: New Mexico Geological Society, 60th Annual Field
- Conference, Guidebook p. 337-346. Chapin, C.E., Chamberlin, R.M., Osburn,
- G.R., White, D.W., and Sanford, A.R., 1978, Exploration framework of the Socorro geothermal area, New Mexico, in Chapin, C.E., and others, eds., Field guide to selected cauldrons and mining districts of the Datil-Mogollon volcanic field, New Mexico: New Mexico Geological Society, Special Publication 7, p. 114–129.
- Chapin, C.E., Osburn, G.R., Hook, S.C., Massingill, G L., and Frost, S.J., 1979, Coal, uranium, oil, and gas potential of the Riley-Puertecito area, Socorro County, New Mexico: New Mexico Bureau of Mines and Mineral Resources Open-File Report 103, 38 p.
- Chapin, C.E., Wilks, M., and McIntosh, W.C., 2004, Space-time patterns of Late Cretaceous to present magmatism in New Mexico; comparison with Andean volcanism and potential for future volcanism, in Tectonics, geochronology and volcanism in the southern Rocky Mountains and Rio Grande rift: New Mexico Bureau of Geology and Minerals Resources Bulletin 160, p. 13-40, http://geoinfo. nmt.edu/publications/bulletins/160/ downloads/02chapin.pdf (accessed March 29, 2012).
- Chenoweth, W.L., 1957, Radioactive titaniferous heavy-mineral deposits in the San Juan Basin, New Mexico and Colorado, in Kottlowski, F. E. and Baldwin, B., eds., Southwestern San Juan Mountains (Colorado): New Mexico Geological Society, 8th Annual Field Conference, Guidebook, p. 212–217.
- Chenoweth, W.L., 1979, Uranium in the Santa Fe area, New Mexico, in Ingersoll, R.V., Woodward, L.A., and James, H.L., eds., Santa Fe Country: New Mexico Geological Society, 30th Annual Field Conference, Guidebook, p. 261–264.
- Chenoweth, W.L. and McLemore, V.T., 2010, Uranium in the Sanostee district, San Juan County, New Mexico, in Fassett, J.E., Zeigler, K. E., and Lueth, V.W., eds., Geology of the Four Corners Country: New Mexico Geological Society, 61st Annual Field Conference Guidebook, p. 213–220.
- Christiansen, P.W., 1974, The story of mining in New Mexico: New Mexico Bureau of Mines and Mineral Resources, Scenic Trip 12, 112 p.
- Clark, E., Jr., 1895, The silver mines of Lake Valley, New Mexico: American Institute of Mining and Metallurgy Engineering Transactions, v. 24, p. 138–167.
- Clark, K.F., and Read, C.B., 1972, Geology and ore deposits of Eagle Nest area, New Mexico: New Mexico Bureau of Mines and Mineral Resources Bulletin 94, 152 p.

- Clark, W.B., 1970, Gold districts of California: California Division of Mines and Geology, Bulletin 193, 216 p.
- Clemons, R.E., 1982, Geology of Florida Gap quadrangle, Luna County, New Mexico: New Mexico Bureau of Mines and Mineral Resources Geologic Map 52, scale 1:24.000.
- Clemons, R.E., 1984, Geology of Capitol Dome quadrangle, Luna County, New Mexico: New Mexico Bureau of Mines and Mineral Resources, Geologic Map 56, scale 1:24,000.
- Clemons, R.E., and Brown, G.A., 1983, Geology of Gym Peak quadrangle, Luna County, New Mexico: New Mexico Bureau of Mines and Mineral Resources Geologic Map 58, scale 1:24,000.
- Coles, D.W., 1991, Alteration, mineralization and fluid chemistry of the Carache Canvon gold prospect, Santa Fe, New Mexico [abs.]: Geological Society of America, Abstracts with Programs, v. 23, p. 12.
- Collins, G.E., 1957, Reconnaissance of uranium in the Mogollon mining district, Catron County, New Mexico: U.S. Atomic Energy Commission, Technical Memorandum Report DAO-4-TM-7, 20 p.
- Collins, G.E., and Nye, T.S., 1957, Exploration drilling in the Ladron Peak area, Socorro County, New Mexico: U.S. Atomic Energy Commission, Technical Memorandum Report DAO-4-TM-8, 25 p.
- Committee on Critical Mineral Impacts of the U.S. Economy, 2008, Minerals, Critical Minerals, and the U.S. Economy: Committee on Earth Resources, National Research Council, ISBN: 0-309-11283-4, 264p., http://www.nap.edu/catalog/ 12034.html
- Cook, K.H., 1986, Conodont color alteration: a possible tool for ore deposits [M.S. thesis]: New Mexico Institute of Mining and Technology, Socorro, 125 p.
- Cook, S.S., 1993, Supergene copper mineralization at the Tyrone mine, Grant County, New Mexico [abs.]: Society for Mining, Metallurgy and Exploration, Inc., 1993 Annual Meeting and Exhibit, Program with Abstracts, p. 139.
- Cook, S.S., 1994, The geologic history of supergene enrichment in the porphyry copper deposits of southwestern North America [Ph.D. dissertation]: University of Arizona, Tucson, 163 p.
- Corbetta, P.A., 1987, Mineral investigation of a part of the Brokeoff Mountains (NM-030-112) Wilderness Study Area, Otero County, New Mexico and the Lonesome Ridge (NM-060-801) and a part of the Devil's Den (NM-060-145) Wilderness Study Areas, Eddy County, New Mexico: U.S. Bureau of Mines, Report MLA 43-87, 17 p.
- Cox, D.P., and Singer, D.A., eds., 1986, Mineral deposit models: U.S. Geological Survey Bulletin 1693, 379 p.
- Creasey, S.C., and Granger, A.E., 1953, Geologic map of the Lake Valley manganese district, Sierra County, New Mexico: U.S. Geological Survey, Map MF-9, scale 1:24,000.

- Cunningham, J.E., 1974, Geologic map and sections of Silver City quadrangle, New Mexico: New Mexico Bureau of Mines and Mineral Resources, Geologic Map 30, scale 1:24,000.
- Daggett, M., DeWitt III, 1984, Precambrian geology and metals potential of the Twinning-Gold Hill area, Taos Range, New Mexico, in Baldridge, W.S., Dickerson, P. W., Riecker, R. E., and Zidek, J. eds., Rio Grande Rift (Northern New Mexico): Northern New Mexico: New Mexico Geological Society, 35th Annual Field Conference, Guidebook, p. 187–191.
- Dale, V.B., and McKinney, W.A., 1959, Tungsten deposits of New Mexico: U.S. Bureau of Mines, Report of Investigations 5517, 72 p.
- Deal, E.G., Elston, W.E., Erb, E.E., Peterson, S.L., and Reiter, D.E., 1978, Cenozoic volcanic geology of the Basin and Range Province in Hidalgo County, southwestern New Mexico, in Bauer, P.W., Lucas, S.G., Mawer, C. K., and McIntosh, W.C., eds., Tectonic development of the southern Sangre de Cristo Mountains, New Mexico: New Mexico Geological Society. 29th Annual Field Conference, Guidebook, p. 219–229.
- DeLillo, N.J., 1991, Geology and geochemistry of gold mineralization in the Jornada Vista prospect, Fra Cristobal Range, New Mexico [M.S. thesis]: Colorado School of Mines, Golden, 97 p.
- Dill, H.G., 2010, The "chessboard" classification scheme of mineral deposits: Mineralogy and geology from aluminum to zirconium: Earth Science Reviews, v. 100, p. 1–420.
- Disbrow, A.E., and Stoll, W.C., 1957, Geology of the Cerrillos area, Santa Fe County, New Mexico: New Mexico Bureau of Mines and Mineral Resources Bulletin 48, 73 p.
- Dixon, R.L. and Seav, M.W., 1979, Report on Pecos massive sulfide project: Continental Oil Co., Anaconda Geological Document Collection, American Heritage Center, University of Wyoming, unpublished report, 123 p.
- Dorr, J.V.N., II, 1965, Manganese: New Mexico Bureau of Mines and Mineral Resources Bulletin 87, p. 183–195.
- Douglass, S.E., 1992, Characterization of alkaline rock-hosted precious and base metal mineralization in the Nogal mining district, Lincoln County, New Mexico [M.S. thesis]: New Mexico Institute of Mining and Technology, Socorro, 122 p.
- Douglass, S.E., and Campbell, A.R., 1994, Alkaline rock hosted precious and base metal mineralization, Nogal district, Lincoln County, New Mexico [abs.]: Society of Mining, Metallurgy, and Exploration (SME), 1994 Annual Meeting and Exhibit Program, p. 116.
- Douglass, S.E. and Campbell, A.R., 1995, Characterization of alkaline rock-related mineralization in the Nogal mining district, Lincoln County, New Mexico: Economic Geology, v. 89, p. 1306-1321.

- Dow, V.T., and Batty, J.V., 1961, Reconnaissance of titaniferous sandstone deposits of Utah, Wyoming, New Mexico, and Colorado: U.S. Bureau of Mines, Report of Investigations 5860, 52 p.
- Drewes, H., 1986, Geologic map of the northern part of the Animas Mountains, Hidalgo County, New Mexico: U.S. Geological Survey Miscellaneous Investigations Map I-686, scale 1:24,000. Drewes, H., 1991, Geologic map of the Big Hatchet Mountains, Hidalgo County, New Mexico: U. S. Geological Survey
- Miscellaneous Investigations Series I-2144, 9 p. Drewes, H., and Thorman, C.H., 1980a,
- Geologic map of the Steins quadrangle and the adjacent part of the Vanar quadrangle, Hidalgo County, New Mexico: U.S. Geological Survey, Miscellaneous Investigation Series Map I-1220, scale 1:24.000.
- Drewes, H., and Thorman, C.H., 1980b, Geologic map of the Cotton City quadrangle and adjacent part of the Vanar quadrangle, Hidalgo County, New Mexico: U. S. Geological Survey Miscellaneous Investigation Series Map I-1221, scale 1:24.000.
- Drewes, H., Barton, H.N., Hanna, W.F., and Scott, D.C., 1988, Mineral resources of the Big Hatchet Mountains Wilderness Study Area, Hidalgo County, New Mexico: U.S. Geological Survey Bulletin 1735-С, 22 р.
- DuHamel, J.E., Cook, S.S., and Kolessar, J., 1995, Geology of the Tyrone porphyry copper deposit, New Mexico, in Pierce, F.W. and Bolm, J.G., eds., Porphyry copper deposits of the American Cordillera: Arizona Geological Society Digest 20, p. 464–472.
- Dunham, C.K., 1935, The geology of the Organ Mountains with an account of the geology and mineral resources of Doña Ana County, New Mexico: New Mexico Bureau of Mines and Mineral Resources Bulletin 11, 272 p.
- Dunn, P.G., 1982, Geology of the Copper Flat porphyry copper deposit, Hillsboro, Sierra County, New Mexico, in Titley, S.R., ed., Advances in geology of the porphyry copper deposits: University of Arizona Press, p. 313-326.
- Dunn, P.G., 1984, Geologic studies during the development of the Copper Flat porphyry deposit: Mining Engineering, v. 36, no. 2, p. 151–160.
- Eckstrand, O.R., ed., 1984, Canadian mineral deposit types: A geological synopsis: Geological Survey of Canada, Economic Geology Report 36, 86 p.
- Eggleston, T.L., 1986, Alteration associated with the rhyolite porphyry of Kline Mountain, Black Range, New Mexico, in Clemons, R.E., King, W.E., Mack, G.H., and Zidek, J., eds., Truth or Consequences Region: New Mexico Geological Society, 37th Annual Field Conference, Guidebook, p. 19–17.
- Eggleston, T.L., Norman, D.I., Chapin, C.E., and Savin, S., 1983, Geology, alteration, and genesis of the Luis Lopez manganese district, New Mexico, in Chapin, C.E., and Callender, J.F., eds., Socorro Region

II: New Mexico Geological Society, 34th Annual Field Conference, Guidebook 34, p. 241–246.

- Eggleston, T. L. and Norman, D. I., 1983, Taylor Creek tin district: stratigraphy, structure, and timing of mineralization: New Mexico Geology, v. 5, no. 1, p. 1-4.
- Eggleston, T. L. and Norman, D. I., 1985, Geology and geochemistry of rhyolitehosted tin deposits, northern Black Range and Sierra Cuchillo, southwestern New Mexico, in Eggleston, T. L. Epithermal deposits in New Mexico: New Mexico Bureau of Mines and Mineral Resources

Circular 199, pp. 45–49. Ellis, R.W., 1929, New Mexico mineral deposits except fuels: University of New Mexico Bulletin 167, 148 p. Elston, W.E., 1957, Geology and mineral

resources of Dwyer quadrangle, Grant, Luna, and Sierra Counties, New Mexico: New Mexico Bureau of Mines and Mineral Resources Bulletin 38, 86 p.

Elston, W.E., 1960, Geology and mineral resources of Hidalgo County, New Mexico: New Mexico Bureau of Mines and Mineral Resources Open-File Report, 781 p.

Elston, W.E., 1965, Mining districts of Hidalgo County, New Mexico, in Fitzsimmons, J.P., and Balk, C.L., eds., Southwestern New Mexico II: New Mexico Geological Society, 16th Annual Field Conference, Guidebook, p. 210–214.

Elston, W.E., 1967, Summary of the mineral resources of Bernalillo, Sandoval, and Santa Fe Counties, New Mexico: New Mexico Bureau of Mines and Mineral Resources Bulletin 81, 81 p. Emanuel, K.M., 1985, Geronimo project report: unpublished report January, 18,

1985, Nicor Mineral Ventures, Inc., on file at NMBMMR archives, 30 p. Enders, M.S., 1981, The geology, mineraliza-

- tion, and exploration characteristics of the Beck mine and vicinity, Kimball mining district, Hidalgo County, New Mexico, and Cochise County, Arizona [M. S. thesis]: University of Arizona, Tucson, 109 p.
- Entwistle, L.P., 1938, The Chloride Flat mining district, New Mexico [M.S. thesis]: University of Arizona, Tucson, 92 p.

deposits near Silver City, New Mexico: New Mexico Bureau of Mines and

- Mineral Resources Bulletin 19, 70 p. Eveleth, R.W., 1979, New methods of working an old mine: New Mexico Geology, v.
- 1, p. 7–11. Eveleth, R.W., 1983a, An historical vignette-
- Stephenson-Bennett mine: New Mexico Geology, v. 5, p. 9–13, 15.
- Eveleth, R.W., 1983b, Gustav Billing, the Kelly mine, and the great smelter at Park City, Socorro County, New Mexico; in Chapin, C. E. and Callender, J. F., eds., Socorro Region II: New Mexico Geological Society, 34th Annual Field Conference, Guidebook p. 89–95.
- Eveleth, R.W., 1986, Lake Valley's famed Bridal Chamber-"a beautifully large and solid looking streak," in Clemons, R.E., King, W.E., Mack, G.A., and Zidek, J., eds., Truth or Consequences Region: New

- Entwistle, L.P., 1944, Manganiferous iron ore

Mexico Geological Society, 37th Annual Field Conference, Guidebook, p. 293-296.

- Eveleth, R.W., and Bieberman, R.A., 1984, Mineral and mineral-fuel production activities in New Mexico during 1982: New Mexico Bureau of Mines and Mineral Resources, Annual Report 1982-83, p. 27–37.
- Eveleth, R.W and Wakefield, J., 1982, Preliminary report on the Sandy No. 1 copper prospect, Glorieta mining district, Santa Fe County, New Mexico: New Mexico Bureau of Mines and Mineral Resources, unpublished report (mine archives), 6 p.
- Everett, F.D., 1953, Metal and nonmetal mineral resources in Harding County, New Mexico: Unpublished report to Arkansas-White-Red Basins Inter-Agency Committee, 6 p.
- Farnham, L.L., 1961, Manganese deposits of New Mexico: U.S. Bureau of Mines, Information Circular 8030, 176 p.
- Fay, R.O., 1983, Copper deposits in Sheep Pen Sandstone (Triassic) in Cimarron County, Oklahoma and adjacent parts of Colorado and New Mexico: Oklahoma Geological Survey Circular 86, 24 p.
- Ferguson, C.A., 1990, Geology of the Grassy 7½-minute quadrangle, Socorro County, New Mexico: New Mexico Bureau of Mines and Mineral Resources, Open-File Report 366, 40 p.
- Ferguson, H.G., 1927, Geology and ore deposits of the Mogollon mining district, New Mexico: U.S. Geological Survey Bulletin 787, 100 p.
- File, L., and Northrop, S.A., 1966, County, township, and range locations of New Mexico's Mining Districts: New Mexico Bureau of Mines and Mineral Resources Circular 84, 66 p.
- Filsinger, B., 1988, Geology and genesis of the Palm Park and Horseshoe barite deposits, southern Caballo Mountains, Doña Ana County, New Mexico [M. S. thesis]: University of Texas at El Paso, 250 p.
- Finnell, T.L., 1987, Geologic map of the Cliff quadrangle, Grant County, New Mexico: U.S. Geological Survey, Miscellaneous Geologic Investigations Map I-1768, 1:50,000.
- Fitzsimmons, J.P., and Kelley, V.C., 1980, Red Rock talc deposit, Sierra County, New Mexico: New Mexico Geology, v. 2, no.3, p. 36–38.
- Foley, J., 2011, Mining districts: a concept reborn: ICMJ Prospecting and Mining Journal, v. 81, no. 2, http://www.icmj. com/article.php?id=1453&keywords =Mining_Districts:_A_Concept_Reborn (accessed April 11, 2016).
- Foord, E.E. and Moore, S.L., 1991, Geology of the Bent dome, Otero County, New Mexico, in Barker, J. M., Kues, B. S, Austin, G. S., and Lucas, S. G., eds., Geology of the Sierra Blanca, Sacramento, and Capitan Ranges, New Mexico: New Mexico Geological Society, 42nd Annual Field Conference, Guidebook, p. 171–174.
- Force, E.R., 2000, Titanium mineral resources of the western U.S-an update: U.S. Geological Survey Open-File Report 00-442, 43 p.

- Forrester, J.D., 1972, Skarn formation and sulfide mineralization at the Continental mine, Fierro, New Mexico [Ph.D dissertation]: Cornell University, Ithaca, 204 p.
- Forureu, J., 1984, Geology, alteration, and precious metal reconnaissance of the Nogal Canyon area, San Mateo Mountains, New Mexico [M.S. thesis]: Colorado State University, Fort Collins, 163 p.
- Freeman, P.S., and Harrison, R.W., 1984 Geology and development of St. Cloud silver deposit, Sierra County, New Mexico, in Wilkins, J., Jr., Gold and silver deposits of the Basin and Range province, western USA: Arizona Geological Society, Digest, v. 15, p. 231–233.
- Freeport-McMoRan Inc., 2016, Form 10K for 2015: http://investors.fcx.com/files/ doc_financials/annual/2015/10_k2015. pdf (accessed April 5, 2016), 237 p.
- Fulp, M.S., 1982, Precambrian geology and mineralization of the Dalton Canyon Volcanic center, Santa Fe, New Mexico [M.S. thesis]: University of New Mexico, Albuquerque, 199 p.
- Fulp, M.S., 1985, Precambrian geology and mineralization of the Upper Rociada area, San Miguel County, New Mexico, in Lucas, S.G. and Zidek, J., eds., Santa Rosa, Tucumcari Region: New Mexico Geological Society, 36th Annual Field Conference, Guidebook, p. 151–152.
- Fulp, M.S., and Renshaw, J L., 1985, Volcanogenic-exhalative tungsten mineralization of Proterozoic age near Santa Fe, New Mexico, and implications for exploration: Geology, v. 13, no. 1, p. 66-69.
- Fulp, M.S., and Woodward, L.A., 1981, Precambrian metallic mineralization in New Mexico: New Mexico Geology, v. 3, no. 3, p. 33–36, 41–42.
- Fulp, M.S., and Woodward, L.A., 1990, Epithermal gold deposits from Precambrian volcanic sulfide source during Late Cenozoic continental rifting: Geology, v. 18, p. 179–182.
- Fulp, M.S., and Woodward, L.A., 1991, The Mudpuppy-Waterdog prospect, an alkalic copper-gold porphyry system in the Nogal-Bonito mining district, Lincoln County, New Mexico, in Barker, I.M., Kues, B.S., Austin, G.S., Lucas, S.G., eds., Geology of the Sierra Blanca, Sacramento, and Capitan Ranges, New Mexico: New Mexico Geological Society, 42nd Annual Field Conference, Guidebook, p. 327-328.
- Fulp, M.S., Cavin, W.J., Connolly, J.R., and Woodward, L.E., 1982, Mineralization in Precambrian rocks in the Manzanitanorth Manzano Mountains, central New Mexico, in Wells, S.G., Grambling, J.A., and Callender, J.F., eds., Albuquerque Country II: New Mexico Geological Society, 33rd Annual Field Conference, Guidebook, p. 303–304.
- Gardner, J.N., and Goff, F., 1984, Potassiumargon dates from the Jemez volcanic field: implications for tectonic activity in the north-central Rio Grande rift: northern New Mexico, in Baldrige, W.S., Dickerson, P.W., Rieker, R.E., and Zidek, J., eds., Rio Grande rift: northern New Mexico: New Mexico Geological Society, Guidebook 35, p. 75-81.

- Gates, E.E., 1985, The geology of Carrizalillo Hills, Luna County, New Mexico [M.S. thesis]: University of Texas at El Paso, 133 p.
- Geedipally, P., McLemore, V.T. and Dunbar, N., 2012, Geology and mineral deposits in the Hillsboro mining district, Sierra County, New Mexico, in Lucas, S.G., McLemore, V.T., Lueth, V.W., Spielmann, I.A., and Krainer, K., eds., Geology of the Warm Springs Region: New Mexico Geological Society, 63rd Annual Field Conference, Guidebook, p. 559-568.
- Gerwe, J.W., 1986, Ag-Ni-Co-As-U mineralization in the Black Hawk mining district, Grant County, New Mexico [M. S. thesis]: New Mexico Institute of Mining and Technology, Socorro, 85 p.
- Gese, D.D., 1985, Mineral resources of the West Potrillo Mountains/Mt. Riley (NM-030-052) Study Area and Aden Lava Flow (NM-030-053) Wilderness Study Area, Doña Ana and Luna Counties, New Mexico: U.S. Bureau of Mines, Report MLA 78-85, 19 p.
- Gibson, W.A., and Trujillo, A.D., 1966, From Indian scrapings to 85-ton trucks-The development of Chino: Mining Engineering, v. 18, no. 1, p. 54-60.
- Giles, D.L., 1974, Massive sulfide deposits in Precambrian rocks, northern New Mexico [abs.], in Siemers, C.T., Woodward, L.A., and Callender, J.F., eds., Ghost Ranch: New Mexico Geological Society, 25th Annual Field Conference, Guidebook, p. 378.
- Giles, D.L., 1991, Gold mineralization in the Cerrillos district, New Mexico [abs.], Geological Society of America, Abstracts with Programs, v. 23, p. 24.
- Giles, D.L., 1995, Cerrillos mining district, in Bauer, P.W., Kues, B.S., Dunbar, N.W., Karlstrom, K.E., and Harrison, B., eds., Geology of the Santa Fe region, New Mexico: New Mexico Geological Society, 46th Annual Field Conference, Guidebook p. 61–62.
- Giles, D.L. and Thompson, T.B., 1972, Petrology and mineralization of a molybdenum-bearing alkalic stock, Sierra Blanca, New Mexico: Geological Society of America, Bulletin, v. 83, p. 2129-2148. Gillerman, E., 1953, White Signal uranium
- deposits.in Kottlowski, F.E., ed., Southwestern New Mexico: New Mexico Geological Society, 4th Annual Field Conference, Guidebook, p. 133–137.
- Gillerman, E., 1958, Geology of the central Peloncillo Mountains, Hidalgo County, New Mexico and Cochise County, Arizona: New Mexico Bureau of Mines and Mineral Resources, Bulletin 57, 152 p. Gillerman, E., 1964, Mineral deposits of western Grant County, New Mexico: New Mexico Bureau of Mines and Mineral Resources Bulletin 83, 213 p.
- Gillerman, E., 1970, Mineral deposits and structural pattern of the Big Burro Mountains, New Mexico, in Woodward, L.A., ed., Tyrone-Big Hatchet Mountains-Florida Mountains region: New Mexico Geological Society, 21st Annual Field Conference, Guidebook, p. 115-121.

- Gillerman, E., and Whitebread, D.H., 1956, Uranium-bearing nickel-cobalt-native silver deposits in the Black Hawk district, Grant County, New Mexico: U.S. Geological Survey Bulletin 1009-K, p. 283–313.
- Glover, T.J., 1975, Geology and ore deposits of the northwestern Organ Mountains, Doña Ana County, New Mexico [M.S. thesis]: University of Texas at El Paso, 93 p.
- Goddard, E.N., 1966, Geologic map and sections of the Zuni Mountains fluorspar district, Valencia County, New Mexico: U.S. Geological Survey, Miscellaneous Geologic Investigations Map I-454, scale 1:31,680.
- Gott, G.B., and Erickson, R.L., 1952, Reconnaissance of uranium and copper deposits in parts of New Mexico, Colorado, Utah, Idaho, and Wyoming: U.S. Geological Survey Circular 219, 16 p. Grainger, J.R., 1974, Geology of the White Oaks mining district, Lincoln County, New Mexico [M.S. thesis]: University of
- New Mexico, Albuquerque, 69 p. Green, G.N. and O'Neill, J.M., 1998, Digital earth science database, Caballo resource area, Sierra and Otero counties, south-central New Mexico: U.S. Geological Survey Open-File Report OF-98-780, CD-ROM.
- Griffitts, W.R., and Alminas, H.V., 1968, Geochemical evidence for possible concealed mineral deposits near the Monticello Box, northern Sierra Cuchillo, Socorro County, New Mexico: U.S. Geological Survey Circular 600, 13 p.
- Griggs, R.L., and Wagner, H.C., 1966, Geology and ore deposits of the Steeple Rock mining district, Grant County, New Mexico: U.S. Geological Survey, Bulletin 1222-Е, 29 р.
- Griswold, G.B., 1959, Mineral deposits of Lincoln County, New Mexico: New Mexico Bureau of Mines and Mineral Resources Bulletin 67, 117 p.
- Griswold, G.B., 1961, Mineral deposits of Luna County, New Mexico: New Mexico Bureau of Mines and Mineral Resources Bulletin 72, 157 p.
- Griswold, G.B., Boy, R., Olson, R.R., and Zrinscak, P., 1989, Reconnaissance gold geochemical survey of five selected areas in southwestern New Mexico: New Mexico Bureau of Mines and Mineral Resources Open-File Report OF-357, 19 p.
- Guilbert, J.M., and Park, C.F., 1986, The geology of ore deposits: New York, W. H. Freeman, 985 p.
- Guilinger, D.R., 1982, Geology and uranium potential of the Tejana Mesa-Hubbell Draw area, Catron County, New Mexico [M.S. thesis]: New Mexico Institute of Mining and Technology, 139 p., also New Mexico Bureau of Mines and Mineral Resources, Open-File Report 176.
- Haji-Vassiliou, A., and Kerr, P.F., 1972, Uranium-organic matter association at La Bajada, New Mexico: Economic Geology, v. 67, p. 41–54.
- Hall, R.G., 1978, World nonbauxite aluminum resources-alunite: U.S. Geological Survey Professional Paper 1076-A, 35 p.
- Hannigan, B.J., 1984, Mineral investigation of the Cruces Basin Wilderness Area, Rio Arriba County, New Mexico: U.S. Bureau of Mines, MLA 15-84, 11 p.

- Harben, P., Austin, G., Hoffman, G., McLemore, Hedlund, D.C., 1977, Mineral resources of Hewitt, C.H., 1959, Geology and mineral depos-V., Caledon, M., and Barker, J., 2008, Industrial Minerals, a Staple in the Economy of New Mexico: Colorado Geological Survey, Resource Series 46, p. 11-156.
- Harley, G.T., 1934. The geology and ore deposits of Sierra County, New Mexico: New Mexico Bureau of Mines and Mineral Resources Bulletin 10, 220 p. Harley, G.T., 1940, The geology and ore
- deposits of northeastern New Mexico (exclusive of Colfax County): New Mexico Bureau of Mines and Mineral Resources Bulletin 15, 104 p.
- Harrer, C.M., 1965, Iron, in Mineral and water resources of New Mexico: New Mexico Bureau of Mines and Mineral Resources Bulletin 87, p. 176–183.
- Harrer, C.M., and Kelly, F.J., 1963, Reconnaissance of iron resources of New Mexico: U.S. Bureau of Mines, Information Circular 8190, 112 p.
- Harrison, R.W., 1986, General geology of Chloride mining district, Sierra and Catron Counties, New Mexico, in Clemons, R.E., King, W.E., Mack, G.H., and Zidek, J., eds., Truth or Consequences Region: New Mexico Geological Society, 37th Annual Field Conference, Guidebook, p. 265-272. Harrison, R.W., 1988, Mineral paragenesis,
- structure and "ore shoot" geometry at the U.S. Treasury mine, Chloride mining district, New Mexico: New Mexico Geology, v. 10, p. 10–11, 15–16.
- Harrison, R.W., 1990, Cenozoic stratigraphy, structure, and epithermal mineralization of the north-central Black Range, New Mexico, in the regional geologic framework of south-central New Mexico [Ph.D dissertation]: New Mexico Institute of Mining and Technology, Socorro, 402 p.
- Hayes, C.W., 1907, The Gila River alum deposits, New Mexico: U.S. Geological Survey Bulletin 315, p. 215–223.
- Hayes, P.T., 1964, Geology of the Guadalupe Mountains, New Mexico: U.S. Geological Survey Professional Paper 446, 69 p.
- Haves, P.T., 1982, Geologic map of Bunk Robinson Peak and Whitmire Canyon Roadless areas, Coronado National Forest, New Mexico and Arizona: U.S. Geological Survey, Map MF-1425A, scale 1:62.500.
- Hayes, P.T., and Brown, S.D., 1984, Bunk Robinson Peak and Whitmire Canvon Roadless areas, New Mexico and Arizona, in Wilderness mineral potential: U.S. Geological Survey Professional Paper 1300, v. 2, p. 799–800.
- Hayes, P.T., Light, T.D., and Thompson, J.R., 1983a, Mineral resource potential and geology of the Guadalupe Escarpment Wilderness Study Area, Eddy County, New Mexico: U.S. Geological Survey Miscellaneous Field Studies Map MF-1560A, 6 p.
- Hayes, P.T., Watts, K.C., and Hassemer, J.R., 1983b, Mineral resource potential of Bunk Robinson Peak and Whitmire Canyon Roadless area, Hidalgo County, New Mexico and Cochise County, Arizona: U.S. Geological Survey, Miscellaneous Field Studies Map MF-1425B, scale 1:62,500.

- the Hillsboro and San Lorenozo guadrangles, New Mexico: U.S. Geological Survey, Miscellaneous Field Studies Map MF-900B, scale 1:48,000.
- Hedlund, D.C., 1978a, Geologic map of the Wind Mountain quadrangle, Grant County, New Mexico: U.S. Geological Survey, Miscellaneous Field Studies Map MF-1031, scale 1:24,000.
- Hedlund, D.C., 1978b, Geologic map of the Gold Hill quadrangle, Grant County, New Mexico: U.S. Geological Survey, Miscellaneous Field Studies Map MF-1035, scale 1:24,000.
- Hedlund, D.C., 1978c, Geologic map of the Tyrone quadrangle, Grant County, New Mexico: U.S. Geological Survey, Miscellaneous Field Studies Map MF-1037, scale 1:24,000.
- Hedlund, D.C., 1978d, Geologic map of the C-Bar Ranch quadrangle, Grant County, New Mexico: U.S. Geological Survey, Miscellaneous Field Studies Map MF-1039, scale 1:24,000.
- Hedlund, D.C., 1978e, Geologic map of the Burro Peak quadrangle, Grant County, New Mexico: U.S. Geological Survey, Miscellaneous Field Studies Map MF-1040, scale 1:24,000.
- Hedlund, D.C., 1978f, Geologic map of the White Signal quadrangle, Grant County, New Mexico: U.S. Geological Survey, Miscellaneous Field Studies Map MF-1041, scale 1:24,000.
- Hedlund, D.C., 1985a, Geology, mines, and prospects of the Tyrone stock and vicinity, Grant County, New Mexico: U.S. Geological Survey Open-File Report 85-232, 32 p.
- Hedlund, D.C., 1985b, Economic geology of some selected mines in the Hillsboro and San Lorenozo quadrangles, Grant and Sierra Counties, New Mexico: U.S. Geological Survey Open-File Report 85-456, 76 p.
- Hedlund, D.C., 1990a, Geologic map and sections of the Steeple Rock quadrangle. Grant and Hidalgo Counties, New Mexico: U.S. Geological Survey Open-File Report 90-240, scale 1:24,000, 14 p.
- Hedlund, D.C., 1990b, Geology and mineral deposits of the Steeple Rock and Duncan mining districts, Grant and Hidalgo Counties, New Mexico and Greenlee County, Arizona: U.S. Geological Survey Open-File Report 90-239, 27 p.
- Hedlund, D.C., 1993, Geologic map of the Tillie Hall Peak quadrangle, Greenlee County, Arizona and Grant County, New Mexico: U.S. Geological Survey, Map GO-1715, scale 1:24,000.
- Hedlund, D.C., Hendzel, D.E., and Kness, R.F., 1984, Mineral resource potential of the Sandia Mountain Wilderness, Bernalillo and Sandoval Counties, New Mexico: U.S. Geological Survey, MAP MF-1631-A, scale 1:50,000, 15 p. of text.
- eikes, V.C., 1913, Dry placers in New Mexico, in Mineral Resources 1912, Part I: U.S. Geological Survey Mineral Yearbooks, p. 261_262.

- its of the northern Big Burro Mountains-Redrock area, Grant County, New Mexico: New Mexico Bureau of Mines and Mineral Resources Bulletin 60, 151 p.
- Hewitt, D.F., 1964, Veins of hypogene manganese oxide minerals in the southwestern United States: Economic Geology, v. 59, p. 1429-1472.
- Hewitt, D.F., and Radtke, A.S., 1967, Silverbearing black calcite in western mining districts: Economic Geology, v. 62, p. 1-21.
- Hickson, R.I., 1981, Heap leaching practices at Ortiz gold mine, Santa Fe County, New Mexico: Society of Mining Engineering preprint 81–347, 14 p.
- Hill, C.A., 1993, Sulfide/barite/fluorite mineral deposits, Guadalupe Mountains, New Mexico and west Texas: New Mexico Geology, v. 15, no. 3, p. 56–65.
- Hill, C.A., 1996, Geology of the Delaware Basin, Guadalupe, Apache, and Glass Mountains, New Mexico and West Texas: Permian Basin Section-SEPM, Publication No. 96-39, 480 p.
- Hill, G.T., 1994, Geochemistry of southwestern New Mexico fluorite deposits with possible base and precious metals exploration significance [M.S. thesis]: New Mexico Institute of Mining and Technology, Socorro, 44 p.
- Hill, J.M., 1912, The mining districts of the western United States: U.S. Geological Survey Bulletin 507, 309 p.
- Hill, R.S., 1946, Exploration of Grey Eagle, Grandview, and Royal John claims, Grant and Sierra Counties, New Mexico: U.S. Bureau of Mines, Report of Investigations 3904, 31 p.
- Hillard, P. D., 1969, Geology and beryllium mineralization near Apache Warm Springs, Socorro County, New Mexico: New Mexico Bureau of Mines and Mineral Resources Circular 103, 16 p.
- Hillesland, L.L., Worthington, W.T., and Hawkins, R.B., 1994, General geology of the Continental mine, Grant County, New Mexico, in Trip 10 and 13: Tyrone, Piños Altos, Chino, Continental, Central district, New Mexico: Bootprints along the Cordillera, Field Guide, 22 p.
- lillesland, L.L., Hawkins, R.B., and Worthington, W.T., 1995, The geology and mineralization of the Continental mine area, Grant County, New Mexico, in Pierce, F.W. and Bolm, J.G., eds., Porphyry copper deposits of the American Cordillera: Arizona Geological Society Digest 20, p. 473–483.
- Hilpert, L.S., 1969, Uranium resources of northwestern New Mexico: U.S. Geological Survey Professional Paper 603, 166 p.
- Hoag, C.K., 1991, Stratigraphic and structural controls on carbonate-hosted base metal occurrences, central Peloncillo Mountains, Hidalgo County, New Mexico [M.S. thesis]: University Arizona, Tucson, 120 p. 120.
- Iodges, F., 1931, Milling methods at the Hurley plant of the Nevada Consolidated Copper Co., Hurley, New Mexico: U.S. Bureau of Mines Information Circular 6394, 17 p.

- Hoffer, J.M., 1994, Pumice and pumicite in New Mexico: New Mexico Bureau of Mines and Mineral Resources Bulletin 140, 24 p.
- Hoffman, G.K., 1996, Coal resources of New Mexico: New Mexico Bureau of Mines and Mineral Resources, Resource Map 20, scale 1:1,000,000.
- Hoffman, G.K., 2017 (in press), Coal, in McLemore, V.T., Timmons, S., and Wilks, M., eds., Energy and Mineral deposits in New Mexico: New Mexico Bureau of Geology and Mineral Resources, Memoir 50 and New Mexico Geological Society, Special Publication 13 (in press).
- Hoggat, W.C., Silberman, M.L., and Todd, V.R., 1977, K-Ar ages of intrusive rocks of the central Peloncillo Mountains, Hidalgo County, New Mexico: Isochron/ West, no. 19, p. 3–6.
- Holmquist, R.J., 1946, Exploration of the Elk Mountain mica deposit, San Miguel County, New Mexico: U.S. Bureau of Mines, Report of Investigation 3921, 7 p.
- Homme, F.C., 1958, Contact metamorphism in the Tres Hermanas Mountains, Luna County, New Mexico [M.S. thesis]: University of New Mexico, Albuquerque, 88 p.
- Homme, F.C., and Rosenzweig, A., 1970, Contact metamorphism in the Tres Hermanas Mountains, Luna County, New Mexico, in Woodward, L.A., ed., Tyrone-Big Hatchet Mountains-Florida Mountains Region: New Mexico Geological Society, 21st Annual Field Conference, Guidebook, p. 141–145.
- Houston, R.S. and Murphy, J.F., 1970, Fossil beach placers in sandstones of Late Cretaceous age in Wyoming and other Rocky Mountain states: Wyoming Geological Association, Guidebook 22, p. 241-249.
- Houston, R.S. and Murphy, J.F., 1977, Depositional environments of Upper Cretaceous black sandstones of the Western Interior: U.S. Geological Survey Professional Paper 994-A, 29 p.
- Howard, E.V., 1967, Metalliferous occurrences in New Mexico: Phase 1, state resources development plan: State Planning Office, Santa Fe, 270 p.
- Hubbell, A.H., 1926, Pecos mine: A new lead-zinc project: Engineering and Mining Journal, v. 122, p. 1004–1012.
- Huntington, M.G., 1947, Atwood Copper group, Lordsburg district, Hidalgo County, New Mexico: U.S. Bureau of Mines, Report of Investigations 4029, 9 p.
- Isik, I., Clark, K.F., and Austin, G.S., 1994, Geology and alteration of the Kline Mountain Kaolin deposit, Sierra County, New Mexico, in Chamberlin, R.M., Kues, B.S., Cather, S.M., Barker, J.M., McIntosh, W.C., eds., Mogollon Slope (West-central New Mexico and eastcentral Arizona): New Mexico Geological Society, 45th Annual Field Conference, Guidebook, p. 311-314.

- Iskender, I., Clark, K.F., and Austin, G.S., 1994, Geology and alteration of the Kline Mountain kaolin deposit, Sierra County, New Mexico, in Mogollon Slope, West-Central New Mexico and East-central Arizona: New Mexico Geological Society, Guidebook 45, p. 311–314, http://nmgs. nmt.edu/publications/guidebooks/downloads/45/45_p0311_p0314.pdf, (accessed August 13, 2013).
- Jacobsen, L.C., 1980, Sedimentary controls on uranium ore at L-Bar deposits, Laguna district, New Mexico, in Rautman, C.A., compiler, Geology and Mineral Technology of the Grants uranium region, 1979: New Mexico Bureau of Mines and Mineral Resources Memoir 25, 294 p.
- Jahns, R.H., 1946, Mica deposits of the Petaca district, Rio Arriba County, New Mexico, with a brief description of the Ojo Caliente district, Rio Arriba County and the Elk Mountain district, san Miguel County: New Mexico Bureau of Mines and Mineral Resource, Bulletin 25, 294 p. Jahns, R.H., 1957, The Pelican area, Palomas (Hermosa) district, Sierra County, New Mexico: New Mexico Bureau of Mines and Mineral Resources Bulletin 55, 6 p. Jaworski, M.J., 1973, Copper mineralization
- of the upper Mova Sandstone, Chupadero mines area, Socorro County, New Mexico [M.S. thesis]: New Mexico Institute of Mining and Technology, Socorro, 102 p. Jenkins, D.A., 1977, Geologic evaluation of
- the EPM mining claims, East Potrillo Mountains, Doña Ana County, New Mexico [M.S. thesis]: New Mexico Institute of Mining and Technology, Socorro, 109 p.
- Jerome, S.E., Campbell, D.D., Wright, J.S., and Vitz, H.E., 1965, Geology and ore deposits of the Sacramento (High Rolls) mining district, Otero County, New Mexico: New Mexico Bureau of Mines and Mineral Resources Bulletin 86, 30 p. Jeske, R.E., 1987, Mineral resources of the Organ Mountains Wilderness Study Area (NM-030-074) Doña Ana County, New
- Mexico: U.S. Bureau of Mines Open-File Report MLA-6-87, 81 p. licha, H.L., Ir., 1954, Geology and mineral deposits of Lake Valley quadrangle, Grant, Luna, and Sierra Counties, New Mexico: New Mexico Bureau of Mines and Mineral Resources Bulletin 37, 93 p.
- Johnson, D.W., 1903, The geology of the Cerrillos Hills, New Mexico: School of Mines Quarterly, v. 25, p. 69-98.
- Johnson, M.G., 1972, Placer gold deposits of New Mexico: U.S. Geological Survey, Bulletin 1348, 46 p.
- Jones, D.M., 1990, Mid-Tertiary arcuate dikes and faults of the Rio Hondo-Red River drainages, Sangre de Cristo Mountains, New Mexico: A postulated outlying ring-fracture zone to the Miocene Questa caldera, in Bauer, P.W., Lucas, S.G., Mawer, C.K., and McIntosh, W.C., eds., Tectonic development of the southern Sangre de Cristo Mountains, New Mexico: New Mexico Geological Society, 41st Annual Field Conference, Guidebook, p. 365–368.

- Jones, F.A., 1904, New Mexico mines and minerals: Santa Fe, New Mexican Printing Company, 349 p.
- Jones, 1908, Epitome of the economic geology of New Mexico, New Mexico Bureau Immigration, 47 p.
- Jones, F.A., 1915, The Mineral Resources of New Mexico: New Mexico Bureau of Mines and Mineral Resources Bulletin 1, 77 p.
- Jones, W.R., 1965, Copper; in Mineral and water resources of New Mexico: New Mexico Bureau of Mines and Mineral Resources Bulletin 87, p. 160–176.
- ones, W.R., Hernon, R.M., and Moore, S.L., 1967, General geology of Santa Rita quadrangle, Grant County, New Mexico: U.S. Geological Survey Professional Paper 555, 144 p.
- ones, W.R., Moore, S.L., and Pratt, W.P., 1970, Geologic map of the Fort Bayard quadrangle, Grant County, New Mexico: U.S. Geological Survey, Geological Ouadrangle Map GO-865, scale 1:24,000. Kamilli, R.J., 1993, Data indicate possibility of additional deposits in Mogollon mining district: U.S. Geological Survey, Mineral Resources Newsletter, v. 4, no. 2, p. 4.
- Kamilli, R.J., 1994, The Mogollon mining district: Results from mapping, paragenesis, and fluid inclusion studies [abs.], in USGS Research on Mineral Resources-1994, Part A: U.S. Geological Survey Circular 1103-A, p. 52.
- Kamilli, R.J., and Ratté, J.C., 1995, Geologic studies of the Mogollon mining district, New Mexico; Does a porphyry system lie below?, in Pierce, F.W and Bolm, I.G., eds., Porphyry copper deposits of the American cordillera: Arizona Geological Society, Digest 20, p. 455-463.
- Katsura, K., 2009, Updated technical report on the Gold Lake property, Grant County, New Mexico: NI 43-101 report for High Desert Gold Corporation, 67 p., http:// www.highdesertgoldcorp.com/Gold_Lake_ Final_43-101_March_2009%20Sedar%20 Filed.pdf (accessed August 12, 2013).
- Kay, B.D., 1986, Vein and breccia gold mineralization and associated igneous rocks at the Ortiz mine, New Mexico, USA [M.S. thesisl: Colorado School of Mines. Golden, 179 p.
- Keith, S.B., Gest, D.E., DeWitt, E., Toll, N.W., and Everson B.A., 1983, Metallic mineral districts and production in Arizona: Arizona Bureau of Geology and Mineral Technology Bulletin 194, 62 p.
- Kelley, S., and Matheney, J.P., 1983, Geology of Anthony quadrangle, Doña Ana County, New Mexico: New Mexico Bureau of Mines and Mineral Resources, Geologic Map 54, scale 1:24,000.
- Kelley, V.C., 1949, Geology and economics of New Mexico iron ore deposits: University of New Mexico, Publications in Geology, no. 2, 246 p.
- Kelley, V. C., 1968, Geology of the alkaline Precambrian rocks at Pajarito Mountain, Otero County, New Mexico: Geological Society of America Bulletin, 79, p. 1565-1572.

- Kelley, V.C., and Northrop, S.A., 1975, Geology of Sandia Mountains and vicinity, New Mexico: New Mexico Bureau of Mines and Mineral Resources Memoir 29, 136 p.
- Kelley, V.C., and Silver, C., 1952, Geology of the Caballo Mountains: University of New Mexico, Publications in Geology, no. 4,286 p.
- Kent, J.R., 1983, Temperature and age of precious metal vein mineralization and geochemistry of host rock alteration at the Eberle Mine, Mogollon mining district, southwestern New Mexico [M.S. thesis]: Houghton, Michigan Tech University, 146 p.
- Kilbourne, J.E., Stoeser, D.B., Zimbelman, D.R., Hanna, W.F., and Gese, D.D., 1988, Mineral resources of the West Potrillo Mountains-Mount Riley and the Aden Lava Flow Wilderness Study Areas, Doña Ana and Luna Counties, New Mexico: U.S. Geological Survey Bulletin 1735, 16 p.
- Klemmick, G.F., 2006, Report on Gold Lake property, Grant County, New Mexico: unpublished report, General Minerals Corp., 60 p.
- Klich, I., 1983, Precambrian geology of the Elk Mountain-Spring Mountain area, San Miguel County, New Mexico [M.S. thesis]: New Mexico Institute of Mining and Technology, Socorro, 170 p.
- Kness, R.F., 1982, Mineral resources investigation of the Sandia Mountain Wilderness, Bernalillo and Sandoval Counties, New Mexico: U.S. Bureau of Mines, MLA 119-82, 44 p.
- Knostman, R.W., 1971, (August), Summary geologic report on San Pedro Project, Santa Fe County, New Mexico: Unpublished report in the Anaconda Geological Document Collection. #43522.01, 63 p.
- Kogel, J.E., Trivedi, N.C., Barker, J.M., and Krukowski, S.T., 2006, eds., Industrial Minerals and Rocks, 7th edition: Littleton, Colorado, Society for Mining, Minerals, and Exploration, 1548 p.
- Kolessar, J., 1970, Geology and copper deposits of the Tyrone district, in Woodward, L.A., ed., Tvrone-Big Hatchet Mountains-Florida Mountains region: New Mexico Geological Society, 21st Annual Field Conference, Guidebook, p. 127–132.
- Kolessar, J., 1982, The Tyrone copper deposits, Grant county, New Mexico, in Titley, S.R., ed., Advances in geology of the porphyry copper deposits: University of Arizona Press, p. 327-333.
- Koning, D.J., Jochems, A.P., Kelley, S.A., McLemore, V.T., and Cikoski, C.T., 2014, Geologic map of the Monticello 7.5-Minute Ouadrangle, Sierra and Socorro Counties, New Mexico: New Mexico Bureau of Geology and Mineral Resources Open-File geologic map OF-GM 245, 1:24,000, http://geoinfo. nmt.edu/publications/maps/geologic/ ofgm/details.cfml?Volume=245.
- Korzeb, S.L., and Kness, R.F., 1992, Mineral resource investigation of the Roswell Resource Area, Chaves, Curry, De Baca, Guadalupe, Lincoln, Quay, and Roosevelt Counties, New Mexico: U. S. Bureau of Mines Open-File Report MLA 12-92, 220 p.

- resources in areas of critical environmental concern in the Caballo Resource Area. Otero County, New Mexico: U.S. Bureau of Mines Open-File Report MLA 20-94, 72 p.
- Korzeb, S.L., Kness, R.F., Gerovan, R.I., and Ward, D.A., 1995, Mineral resource assessment of the Caballo Resource Area, Sierra and Otero Counties, New Mexico: U.S. Bureau of Mines Open-File Report

MLA 5–95, 177 p. Koschmann, A.H., and Bergendahl, M.H., 1968, Principal gold-producing districts of the United States: U. S. Geological Survey Professional Paper 610, p. 200–210.

- Kottlowski, F.E., and Steensma, R.S., 1979, Barite-fluorite-lead mines of Hansonburg mining district in central New Mexico: New Mexico Geology, v. 1, no. 2, p. 17-20, 32.
- Kramer, W.V., 1970, Geology of the Bishop Cap Hills, Doña Ana County, New Mexico [M.S. thesis]: University of Texas at El Paso, 77 p.
- Krieger, P., 1932a, Geology of the lead-zinc deposits at Pecos, New Mexico-Part I: Economic Geology, v. 27, p. 344–404.
- Krieger, P., 1932b, Geology of the lead/zinc deposits at Pecos, New Mexico-Part II:
- Economic Geology, v. 27, p. 450–470. Kuellmer, F.J., 1955, Geology of a disseminated copper deposit near Hillsboro, Sierra County, New Mexico: New Mexico Bureau of Mines and Mineral Resources Circular 34, 46 p.
- Lacy, J.C., 1995, The historic origins of the U.S. Mining Laws and proposals for change: Natural Resources and Environment, ABA section of Natural Resources, Energy and Environmental Law, vol. 10, no. 10, 26 p.
- Lamarre, A.L., 1974, Fluorite in jasperoid of the Salado Mountains, Sierra County, New Mexico: Significance to metallogeny of the western United States [M.S. thesis]: University of Western Ontario, London, Canada, 134 p.
- LaPoint, D.I., 1976, A comparison of selected sandstone copper deposits in New Mexico: Oklahoma Geological Survey Circular 77, p. 80–96.
- LaPoint, D.J., 1979, Geology, geochemistry, and petrology of sandstone copper deposits in New Mexico [Ph.D. dissertation]: University of Colorado, Boulder, 333 p.
- Lasky, S.G., 1932, The ore deposits of Socorro County, New Mexico: New Mexico Bureau of Mines and Mineral Resources Bulletin 8, 139 p.
- Lasky, S.G., 1936, Geology and ore deposits of the Bayard area, Central mining district, New Mexico: U.S. Geological Survey Bulletin 870, 144 p.
- Lasky, S.G., 1938, Geology and ore deposits of the Lordsburg mining district, Hidalgo County, New Mexico: U S. Geological Survey Bulletin 885, 62 p.
- Lasky, S.G., 1947, Geology and ore deposits of the Little Hatchet Mountains, Hidalgo and Grant Counties, New Mexico: U.S. Geological Survey Professional Paper 208, 101 p.

- Korzeb, S.L., and Kness, R.F., 1994, Mineral Lasky, S.G., and Wootton, T.P., 1933, The metal resources of New Mexico and their economic features: New Mexico Bureau of Mines and Mineral Resources Bulletin 12, 178 p.
 - Lee, W.T., 1916, The Aztec gold mine, Baldy, New Mexico: U.S. Geological Survey Bulletin 620, p. 325–330.
 - Leibold, A.M., Saltus, R.W., Grauch, V.J.S., Lindsey, D.A., and Almquist, C.L., 1987, Mineral resources of the Sabinoso Wilderness Study Area, San Miguel County, New Mexico: U.S. Geological Survey Bulletin 1733, p. A1–A16.
 - Leonard, M.L., 1982, The geology of the Tres Hermanas Mountains, Luna County, New Mexico [M.S. thesis]: University of Texas at El Paso, 105 p.
 - Leveille, R.A. and Stegen, R., 2012, The Southwestern North American porphyry copper province; in Hedenquist, J.W., Harris, M., and Camus, F., eds., Geology and genesis of major copper deposits and districts of the world: A tribute to Richard H. Sillitoe: Society of Economic Geologists, Inc. Special Publication No. 16, p. 361–401.
 - Light, T.D., 1982, Mineral resources investigation of the Chama River Canvon Wilderness and contiguous Rare II further planning area, Rio Arriba County, New Mexico: U.S. Bureau of Mines, MLA 108-82, 13 p.
 - Light, T.D., 1983, Mine and prospect map of the Chama River Canyon Wilderness and contiguous Roadless area, Rio Arriba County, New Mexico: U.S. Geological Survey, Miscellaneous Field Studies Map MF-1523A, scale 1:48,000.
 - Light, T.D., and Domenico, J.A., 1983, Geochemical data for the Guadalupe Escarpment Wilderness Study Area, Eddy County, New Mexico: U.S. Geological Survey, U.S. Geological Survey Open-File Report OF-83-7, 18 p.
 - Light, T.D., Domenico, J.A., and Smith, S.M., 1985, geochemical map of the Guadalupe Escarpment Wilderness Study Area, Eddy County, New Mexico: U.S. Geological Survey, Miscellaneous Field Studies Map MF-1560B, scale 1:24,000.
 - Lindgren, W., 1922, A suggestion for the terminology of certain mineral deposits: Economic Geology, v. 17, p. 202–294.
 - Lindgren, W., 1933, Mineral deposits, 4th edition: New York, McGraw-Hill, 930 p.
 - Lindgren, W., Graton, L.C., and Gordon, C.H., 1910, The ore deposits of New Mexico: U.S. Geological Survey, Professional Paper 68, 361 p.
 - Lindquist, W.R., 1980, The exploration of the Ortiz gold deposit, New Mexico-geology and mineralization: Colorado Mining Association, Mining Yearbook, p. 106-112.
 - Lipman, P.W., and Reed, J.C., Jr., 1989, Geologic map of the Latir volcanic field and adjacent areas, northern New Mexico: U.S. Geological Survey, Miscellaneous Investigations Map I-1907. scale 1:48,000.

- Livingston, Jr., B.A., 1979, Geology and development of Marquez, New Mexico, uranium deposit, in C.A. Rautman, compiler, Geology and mineral technology of the Grants uranium region 1979: New Mexico Bureau of Mining and Mineral Resources, Memoir 38, p. 252–261.
- Livingston, B.A., 1980, Geology and development of Marquez, New Mexico, uranium deposit, in Rautman, C.A., ed., Geology and mineral technology of the Grants uranium region 1979, New Mexico Bureau Mines Mineral Resources Memoir 38, p. 252–261.
- Long, K.R., DeYoung, J.H., Jr., and Ludington, S.D., 1998, Database of significant deposits of gold, silver, copper, lead, and zinc in the United States; Part B: Digital database: U.S. Geological Survey Open-File Report 98-206B.
- Loring, A.K., and Loring, R.B., 1980, K/Ar ages of middle Tertiary igneous rocks from southern New Mexico: Isochron/ West, no. 28, p. 17–19.
- Loughlin, G.F., and Koschmann, A.H., 1942, Geology and ore deposits of the Magdalena mining district, New Mexico: U.S. Geological Survey, Professional Paper 200, 168 p.
- Lovering, T.G., and Heyl, A.V., 1989, Mineral belts in western Sierra County, New Mexico, suggested by mining districts, geology, and geochemical anomalies: U.S. Geological Survey Bulletin 1876, 49 p.
- Lucas, S.G., 1987, Black Mesa mining district, in Lucas, S.G., and Hunt, A.P., eds., Northeastern New Mexico: New Mexico Geological Society, 38th Annual Field Conference, Guidebook, p. 14–15.
- Lucas, S.G. and Anderson, Orin J., 1994. Gallery of geology-Zuni Salt Lake maar: New Mexico Geology, v. 16, no. 1, p. 17.
- Ludington, S., 1981, Quartz-pyrite-molybdenite stockwork near South Fork Peak, Taos County, New Mexico: U.S. Geological Survey Open-File Report 81-1080, 8 p.
- Ludington, S., Briggs, J.P., and Robertson, J.M., 1983, Mineral resource potential of the Columbine-Hondo Wilderness Study Area, Taos County, New Mexico: U.S. Geological Survey Miscellaneous Field Studies Map MF-1510A, 11 p.
- Ludington, S., Hanna, W.R., Turner, R. L., and Jeske, R.E., 1988, Mineral resources of the Organ Mountains Wilderness Study Area, Doña Ana County, New Mexico: U.S. Geological Survey Bulletin 1735-D, p. D1-D17.
- Lueth, V.W., 1984, Comparison of copper skarn deposits in the Silver City mining region, southwestern New Mexico [M.S. thesis]: University of Texas at El Paso, 179 p.
- Lueth, V.W., 1996, Garnet resource potential in southern New Mexico; in Proceedings of the 31st forum on the geology of industrial minerals: New Mexico Bureau of Mines and Mineral Resources Bulletin 154, pp. 137–146.
- Lueth, V.W., 1998, Tellurium mineralization in the northern Organ district, Doña Ana County, New Mexico, in Mack, G.H., Austin, G.S., and Barker, J.M. eds., Las Cruces Country II: New Mexico Geological Society, 49th Annual Field Conference, Guidebook, p. 265–270.

- Lueth, V.W., Beyer, J.T., and Gibbs, R.B., 1996, Geology and mineralogy of tellurium mineralization in the Lone Pine Mine area, Wilcox District, Catron County, New Mexico: New Mexico Geology, 18, no. 1, p. 20–21.
- Lueth, V.W. and Goodell, P.C., 1996, A "remarkable deposit of jarosite": the product of rift basin dewatering [abs.]: Geological Society of America, Abstracts with Programs, v. 28, no. 7, p. A-210.
- Lueth, V.W., Goodell, P.C., Heizler, M.T., and Peters, L., 1998, Geochemistry, geochronology, and tectonic implications of jarosite mineralization in the northern Franklin Mountains, Doña Ana County, New Mexico, in Mack, G.H., Austin, G.S., and Barker, J.M. eds., Las Cruces Country II: New Mexico Geological Society, 49th Annual Field Conference, Guidebook, p. 309-315.
- Lueth, V.W. and Heizler, M.T., 1997, 40Ar/39Ar age and origin of jarosite mineralization at the Hansonburg district, New Mexico [abs.]: New Mexico Geology, v. 19, no. 2, p. 51.
- Lueth, V.W. and McLemore, V.T., 1998, A reinterpretation of ore zoning in the Organ district, Doña Ana County, New Mexico, in Mack, G.H., Austin, G.S., and Barker, J.M. eds., Las Cruces Country II: New Mexico Geological Society, 49th Annual Field Conference, Guidebook, p. 279-286, http://nmgs.nmt.edu/publications/guidebooks/downloads/49/49_ p0279_p0285.pdf
- Lufkin, I.L., 1972, Tin mineralization within rhyolite flow domes, Black Range, New Mexico [Ph.D. dissertation]: Sanford University, Stanford, California, 149 p.
- Lufkin, I.L., 1976, Oxide minerals in miarolitic rhyolite, Black Range, New Mexico: American Mineralogist, v. 61, p. 425–430. Lundell, H., 2012, Copper mining in Santa
- Rita, New Mexico 1801–1838: Sunstone Press, Santa Fe, New Mexico, 159 p. Lustig, L.K., 1957, The mineralogy and
- paragenesis of the Lone Star deposit, Santa Fe County, New Mexico [M.S. thesis]: University of New Mexico, Albuquerque, 55 p.
- Macer, R.J., 1978, Fluid inclusion studies of fluorite around the Organ cauldron, Doña Ana County, New Mexico [M.S. thesis]: University of Texas at El Paso, 107 p.
- Manrique, J. and Campbell, A., 1987, A fluid inclusion study of the Waldo-Graphic mine, Magdalena district, New Mexico: New Mexico Geology, v. 9, p. 1–6, 10.
- Mardirosian, C.A., 1971, Mining districts and mineral deposits of New Mexico (exclusive of oil and gas): Charles A. Mardirosian, Salt Lake City, scale 1:1,000,000.
- Mardirosian, C.A., 1979, Principal mining districts of New Mexico: New Mexico Geology, v. 1, no. 3, pp. 37–38, 48.
- Maxwell, C.H., and Heyl, A.U., 1976, Preliminary geologic map of the Winston quadrangle, Sierra County, New Mexico: U.S. Geological Survey Open-File Report 76-858, scale 1:24,000.

- Maxwell, C.H., and Heyl, A.U., 1980, Mineralization and structure of mineral deposits in the Hermosa, Chloride, and Phillipsburg areas, New Mexico: Global Tectonics and Metallogeny, v. 1, no. 2, p. 129-133.
- Maxwell, C.H., and Light, T.D., 1984, Manzano Wilderness, New Mexico, in Wilderness mineral potential: U.S. Geological Survey Professional Paper 1300, v. 2, p. 821–822.
- Maxwell, C.H., and Oatman, M.R., 1990, Geologic map of the Cuchillo quadrangle, Sierra County, New Mexico: U.S. Geological Survey, Geologic Quadrangle Map GO-1686, scale 1:24,000.
- Maxwell, C.H., and Wobus, R.A., 1982, Geochemical and geophysical maps of the Manzano Wilderness, Valencia and Torrance Counties, New Mexico: U.S. Geological Survey, Miscellaneous Field Studies Map MF-1464B, scale 1:50,000.
- Maxwell, C.H., Wobus, R.A., and Light, T.D., 1983, Mineral resource potential of the Manzano Wilderness, Valencia and Torrance Counties, New Mexico: U.S. Geological Survey, Miscellaneous Field Studies Map MF-1464-C, scale 1:50,000, 5 p.
- Mayerson, D.L., 1979, Geology of the Corkscrew Canvon-Abbe Springs area. Socorro County, New Mexico: unpublished M.S. thesis, New Mexico Institute of Mining and Technology, Socorro, 133 p., also New Mexico Bureau of Mines and Mineral Resources Open-File Report 112. Maynard, S.R., 1989, Geology and ore
- deposits of the Ortiz mine grant, in Lorenz, J.C., and Lucas, S.G., eds., Energy Frontiers in the Rockies: Albuquerque Geological Society, Albuquerque, New Mexico, p. 8–9.
- Maynard, S.R., 1995, Gold mineralization associated with Mid-Tertiary magmatism and tectonism, Ortiz Mountains, Santa Fe County, New Mexico, in Bauer, P.W., Kues, B.S., Dunbar, N.W., Karlstrom, K.E., and Harrison, B., Geology of the Santa Fe region, New Mexico: New Mexico Geological Society, Socorro, 46th Annual Field Conference, Guidebook, p. 161-166.
- Maynard, S.R., 2014, Geology and mineral resources of the Ortiz Mine Grant, Santa Fe County, New Mexico: New Mexico Bureau of Geology and Mineral Resources Open-File Report 560, 158 p.
- Maynard, S.R., Martin, K.W., Nelson, C.J. and Schutz, J.L., 1989, Geology and gold mineralization of the Ortiz Mountains, Santa Fe County, New Mexico: Society of Mining Engineers, Preprint No. 89-43, 9 p.
- Maynard, S.R., Nelson, C.J., Martin, K.W., and Schutz, J.L., 1990, Geology and gold mineralization of the Ortiz Mountains, Santa Fe County, New Mexico: Mining Engineering, August, p. 1007–1011.
- McAnulty, W.N., 1978, Fluorspar in New Mexico: New Mexico Bureau of Mines and Mineral Resources Memoir 34, 64 p. McDowell, F.W., 1971, K-Ar ages of igneous rocks from the western United States: Isochron/West, no. 2, p. 1–16.

- McDonnell, J.R., Jr., 1992, Mineral investigation of the Valle Vidal unit, Carson National Forest, Colfax and Taos Counties, New Mexico: U.S. Bureau of Mines, Report MLA 14-92, 96 p.
- McKnight, J.F., and Fellows, M.L., 1978, Silicate mineral assemblages and their relationship to sulfide mineralization, Piños Altos mineral deposit, in Proceedings of the porphyry copper symposium, Tucson, Arizona, March 18-20, 1976: Arizona Geological Society, Digest, v. 11, p. 1-8.
- McLemore, V.T., 1982a, Geology and geochemistry of Ordovician carbonatite dikes in the Lemitar Mountains, Socorro County, New Mexico: New Mexico Bureau of Mines and Mineral Resources Open-File Report 158, 104 p.
- McLemore, V.T., 1982b, Uranium in the Albuquerque area, New Mexico, in Wells, S.G., Grambling, J.A., and Callender, J.F., eds., Albuquerque Country II: New Mexico Geological Society, 33rd Annual Field Conference, Guidebook, p. 305–311.
- McLemore, V. T., 1983, Uranium and thorium occurrences in New Mexico: distribution, geology, production, and resources; with selected bibliography: New Mexico Bureau of Mines and Mineral Resources Open-File Report OF-182,950 p., also U.S. Department of Energy Report GJBX-11(83).
- McLemore, V.T., 1983a, Uranium and thorium occurrences in New Mexico: distribution, geology, production, and resources: with selected bibliography: New Mexico Bureau of Mines and Mineral Resources Open-File Report OF-182,950 p., also U.S. Department of Energy Report GJBX-11(83).
- McLemore, V.T., 1983b, Carbonatites in the Lemitar and Chupadera Mountains, Socorro County, New Mexico, in Chapin, C.E., and Callender, J.F., eds., Socorro Region II: New Mexico Geological Society, 34th Annual Field Conference, Guidebook, p. 235–240.
- McLemore, V.T., 1984, Preliminary report on the geology and mineral resource potential of Torrance County, New Mexico: New Mexico Bureau of Mines and Mineral Resources Open-File Report 192, 202 p.
- McLemore, V.T., 1986, Geology, geochemistry, and mineralization of syenites in the Red Hills, southern Caballo Mountains, Sierra County, New Mexico: preliminary observations, in Clemons, R.E., King, W.E., Mack, G.H., and Zidek, J., eds., Truth or Consequences Region: New Mexico Geological Society, 37th Annual Field Conference, Guidebook, p. 151–160.
- McLemore, V.T., 1988, Copper, gold, silver, lead, and zinc production in Doña Ana. southern Grant, Hidalgo, and Luna Counties, New Mexico, in Mack, G.H., Lawton, T.F., and Lucas, S.G., eds., Cretaceous and Laramide tectonic evolution of southwestern New Mexico: New Mexico Geological Society, 39th Annual Field Conference, Guidebook, p. 199–201.

- metal deposits in the Zuni Mountains, Cibola County, New Mexico, in Anderson, O.J., Lucas, S.G., Love, D.W., and Cather, S.M., eds., Southeastern Colorado Plateau: New Mexico Geological Society, 40th Annual Field Conference, Guidebook, p. 317–320.
- McLemore, V.T., 1990, Background and perspectives on the Pajarito Mountains vttrium-zirconium deposit, Mescalero Apache Indian Reservation, Otero County, New Mexico: New Mexico Geology, v. 12, p. 22.
- McLemore, V.T., 1991a, Pajarito Mountain vttrium-zirconium deposit, Mescalero Indian Reservation, Otero County, New Mexico, in Barker, J.M., Kues, B.S, Austin, G.S., and Lucas, S.G., eds., Geology of the Sierra Blanca, Sacramento, and Capitan Ranges, New Mexico: New Mexico Geological Society, 42nd Annual Field Conference, Guidebook, p. 30–32.
- McLemore, V.T., 1991b, Base- and preciousmetal deposits in Lincoln and Otero Counties, New Mexico; in Barker, J.M., Kues, B.S. Austin, G.S., and Lucas, S.G., eds., Geology of the Sierra Blanca, Sacramento, and Capitan Ranges, New Mexico: New Mexico Geological Society, 42nd Annual Field Conference, Guidebook, p. 305–309.
- McLemore, V.T., 1992, Precious and base metal districts in Rio Arriba and Sandoval Counties, New Mexico, in Lucas, S.G. Kues, B.S., Williamson, T.E., and Hunt, A.P., eds., San Juan Basin IV: New Mexico Geological Society, 43rd Annual Field Conference, Guidebook, p. 385–390.
- McLemore, V.T., 1993, Geology and geochemistry of the mineralization and alteration in the Steeple Rock district, Grant County, New Mexico and Greenlee County, Arizona [Ph.D. dissertation]: University of Texas at El Paso, 525 p., New Mexico Bureau of Mines and Mineral Resources Open-File Report 397. McLemore, V.T., 1994a, Placer gold deposits
- in New Mexico: New Mexico Geology, v. 16, p. 21–25.
- McLemore, V.T., 1994b, Summary of the mineral resources in the San Andres and Organ Mountains, south-central New Mexico, in Garber, R.A., and Keller, D.R., eds., Field guide to the Paleozoic sections of the San Andres Mountains: PBS-SEPM Publications No. 94-35, p. 143-153.
- McLemore, V.T., 1994c, Volcanic-epithermal deposits in the Mogollon-Datil volcanic field, New Mexico; in Chamberlin, R.M., Kues, B.J., Cather, S.M., Barker, J.M., and McIntosh, W.C., eds., Mogollon Slope: New Mexico Geological Society, 45th Annual Field Conference, Guidebook, p. 299-309.
- McLemore, V.T., 1995a, Pecos mine and Alamitos Canyon mill, in Bauer, P.W., Kues, B.S., Dunbar, N.W., Karlstrom, K.E., and Harrison, B., eds., Geology of the Santa Fe region, New Mexico: New Mexico Geological Society, 46th Annual Field Conference, Guidebook, p. 40–41.

- McLemore, V.T., 1989, Base and precious McLemore, V. T., 1995b, Mineral resources of the southern Sangre de Cristo Mountains, Santa Fe and San Miguel Counties, New Mexico, in Bauer, P.W., Kues, B.S., Dunbar, N.W., Karlstrom, K.E., and Harrison, B., eds., Geology of the Santa Fe region, New Mexico: New Mexico Geological Society, 46th Annual Field Conference, Guidebook, p. 155-160.
 - McLemore, V.T., 1996a, Volcanic-epithermal precious-metal deposits in New Mexico; in Cyner, A.R. and Fahey, P.L., eds., Geology and ore deposits of the American Cordillera: Geological Society of Nevada Symposium Proceedings, Reno/Sparks, Nevada, April 1995, p. 951–969.
 - McLemore, V.T., 1996b, Great Plains Margin (alkalic-related) gold deposits in New Mexico, in Cyner, A.R. and Fahey, P.L., eds., Geology and ore deposits of the American Cordillera: Geological Society of Nevada Symposium Proceedings, Reno/Sparks, Nevada, April 1995, p. 935-950.
 - McLemore, V.T., 1996c, Copper in New Mexico: New Mexico Geology, v.18, no. 2, p. 25-36.
 - McLemore, V.T., 1998, Geology and mineral resources of mining district in Doña Ana County, New Mexico; in Mack, G.H., Austin, G.S., and Barker, J.M.; eds., Las Cruces Country II: New Mexico Geological Society, 49th Annual Field Conference, Guidebook, p. 299-307.
 - McLemore, V.T., 2001, Silver and gold resources in New Mexico: New Mexico Bureau of Mines and Mineral Resources, Resource Map 21, 60 p.
 - McLemore, V.T., 2002, Geology and geochemistry of the Mid-Tertiray alkaline to calc-alkaline intrusions in the northern Hueco Mountains and adjacent areas. McGregor Range, southern Otero County, New Mexico, in Lueth, V.W., Giles, K.A., Lucas, S.G., Kues, B.S., Myers, R., and Ulmer-Scholle, D.S., Geology of White Sands: New Mexico Geological Society, 52nd Annual Field Conference, Guidebook, p. 129–137.
 - McLemore, V. T., 2006, Mineral deposits in Eddy County, in Land, L., Lueth, V.W., Raatz, W., Boston, P., and Love, D.L., eds., Caves and Karst of Southeastern New Mexico: New Mexico Geological Society, 57th Annual Field Conference, Guidebook, p. 337–344.
 - McLemore, V.T., 2008a, Geochemistry and statistical analyses of epithermal veins at the Carlisle and Center mines, Steeple Rock District, New Mexico, USA, in Spencer, J.E., and Titley, S.R., eds., Circum-Pacific Tectonics, Geologic Evolution, and Ore Deposits: Tucson, Arizona, Geological Society, Digest 22, p. 485-496.
 - McLemore, V.T., 2008b, Chino mine, Santa Rita district, Grant County, New Mexico; in Mack, G., Witcher, J., and Lueth, V.W., eds., Geology of the Gila Wilderness-Silver City area: New Mexico Geological Society, 59th Annual Field Conference, Guidebook, p. 40–43.

- McLemore, V.T., 2008c, Tyrone mine, Burro Mountains district, Grant County, New Mexico; in Mack, G., Witcher, J., and Lueth, V.W., eds., Geology of the Gila Wilderness-Silver City area: New Mexico Geological Society, 59th Annual Field Conference, Guidebook, p. 54-56.
- McLemore, V.T., 2008d, Potential for Laramide porphyry copper deposits in southwestern New Mexico, in Mack, G., Witcher, J., and Lueth, V.W., eds., Geology of the Gila Wilderness-Silver City area: New Mexico Geological Society, 59th Annual Field Conference, Guidebook, p. 141-149, http:// nmgs.nmt.edu/publications/guidebooks/ downloads/59/59_p0141_p0149.pdf, (accessed January 8, 2016).
- McLemore, V.T., 2009, Geologic Setting and Mining History of the Questa mine, Taos County, New Mexico: New Mexico Bureau of Geology and Mineral Resources Open-File Report 515, 29 p., http://geoinfo.nmt.edu/ publications/openfile/details. cfml?Volume=515
- McLemore, V.T., 2010, Geology, Mineral Resources, and Geoarchaeology of the Montoya Butte Quadrangle, including the Ojo Caliente No. 2 Mining District, Socorro County, New Mexico: New Mexico Bureau of Geology and Mineral Resources, Open file Report OF-535, 200 p., http://geoinfo.nmt.edu/publications/ openfile/details.cfml?Volume=535
- McLemore, V.T., 2010a, Distribution, origin, and mineral resource potential of Late Cretaceous Heavy Mineral, Beach-Placer Sandstone Deposits, San Juan Basin, New Mexico, in Fassett, J. E., Zeigler, K.E., and Lueth, V.W., eds., Geology of the Four Corners Country: New Mexico Geological Society, 61st Annual Field Conference, Guidebook, p. 197–212.
- McLemore, V.T., 2010b, Geology and mineral deposits of the Gallinas Mountains, Lincoln and Torrance Counties, New Mexico; preliminary report: New Mexico Bureau of Geology and Mineral Resource Open-File Report OF-532, 92 p., http://geoinfo.nmt. edu/publications/openfile/downloads/ OFR500-599/526-550/532/ofr 532.pdf
- McLemore, V.T., 2010c, Beryllium resources in New Mexico and adjacent areas: New Mexico Bureau of Geology and Mineral Resources Open-File Report OF-533, 105 p.
- McLemore, V.T., 2010d, Geology, Mineral Resources, and Geoarchaeology of the Montova Butte Ouadrangle, including the Ojo Caliente No. 2 Mining District, Socorro County, New Mexico: New Mexico Bureau of Geology and Mineral Resources, Open file Report OF-535, 200 p., http://geoinfo.nmt.edu/publications/ openfile/details.cfml?Volume=535
- McLemore, V.T., 2011, Geology and mineral resources in the Hopewell and Bromide No. 2 districts, northern Tusas Mountains, Rio Arriba County, New Mexico, in Koning, D.J., Karlstrom, K.E., Kelley, S.A., Lueth, V.W. and Aby, S.B., eds., Geology of the Tusas Mountains and Ojo Caliente: New Mexico Geological Society. 62nd Annual Field Conference, Guidebook, p. 379-388.

- McLemore, V.T., 2012a, Geology and mineral resources in the Oio Caliente No. 2 mining district, Socorro, County, New Mexico in Lucas, S.G., McLemore, V.T., Lueth, V.W., Spielmann, J.A., and Krainer, K., eds., Geology of the Warm Springs Region: New Mexico Geological Society, 63rd Annual Field Conference, Guidebook, p. 547–558.
- McLemore, V.T., 2012b, Mining districts in the San Mateo Mountains, Socorro and Sierra Counties, New Mexico, in Lucas, S.G., McLemore, V.T., Lueth, V.W., Spielmann, J.A., and Krainer, K., eds., Geology of the Warm Springs Region: New Mexico Geological Society, 63rd Annual Field Conference, Guidebook, p. 85–87.
- McLemore, V.T., 2012c, Geology of the southern San Mateo Mountains, Socorro and Sierra Counties, New Mexico, in Lucas, S.G., McLemore, V.T., Lueth, V.W., Spielmann, J.A., and Krainer, K., eds., Geology of the Warm Springs Region: New Mexico Geological Society, 63rd Annual Field Conference, Guidebook, p. 261-272.
- McLemore, V.T., 2012d, Geology and mineral resources in the Macho mining district, Sierra County, New Mexico, in Lucas, S.G., McLemore, V.T., Lueth, V.W., Spielmann, J.A., and Krainer, K., eds., Geology of the Warm Springs Region: New Mexico Geological Society, 63rd Annual Field Conference, Guidebook, p. 541–546.
- McLemore, V.T., 2013a, Tellurium Deposits in New Mexico: SME Annual Meeting Preprint 13–104, 8 p., http://geoinfo.nmt. edu/staff/mclemore/projects/mineralresources/documents/13-104.pdf
- McLemore, V.T., 2013b, Geology and mineral resources in the Zuni Mountains mining district, Cibola County, New Mexico: Revisited: New Mexico Geological Society, 64th Annual Field Conference, Guidebook, p. 131–142.
- McLemore, V.T., 2014, Geology of the Three Rivers mining district, in Rawling, G.C., McLemore, V.T., Timmons, S., Dunbar, N.W., eds., Geology of the Sacramento Mountains Region: New Mexico Geological Society, 65th Annual Field Conference, Guidebook, p. 45–47.
- McLemore, V.T., 2015a, Great Plains Margin (alkaline-related) gold deposits in New Mexico: twenty years later: Geological Society of Nevada, New concepts and discoveries, 2015 Symposium volume, p. 1305-1327.
- McLemore, V.T., 2015b, Geology and Mineral Resources of the Laughlin Peak Mining District, Colfax County, New Mexico; in Lindline, J., Petronis, M., and Zebrowski, J., eds., Geology of the Las Vegas Area: New Mexico Geological Society, 66th Annual Field Conference, Guidebook, p. 277–288,
- McLemore, V.T., 2015c, Rare Earth Elements (REE) Deposits in New Mexico: Update: New Mexico Geology, v. 37, p. 59–69,
- McLemore, V.T., 2016, Tellurium resources in New Mexico: New Mexico Geology, v. 38, no.1, 16 p. http://geoinfo.nmt.edu/ publications/periodicals/nmg/38/n1/ nmg_v38_n1_p1.pdf

- McLemore, V.T. and Austin, G.S., 2017, Industrial minerals and rocks, in McLemore, V.T., Timmons, S., and Wilks, M., eds., Energy and Mineral Resources of New Mexico: New Mexico Bureau of Geology and Mineral Resources, Memoir 50e and New Mexico Geological Society Special Publication 13e (in press).
- McLemore, V.T., and Barker, I.M., 1985, Barite in north-central New Mexico: New Mexico Geology, v. 7, no. 2, p. 21–25.
- McLemore, V. T., Broadhead, R. F., Barker, J. M., Austin, G. A., Klein, K., Brown K. B., Murray, D., Bowie, M. R., and Hingtgen, J. S., 1986a, A preliminary mineralresource potential of Valencia County, northwestern New Mexico: New Mexico Bureau of Mines and Mineral Resources Open-File Report OF-229, 197 p.
- McLemore, V. T., Broadhead, R. F., Barker, J.M., Austin, G. S., Klein, K., Brown, K. B., Murray, D., Bowie, M. R., and Hingtgen, J. S., 1986b, A preliminary mineral-resource potential of Cibola County, northwestern New Mexico: New Mexico Bureau of Mines and Mineral Resources Open-File Report OF-230, 403 p.
- McLemore, V.T., and Chenoweth, W.C., 1989, Uranium resources in New Mexico: New Mexico Bureau of Mines and Mineral Resources, Resource Map 18, 37 p.
- McLemore, V.T. and Chenoweth, W.C., 2017, Uranium resources, in McLemore, V.T., Timmons, S., and Wilks, M., eds., Energy and Mineral resources of New Mexico: New Mexico Bureau of Geology and Mineral Resources Memoir 50e and New Mexico Geological Society Special Publication 13e (in press).
- McLemore, V.T., Donahue, K., Breese, M., Jackson, M.L., Arbuckle, J., and, Jones, G., 2001, Mineral-resource assessment of Luna County, New Mexico: New Mexico Bureau of Mines and Mineral Resources Open-File Report 459, 153 p., CD-ROM.
- McLemore, V.T., Donahue, K., Krueger, C.B., Rowe, A., Ulbricht, L., Jackson, M.J., Breese, M. R., Jones, G., and Wilks, M., 2002, Database of the uranium mines, prospects, occurrences, and mills in New Mexico: New Mexico Bureau of Geology and Mineral Resources Open-File Report 461, CD-ROM.
- McLemore, V. T., Dunbar, N., Heizler, M. T. and Donahue, K., 2000, Geology and mineral deposits of the Victorio mining district, Luna County, New Mexico, in Lawton, T. F., McMillan, N. I., McLemore, V. T., Austin, G., and Barker, J. M. eds., Southwest Passage, A Trip through the Phanerozoic: New Mexico Geological Society, 51st Annual Field Conference, Guidebook, p. 267-278.
- McLemore, V.T., Dunbar, N., Heizler, L., and Heizler, M., 2014a, Geology and mineral deposits of the Orogrande mining district, Jarilla Mountains, Otero County, New Mexico, in Lucas, S.G., McLemore, V.T., Lueth, V.W., Spielmann, J.A., and Krainer, K., eds., Geology of the Warm Springs Region: New Mexico Geological Society, 65th Annual Field Conference. Guidebook, p. 247–260.

- McLemore, V.T. and Elston, W.E., 2000, Geology and mineral occurrences of the mineral districts of Hidalgo County, southern New Mexico, in Lawton, T.F., McMillan, N.J., and McLemore, V.T., eds., Southwest Passage: A trip through the Phanerozoic: New Mexico Geological Society, 51st Annual Field Conference, Guidebook, p. 253–262.
- McLemore, V.T., Eveleth, R.W., Brandvold, L.A., and Robertson, J.M., 1989, Platinum-group metals in New Mexico: New Mexico Geology, v. 11, p. 29–30, 33. McLemore, V.T., Giordano, T.H., Lueth, V.,
- and Witcher, J., 1998, Origin of baritefluorite-galena deposits in the southern Rio Grande Rift, New Mexico, in Mack, G.H., Austin, G.S., and Barker, J.M., eds., Las Cruces Country II: New Mexico Geological Society, 49th Annual Field Conference, Guidebook, p. 251–263.
- McLemore, V.T., Goff, F., And McIntosh, W., 2014b, Geology and mineral resources of the Nogal-Bonito mining district, Lincoln County, New Mexico, in Lucas, S.G., McLemore, V.T., Lueth, V.W., Spielmann, I.A., and Krainer, K., eds., Geology of the Warm Springs Region: New Mexico Geological Society, 65th Annual Field Conference, Guidebook, p. 235-246.
- McLemore, V.T. and Guilinger, J.R., 1993, Geology and mineral resources of the Cornudas Mountains, Otero County, New Mexico and Hudspeth County, Texas, in Love, D.W., Hawley, J.W., Kues, B.S., Adams, J.W., Austin, G.S., and Barker, J.M., eds., Carlsbad Region: New Mexico Geological Society, 44th Annual Field Conference, Guidebook, p. 145–153.
- McLemore, V. T. and Hoffman, G., 2005, Mineral deposits in Rio Arriba County, New Mexico, in Lucas, S.G., Zeigler, K.E., Lueth, V.W., and Owen, D.E., eds., Geology of the Chama Basin: New Mexico Geological Society, 56th Annual Field Confernce, Guidebook, p. 445-456.
- McLemore, V.T., Hoffman, G., Smith, M, Mansell, M., and Wilks, M., 2005a, Mining districts of New Mexico: New Mexico Bureau of Geology and Mineral Resources Open-File Report 494, CD-ROM.
- McLemore, V.T., Krueger, C.B., Johnson, P., Raugust, J.S., Jones, G.E., Hoffman, G.K., and Wilks, M., 2005b, New Mexico Mines Database: Mining Engineering, February, p. 42-49.
- McLemore, V. T. and Lueth, V. W., 1996, Lead-zinc deposits in carbonate rocks in New Mexico, in D. F. Sangster, ed., Carbonate-hosted lead-zinc deposits: Society of Economic Geologists, 76th Anniversary Volume, Special Publication 4, p. 264–279.
- McLemore, V.T. and Lueth, V., 2017, Metallic mineral deposits, in McLemore, V.T., Timmons, S., and Wilks, M., eds., Energy and Mineral resources of New Mexico: New Mexico Bureau of Geology and Mineral Resources, Memoir 50e and New Mexico Geological Society Special Publication 13e (in press).

- McLemore, V.T., Lueth, V.W., Guilinger, J.R., and Pease, T.C., 1996a, Geology, mineral resources, and marketing of the Wind Mountain nepheline-syenite porphyry, Cornudas Mountains, New Mexico and Texas, in Austin, G.S., Barker, I.M., Hoffman, G., Gilson, N., and Zidec, J., eds., Proceedings of the 31st Forum on the Geology of Industrial Minerals, Boderland Forum: New Mexico Bureau of Mines and Mineral Resources Bulletin 154, p. 127–136.
- AcLemore, V.T., Lueth, V.W., Pease, T.C., and Guilinger, J.R., 1996b, Petrology and mineral resources of the Wind Mountain laccolith, Cornudas Mountains, New Mexico and Texas: Canadian Mineralogist, v. 34, pt. 2, p. 335–347.
- McLemore, V.T., McIntosh, W.C., and Pease, T.C., 1995, 40Ar/39Ar age determinations of four plutons associated with mineral deposits in southwestern New Mexico: New Mexico Bureau of Mines and Mineral Resource Open-File Report, 36 p.
- McLemore, V.T., McMillan, N.J., Heizler, M., and McKee, C., 1999, Cambrian alkaline rocks at Lobo Hill, Torrance County, New Mexico: More evidence for a Cambrian-Ordovician aulagogen; in Pazzaglia, F.J. and Lucas, S.G., eds., Albuquerque Geology: New Mexico Geological Society, 50th Annual Field Conference, Guidebook, p. 247–253.
- McLemore, V.T., McOuillan, D., Longmire, P. and Vaniman, D., 2011, Uranium deposits in the Española Basin, Santa Fe County, New Mexico, in Koning, D.J., Karlstrom, K.E., Kelley, S.A., Lueth, V.W. and Aby, S.B., eds., Geology of the Tusas Mountains and Ojo Caliente: New Mexico Geological Society, 62 Annual Field Conference,
- Guidebook, p. 399-408. McLemore, V.T., and Menzie, D., 1983, Geology and uranium potential of Sabinoso district, San Miguel County, New Mexico: New Mexico Geology, v. 5, no. 2, p. 35-38, 40.
- McLemore, V.T. and Mullen, K.E., 2004. Mineral resources in Taos County, New Mexico, in Brister, B., Bauer, P.W., Read, A.S., and Lueth, V.W.; eds., Geology of the Taos Region: New Mexico Geological Society, 55th Annual Field Conference, Guidebook, p. 383-390.
- McLemore, V.T., and North, R.M., 1984, Occurrences of precious metals and uranium in the northern Rio Grande rift, New Mexico, in Baldridge, W.S., Dickerson, P.W., Riecker, R.E., and Zideck, J., eds., Rio Grande rift: northern New Mexico: New Mexico Geological Society, 35th Annual Field Conference, Guidebook, p. 205–212.
- McLemore, V.T., and North, R.M., 1985, Copper and uranium mineralization in east-central New Mexico, in Lucas, S.G. and Zideck, J., eds., Santa Rosa-Tucumcari region: New Mexico Geological Society, 36th Annual Field Conference, Guidebook, p. 289–299.

- McLemore, V.T., and North, R.M., 1987, Metallic mineral deposits in Colfax and Union Counties, northeastern New Mexico in Lucas, S.G. and Hunt, A.P., eds., Northeastern New Mexico: New Mexico Geological Society, 38th Annual Field Conference, Guidebook, p. 323-329.
- McLemore, V.T. and Nutt, C. J., 2002, Mineral deposits of the Lake Valley mining district: U.S. Geological Survey, Professional Paper 1644-C, p. 37-61, http://pubs.usgs.gov/pp/1644/report.pdf
- McLemore, V.T., Ouimette, M., and Eveleth, R. W., 1991, Preliminary observations on the mining history, geology and mineralization of the Jicarilla mining district, Lincoln County, New Mexico; in Barker, J.M., Kues, B.S., Austin, G.S., and Lucas, S.G., eds., Geology of the Sierra Blanca, Sacramento, and Capitan Ranges, New Mexico: New Mexico Geological Society, 42nd Annual Field Conference, Guidebook, p. 311-316.
- McLemore, V.T. and Phillips, R.S., 1991, Geology of mineralization and associated alteration in the Capitan Mountains, Lincoln County, New Mexico, in Barker, J.M., Kues, B.S., Austin, G.S., and Lucas, S.G., eds., Geology of the Sierra Blanca. Sacramento, and Capitan Ranges, New Mexico: New Mexico Geological Society, Socorro, 42nd Annual Field Conference, Guidebook, p. 291–298.
- McLemore, V.T., Rämö, O.T., Heizler, M.T. and Heinonen, A.P., 2012, Intermittent Proterozoic plutonic magmatism and Neoproterozoic cooling history in the Caballo Mountains, Sierra County, New Mexico; Preliminary Results, in Lucas, S.G., McLemore, V.T., Lueth, V.W., Spielmann, J.A., and Krainer, K., eds., Geology of the Warm Springs Region: New Mexico Geological Society 63rd Annual Field Conference, Guidebook, p. 235-248.
- McLemore, V.T. and Robison, A., 2016, Exploration of Beach Placer Heavy Mineral Deposits in the San Juan Basin in New Mexico: Society for Mining, Metallurgy, and Exploration, 2016 Annual meeting preprint, (in press).
- McLemore, V.T., Roybal, G.H., Broadhead, R.F., Chamberlin, R.M., North, R.M., Osburn, J.C., Arkell, B.W., Colpitts, R.M., Bowie, M.R., Anderson, K., Barkers, I.M., and Campbell, F.W., 1984, Preliminary report on the geology and mineralresource potential of the northern Rio Puerco Resource Area in Sandoval and Bernalillo Counties and adjacent part of McKinley, Cibola, and Santa Fe, Counties, New Mexico, New Mexico Bureau of Mines and Mineral Resources Open-File Report OF-211, 817 p.
- McLemore, V. T., Roybal, G. H., Birdsall, K., Broadhead, R. F., Chenoweth, W. L., North, R. M., Barker, J. M., Copeland, P., Bowie, M. R., Hingtgen, K. S., Brown, K. B., and Klein, K., 1986c, A preliminary mineral-resource potential of McKinley County, northwestern New Mexico: New Mexico Bureau of Mines and Mineral Resources Open-File Report OF-231, 691 p.

- Broadhead, R. F., Chenoweth, W. L., North, R. M., Barker, J. M., Copeland, P., Bowie, M. R., Hingtgen, J. S., Brown, K. B., and Klein, K., 1986d, A preliminary mineral-resource potential of San Juan County, New Mexico: New Mexico Bureau of Mines and Mineral Resources Open-File Report OF-232, 885 p.
- McLemore, V. T., Broadhead, R. F., Roybal, G. K., Chenoweth, W. L., Barker, J. M., Copeland, P., Bowie, M. W., Cook, K., Hingtgen, J. S., Klein, K., and Brown, K. B., 1986e, A preliminary mineral-resource potential of western Rio Arriba County, New Mexico: New Mexico Bureau of Mines and Mineral Resources Open-File Report OF-233, 157 p.
- McLemore, V.T., Sutphin, D.M., Hack, D.R., and Pease, T.C., 1996b, Mining history and mineral resources of the Mimbres Resource Area, Doña Ana, Luna, Hidalgo, and Grant Counties, New Mexico: New Mexico Bureau of Mines and Mineral Resources Open-File Report, OF- 424, 252 p.
- McLemore, V.T., Sutphin, D.M., Hack, D.R., and Pease, T.C., 1996c, Mining history and mineral resources of the Mimbres Resource Area, Doña Ana, Luna, Hidalgo, and Grant Counties, New Mexico: New Mexico Bureau of Mines and Mineral Resources Open-File Report 424, 252 p.
- McLemore, V.T., Timmons, S., and Wilks, M., eds., 2017, Energy and mineral resources of New Mexico: New Mexico Bureau of Geology and Mineral Resources Memoir 50 and New Mexico Geological Society Special Publication 13.
- McMahon, T.P., 1989, Structural and stratigraphic controls of deposition, and microstratigraphy of fluorite-barite deposits in the southern Rio Grande Rift, New Mexico [M. S. thesis]: Las Cruces, New Mexico State University, 77 p.
- McMillan, D.K., 1979, Crystallization and metasomatism of the Cuchillo Mountain laccolith, Sierra County, New Mexico [Ph.D. dissertation]: Stanford, Stanford University, 217 p.
- McOwen, L.K., 1993, The Brock Canyon volcanic complex, Grant County, New Mexico: volcanic evolution, alteration, and mineralization [M.S. thesis]: University of Arizona, Tucson, 167 p.
- Meinert, L.D., 1987, Skarn zonation and fluid evolution in the Groundhog mine, Central mining district, New Mexico: Economic Geology, v. 82, p. 523-545.
- Milbauer, J.A., 1983, The historical geography of the Silver City mining region of New Mexico: Ph.D. dissertation, University of California, Los Angeles, 413 p.
- Miller, W.R., O'Neill, J.M., and McLemore, V.T., 1997, Environmental geochemistry and mineral resource potential of the Three Rivers area and geology of the Three Rivers Petroglyph Site, Otero County, New Mexico: U.S. Geological Survey Open-File Report OF97-444, 36 p., http://pubs.usgs.gov/of/1997/0282/ report.pdf (accessed August 22, 2011).
- Moats, W.P., and Oueen, L.C., 1981, Minerals of the Socorro Peak district [abs.]: New Mexico Geology, v. 3, p. 16.

- McLemore, V. T., Roybal, G. H., Birdsall, K., Moench, R.H. and Lane, M.E., 1988, Mineral resource potential map of the Pecos Wilderness, Santa Fe, San Miguel, Mora, Rio Arriba, and Taos Counties, New Mexico: U.S. Geological Survey, Miscellaneous Field Studies Map MF-1921A, 15 p.
 - Moench, R.H., and Schlee, J.S., 1967, Geology and uranium deposits of the Laguna district, New Mexico: U.S. Geological Survey Professional Paper 519, 117 p.
 - Montgomery, A., 1953, Precambrian geology of the Picuris Range, north-central New Mexico: New Mexico Bureau of Mines and Mineral Resources Bulletin 30, 89 p.
 - Moore, J.C., 1979, Uranium deposits in the Galisteo Formation of the Hagan basin, Sandoval County, New Mexico: New Mexico Geological Society, 30th Annual Field Conference, Guidebook, p. 265-267.
 - Moore, S.C. and Lavery, N.G., 1980, Magnitude and variability of disequilibrium in San Antonio Valley uranium deposit, Valencia County, in C.A. Rautman, compiler, Geology and mineral technology of the Grants uranium region 1979: New Mexico Bureau of Mining and Mineral Resources Memoir 38, p. 276–283.
 - Morris, R.W., 1974, Geology and mineral deposits of the Northern Cook's Range, Grant County, New Mexico [M.S. thesis]: University of Texas at El Paso, 48 p.
 - Motts, W.S., 1962, Geologic map of the West Carlsbad quadrangle, Eddy County, New Mexico: U.S. Geological Survey, Geologic Quadrangle Map GQ-167, scale 1:62.500.
 - Muehlberger, W.R., 1968, Geology of Brazos Peak quadrangle, New Mexico: New Mexico Bureau of Mines and Mineral Resources Geologic Map 22, scale 1:48,000, 7 p.
 - Mullen, D.H., and Storms, W.R., 1948, Copper Flat zinc deposits, Central mining district, Grant County, New Mexico: U.S. Bureau of Mines, Report of Investigations 4228, 8 p.
 - Myers, D.A., and McKay, E.J., 1970, Geologic map of the Mount Washington quadrangle, Bernalillo and Valencia Counties, New Mexico: U.S. Geological Survey, Geologic Quadrangle Map GQ-886, scale 1:24.000.
 - Nelson, W.J., Lucas, S.G., Krainer, K., Elrick, S., and McLemore, V.T., 2012, Geology of the Fra Cristobal Mountains, New Mexico, in Lucas, S.G., McLemore, V.T., Lueth, V.W., Spielmann, J.A., and Krainer, K., eds., Geology of the Warm Springs Region: New Mexico Geological Society, 63rd Annual Field Conference, Guidebook, p. 195–210,
 - Neubert, I.T., 1983, Mineral investigation of the Apache Kid and Mt. Withington Wilderness Area, Socorro County, New Mexico: U.S. Bureau of Mines, MLA 72-83, 34 p.
 - Neubert, J.T., 1986, Mineral investigation of a part of the Sierra Ladrones Wilderness Study Area (NM-020-016), Socorro County, New Mexico: U.S. Bureau of Mines Open-File Report MLA 44-86, 69 p.

- Newcomer, R.W., Jr., 1984, Geology, hydrothermal alteration and mineralization of the northern part of the Sugarloaf Peak Quartz Monzonite, Doña Ana County, New Mexico [M.S. thesis]: New Mexico State University, Las Cruces, 108 p.
- Newcomer, R.W., Jr., and Giordano, T.H., 1986, Porphyry-type mineralization and alteration in the Organ mining district. south-central New Mexico: New Mexico Geology, v. 8, p. 83-86.
- New Mexico Energy, Minerals and Natural Resources Department, 1986-2015, Annual Resources Report: New Mexico Energy, Minerals and Natural Resources Department, Santa Fe, various paginated, http://www.emnrd.state.nm.us/ADMIN/ publications.html
- New Mexico Mining and Minerals Division, 2015, Annual report of the Mining Act Reclamation program to the New Mexico Mining Commission: New Mexico Energy, Minerals and Natural Resources Department, 26 p.
- New Mexico State Inspector of Mines, 1912-1982, Annual Reports: various paginated. Nicholson, M.E., 1979, The Ortiz mine, in Ingersoll, R.V., Woodward, L.A., and James, H.L., eds., Santa Fe country: New Mexico Geological Society, 30th Annual Field Conference, Guidebook, p. 27–28.
- Nielson, R.L., 1968, Hypogene texture and mineral zoning in a copper-bearing granodiorite porphyry stock, Santa Rita, New Mexico: Economic Geology, v. 63, p. 37-50. Nielson, R.L., 1970, Mineralization and alteration in calcareous rocks near the Santa Rita stock, New Mexico, in Woodward, L.A., ed., Guidebook of the Tyrone-Big Hatchet Mountains-Florida Mountains region: New Mexico Geological Society, 21st Annual Field Conference, Guidebook, p. 133–139.
- Norman, D.I., Bazrfshan, K., and Eggleston, T.L., 1983, Mineralization of the Luis Lopez epithermal manganese deposits in light of fluid inclusion and geologic studies, in Chapin, C.E., and Callender, J.F., eds., Socorro Region II: New Mexico Geological Society, 34th Annual Field Conference, Guidebook, p. 247–251.
- Norman, D.I., Ting, W., Putnam, B.R., III, and Smith, R.W., 1985, Mineralization of the Hansonburg Mississippi Valley-type deposit, New Mexico: Insight from composition of gases in fluid inclusions: Canadian Mineralogist, v. 3, pt. 3, p. 353-368.
- North, R.M., 1982, Geology and ore deposits of the Orogrande mining district, Otero County, New Mexico: New Mexico Bureau of Mines and Mineral Resources Open-File Report 370, 23 p.
- North, R.M., 1983, History and geology of the precious metal occurrences in Socorro County, New Mexico, in Chapin, C. E., and Callender, J. F., eds., Socorro Region II: New Mexico Geological Society, 34th Annual Field Conference, Guidebook, p. 261-268.
- North, R.M., 1985, Geology and mineralogy of the Bear Mountains mining district, Socorro County, New Mexico[abs.]: New Mexico Geology, v. 7, no. 2, p. 42.

- North, R.M., and McLemore, V.T., 1985, Geology and mineralization of the El Cuervo Butte barite-fluorite-galena deposit, southern Santa Fe County, New Mexico, in Lucas, S.G. and Zideck, J., eds., Santa Rosa-Tucumcari region: New Mexico Geological Society, 36th Annual Field Conference, Guidebook, p. 301–305.
- North, R.M., and McLemore, V.T., 1986, Silver and gold occurrences in New Mexico: New Mexico Bureau of Mines and Mineral Resources, Resource Map 15. 32 p., scale 1:1.000,000.
- North, R.M., and McLemore, V.T., 1987, Mineralization in the Luis Lopez mining district, Socorro County, New Mexico-A summary, in Guidebook for the 1987 conference, 24th annual meeting of the Clay Minerals Society and 36th Annual Clay Minerals Conference: New Mexico Bureau of Mines and Mineral Resources, p. 68-73.
- North, R.M., and McLemore, V.T., 1988, A classification of the precious metal deposits of New Mexico; in Bulk mineable precious metal deposits of the western United States Symposium Volume: Geological Society of Nevada, Reno, Symposium held April 6-8, 1987, p. 625-660.
- North, R.M., and Tuff, M.A., 1986a, Wulfenite and associated minerals from the Red Lake prospects, Eddy County, New Mexico [abs.]: New Mexico Geology, v. 8, no. 2, p. 42–43.
- North, R.M., and Tuff, M.A., 1986b, Fluidinclusion and trace-element analyses of some barite-fluorite deposits in southcentral New Mexico, in Clemons, R.E., King, W.E., Mack, G.H., and Zidek, J., eds., Truth or Consequences Region: New Mexico Geological Society, 37th Annual Field Conference, Guidebook, p. 301-306.
- Northrop, S.A., 1942, Minerals of New Mexico: Albuquerque, New Mexico University Bulletin 379, Geological Series, v. 6, no. 1, 387 p.
- Northrop, S.A., 1959, Minerals of New Mexico: University of New Mexico Press, Albuquerque, New Mexico, 665 p.
- Northrop, S.A., 1996, Minerals of New Mexico: University of New Mexico Press, Albuquerque, New Mexico, 356 p. Nutt, C.J., O'Neille, J.M., Kleinkopf, M.D.,
- Klein, D.P., Miller, W.R., Rodriguez, B.D., and McLemore, V.T., 1997, Geology and mineral resources of the Cornudas Mountains, New Mexico: U.S. Geological Survey Open-File Report OF97-282, 46 p.
- O'Neill, A.J. and Thiede, D.S., 1982, Uranium resources evaluation, Silver City quadrangle, New Mexico and Arizona: U.S. Department of Energy, Report PGJ/F-131(82), 139 p.
- Osburn, J.C., 1980, Evaluation of scoria deposits in New Mexico: Annual Report, July 1, 1978 to June 30, 1979: New Mexico Bureau of Mines and Mineral Resources, p. 75-80.
- Osburn, J.C., 1982, Scoria exploration and utilization in New Mexico, in Austin, G.S., comp., Industrial rocks and minerals of the Southwest: New Mexico Bureau of Mines and Mineral Resources Circular 182, p. 57–159.

- of the Cyprus Piños Altos deposit, in Trip 10 and 13; Tyrone, Piños Altos, Chino, Continental, Central district, New Mexico: Bootprints along the Cordillera, Field Guide, 29 p.
- Paige, S., 1911, The ore deposits near Piños Altos, New Mexico; in Contributions to economic geology, 1910, Part I-Metals and nonmetals except fuels, gold and silver: U.S. Geological Survey Bulletin 470-B, p. 109–125.
- Paige, S., 1912. The geologic and structural relationship at Santa Rita (Chino), New Mexico: Économic Geology, v. 7, p. 547-559.
- Paige, S., 1922, Copper deposits of the Tyrone district, New Mexico: U.S. Geological Survey Professional Paper 122, 53 p.
- Park, C.F., Jr., and McKinlay, P.F., 1948, Geology and ore deposits of Red River and Twining districts, Taos County, New Mexico: New Mexico Bureau of Mines and Mineral Resources Circular 18, 35 p. Perhac, R.M., 1970, Geology and mineral
- deposits of the Gallinas Mountains, Lincoln and Torrance Counties, New Mexico: New Mexico Bureau of Mines and Mineral Resources Bulletin 95, 51 p.
- Peterson, S.L., 1976, Geology of the Apache No. 2 mining district, Hidalgo County, New Mexico [M.S. thesis]: University of New Mexico, Albuquerque, 86 p.
- Pettit, R.F., Jr., 1946, Mineral resources of Colfax County: New Mexico Bureau of Mines and Mineral Resources Open-File Report 15, 50 p.
- Phillips, J.S., 1960, Sandstone-type copper deposits of the western United States [Ph.D. dissertation]: Harvard University, Cambridge, 320 p.
- Phillips, R.S., 1990, Geochemistry of hydrothermal Th-U-REE quartz/fluorite veins from the Capitan pluton [M.S. thesis]: New Mexico Institute of Mining and Technology, Socorro, NM, 202 p.
- Phillips, R.S., Campbell, A.R., and McLemore, V.T., 1991, Th-U-REE quartz-fluorite veins, Capitan pluton, New Mexico: evidence for a magmatic-hydrothermal origin origin, in Barker, J.M., Kues, B.S, Austin, G.S., and Lucas, S.G., eds., Geology of the Sierra Blanca, Sacramento, and Capitan Ranges, New Mexico: New Mexico Geological Society, Socorro, 42nd Annual Field Conference, Guidebook, p. 129-136.
- Potter, L.S., 1988, Petrology and petrogenesis of Tertiary igneous rocks, Chico Hills, New Mexico [M.S. thesis]: Iowa State University, Ames, 179 p.
- Potter, L.S., Nordlie, B.E., and Stormer, J.C., 1991, Evolution of the Chico Hills alkalic sill complex, northeast New Mexico: chemical, mineralogical, and isotopic evidence (abs.): Geological Society of America, Abstracts with Programs, v. 21, p. 57.
- Powers, R.S., 1976, Geology of the Summit Mountains and vicinity, Grant county, New Mexico and Greenlee County, Arizona [M.S. thesis]: University of Houston, 107 p.

- Osterberg, M. and Muller, P., 1994, Geology Pratt, W.P., 1967, Geology of the Hurley West quadrangle, Grant County, New Mexico: U.S. Geological Survey Bulletin 1241-E, 91 p.
 - Putnam, B.R., III, Norman, D.I., and Smith, R.W., 1983, Mississippi Vallev-type leadfluorite-barite deposits of the Hansonburg mining district; in Chapin, C.E., and Callender, J.F., eds., Socorro Region II: New Mexico Geological Society, 34th Annual Field Conference, Guidebook, p. 253-259
 - Raines, G.L., Erdman, J. A., McCarthy, J. H., and Reimer, G. M., 1985, Remotely sensed limonite anomaly on Lordsburg Mesa, New Mexico: Possible implications for uranium deposits: Economic Geology, v. 80, no. 3, p. 575–590.
 - Ratté, J.C., 1981, Geologic map of the Mogollon quadrangle, Catron County, New Mexico: U.S. Geological Survey, Geologic Quadrangle Map GQ-1557, scale 1:24,000.
 - Ratté, J.C., and Brooks, W.E., 1983, Geologic map of the Mule Creek quadrangle, Grant County, New Mexico: U.S. Geological Survey, Miscellaneous Field Studies Map MF-1666, scale 1:48,000.
 - Ratté, J.C., Gaskill, D.L., Eaton, G.P., Peterson, D.L., Stotelmeyer, R.B., and Meeves, H.C., 1979, Mineral resources of the Gila Primitive Area and Gila Wilderness, New Mexico: U.S. Geological Survey Bulletin 1451, 229 p.
 - Ratté, J.C., Hassemer, J.R., Martin, R.A., and Lane, M., 1982a, Mineral resource potential of the Lower San Francisco Wilderness Study Area and Contiguous Roadless Area, Greenlee County, Arizona, and Catron and Grant Counties, New Mexico: U.S. Geological Survey miscellaneous Field Studies Map MF-1463C, scale 1:62,500, 6 p.
 - Ratté, J.C., Hassemer, J.R., Martin, R.A., and Briggs, J.P. 1982b, Mineral resource potential map of the Hells Hole Further Planning Area, Greenlee County, Arizona, and Grant County, New Mexico: U.S. Geological Survey, Miscellaneous Field Studies Map MF-1344-E, scale 1:62,500, 7 p.
 - Ratté, J.C., and Stotelmeyer, R.B., 1984, Gila Wilderness, New Mexico; in Wilderness mineral potential: U.S. Geological Survey, Professional Paper 1300, v. 2, p. 811-813.
 - Rawson, D.E., 1957, Geology of the Tecolote Hills area, Lincoln County, New Mexico [M.S. thesis]: University New Mexico. Albuquerque, NM, 77 p.
 - Raymond, R.W., 1870, Mineral resources of the United States: U.S. Geological Survey, Government Printing Office, 877 p.
 - Redmon, D.E., 1961, Reconnaissance of selected pegmatite districts in north-central New Mexico: United States Bureau of Mines, Information Circular 8013, 79 p.
 - Renault, J., Armstrong, A.K., Repetski, J.E., and Oscarson, R.L., 1995, Geology, mineralogy, geochemistry, and geothermometry of Kelly Limestone jasperoids. Magdalena mining district, New Mexico: New Mexico Bureau of Mines and Mineral Resources Bulletin 152, 50 p.

- Renshaw, J.L., 1984, Precambrian geology of the Thompson Peak area, Santa Fe County, New Mexico [M.S. thesis]: University of New Mexico, Albuquerque, 215 p.
- Restrepo, J.J., 1972, Geology and mineral deposits of the Rio Hondo-Red River divide, Taos County, New Mexico [M.S. thesis]: Colorado School of Mines, Golden, 132 p.
- Richter, D.H., and Lawrence, V.A., 1983, Mineral deposit map of the Silver City 1° x 2° quadrangle, New Mexico and Arizona: U.S. Geological Survey Miscellaneous Investigations Series Map I-1310-B, scale 1:250,000.
- Richter, D.H., Sharp, W.N., Watts, K.C., Raines, G.L., Houser, B.B., and Klein, D.P., 1983, Mineral resource assessment of the Silver City 1° x 2° quadrangle, New Mexico-Arizona: U.S. Geological Survey Open-File Report 83-924, 77 p.
- Ridgley, J.L., and Light, T.D., 1983, Mineral resource potential map of the Chama River Canyon Wilderness and contiguous Roadless area, Rio Arriba County, New Mexico: U.S. Geological Survey, Map MF-1523B, 8 p.
- Ridgley, J.L., Long, C.L., and Schreiner, R.A., 1988, Mineral resources of the Rio Chama Wilderness Study Area, Rio Arriba County, New Mexico: U.S. Geological Survey, Bulletin 1733, 16 p.
- Riesmeyer, W.D., 1978, Precambrian geology and ore deposits of the Pecos mining district, San Miguel and Santa Fe Counties, New Mexico [M.S. thesis]: University of New Mexico, Albuquerque, 215 p.
- Riesmever, W.D., and Robertson, I.M., 1979. Precambrian geology and ore deposits of the Pecos mine, San Miguel County, New Mexico, in Ingersoll, R.V., Woodward, L.A., and James, H. L., eds., Santa Fe country: New Mexico Geological Society, 30th Annual Field Conference, Guidebook, p. 175–179.
- Riggins, A.M., 2014, Origin of the REEbearing episyenites in the Caballo and Burro Mountains, New Mexico [M.S. thesis]: New Mexico Institute of Mining and Technology, Socorro, 148 p.
- Roberts, R.G. and Sheahan, P.A., eds., 1988, Ore deposit models: Geological Society of Canada, Geoscience Canada, Reprint Series 3, 194 p.
- Roberts, T.T., Parkison, G.A., and McLemore, V.T., 1990, Geology of the Red River district, Taos County, New Mexico, in Bauer, P.W., Lucas, S.G., Mawer, C.K., and McIntosh, W.C., eds., Tectonic Development of the Southern Sangre de Cristo Mountains, New Mexico: New Mexico Geological Society, 41st Annual Field Conference, Guidebook, p. 375-380.
- Robertson, J.M., Fulp, M. S., and Daggett, M. D., III, 1986, Metallogenic map of volcanogenic massive sulfide occurrences in New Mexico: U. S. Geological Survey Miscellaneous Field Studies Map MF-1853-A, scale 1:1,000,000.
- Rose, A.W., and Baltosser, W.W., 1966, The porphyry copper deposits at Santa Rita, New Mexico; in Titley, S.R., and Hicks, C.L., eds., Geology of porphyry copper deposits in southwestern North America: University of Arizona Press, p. 205-220.

- Ross, E., 1909, A report on a portion of the Soda Springs mining district in Bernalillo County, New Mexico [B.S. thesis]: University of New Mexico, Albuquerque, 19 p.
- Rothrock, H.E., Johnson, C.H., and Hahn, A.D., 1946, Fluorspar resources in New Mexico: New Mexico Bureau of Mines and Mineral Resources Bulletin 21, 245 p. Roths, P., 1991, Preliminary results of investigation of Proterozoic outcrops, southern
- San Andres Mountains, New Mexico [abs.]: Geological Society of America, Abstracts with Programs, v. 23, p. 88.
- Ryberg, G.E., 1991, Geology of the Vera Cruz mine and breccia pipe, Lincoln County, New Mexico, in Barker, I.M., Kues, B.S., Austin, G.S., and Lucas, S.G., eds., Geology of the Sierra Blanca, Sacramento, and Capitan Ranges, New Mexico: New Mexico Geological Society, 42nd Annual Field Conference, Guidebook, p. 329–332.
- Sanders, P.A., and Giordano, T.H., 1986. Geology and mineralization of the Kingston mining district, New Mexico, in Clemons, R.E., King, W.E., Mack, G.H., and Zidek, J., eds., Truth or Consequences Region: New Mexico Geological Society, 37th Annual Field Conference, Guidebook, p. 287–292.
- Sandusky, C.L., and Kaufman, W.H., 1972, Geology of the Pintada mine, in Kelley, V.C. and Trauger, F.D., eds., East-central New Mexico: New Mexico Geological Society, 23rd Annual Field Conference, Guidebook, p. 176–177.
- Santos, E.S., Hall, R.B., and Weisner, R.C., 1975, Mineral resources of the San Pedro Parks Wilderness and vicinity, Rio Arriba and Sandoval Counties, New Mexico: U.S. Geological Survey Bulletin 1385-C, 29 p.
- Schilling, J.H., 1960, Mineral resources of Taos County, New Mexico: New Mexico Bureau of Mines and Mineral Resources Bulletin 71, 124 p.
- Schmidt, P.G., and Craddock, C., 1964, Geology of the Jarilla Mountains, Otero County, New Mexico: New Mexico Bureau of Mines and Mineral Resources Bulletin 82, 55 p.
- Schreiner, R.A., 1986, Mineral investigation of a part of the Rio Chama Wilderness Study Area, Rio Arriba County, New Mexico: U.S. Bureau of Mines Open-File Report MLA 38-86, 10 p.
- Schreiner, R.A., 1991. Preliminary investigations of rare-earth-element-bearing veins, breccias, and carbonatites in the Laughlin Peak area, Colfax County, New Mexico: U.S. Bureau of Mines, MLA 99-93, 189 p.
- Schreiner, R.A., 1993. Mineral investigation of the rare-earth-element-bearing deposits, Red Cloud Mining district, Gallinas Mountains, Lincoln County, New Mexico: U.S. Bureau of Mines Open-File Report 2-91, 62 p.
- Schreiner, R.A., 1994. Mineral investigation of Wind Mountain and the Chess Draw area, Cornudas Mountains, Otero County, New Mexico: U.S. Bureau of Mines, MLA 26-94, 51 p.

- Schutz, J. L., and Nelsen, C.J., 1991, Geology and gold mineralization of the Carache Canvon breccia pipe, Ortiz Mountains, New Mexico, in Hausen, D.M., Halbe, D.N., Petersen, E.U., and Tafuri W.J., Gold '90: Society for Mining, Metallurgy, and Exploration, Inc., Littleton, Colorado, p. 65-81.
- Seager, W.R., 1981, Geology of the Organ Mountains and southern San Andres Mountains, New Mexico: New Mexico Bureau of Mines and Mineral Resources Memoir 36, 97 p.
- Seager, W.R., and Hawley, J.W., 1973, Geology of Rincon quadrangle, New Mexico: New Mexico Bureau of Mines and Mineral Resources Bulletin 101, 42 p.
- Seager, W.R., Hawley, J.W., and Clemons, R.E., 1971, Geology of San Diego Mountain area, Doña Ana County, New Mexico: New Mexico Bureau of Mines and Mineral Resources Bulletin 7, 38 p.
- Seager, W.R., Kottlowski, F.E., and Hawley, I.W., 1976, Geology of Doña Ana Mountains, New Mexico: New Mexico Bureau of Mines and Mineral Resources Circular 147, 36 p.
- Seager, W.R. and Mack, G H., 1990, Eagle Nest-Granite Hill area, Luna County, New Mexico-a new look at some old rocks: New Mexico Geology, v. 12, p. 1–7, 19.
- Seager, W.R., and Mack, G.H., 1994, Geology of East Potrillo Mountains and vicinity, Doña Ana County, New Mexico: New Mexico Bureau of Mines and Mineral Resources, Bulletin 113, 27 p.
- Segerstrom, K., and Antweiler, J.C., III, 1975, Placer-gold deposits of the Las Animas district, Sierra County, New Mexico: U.S. Geological Survey Open-File Report 75-206, 39 p.
- Segerstrom, K., and Ryberg, G.C., 1974, Geology and placer-gold deposits of the Jicarilla Mountains, Lincoln County, New Mexico: U.S. Geological Survey Bulletin 1308, 25 p.
- Segerstrom, K., Stotelmeyer, R.B., and Williams, F.E., 1979, Mineral resources of the White Mountain Wilderness and adjacent areas, Lincoln County, New Mexico: U. S. Geological Survey Bulletin 1453, 135 p.
- Sheahan, P.A. and Cherry, M.E., eds., 1993. Ore deposit models; Volume II: Geological Society of Canada, Geoscience Canada, Reprint Series 6, 154 p.
- Sheffer, H.W. and Goldsmith, L.A., 1969, Tantalum project, Rociada, New Mexico: New Mexico Bureau of Mines and Mineral Resources Circular 2, 15 p.
- Shepard, M.D., 1984, Geology and ore deposits of the Hermosa mining district. Sierra County, New Mexico [M. S. thesis]: University of Texas at El Paso, 215 p.
- Shepard, M.D., 1985, Geology and mineralization of the Hermosa mining district, Sierra County, New Mexico, in Eggleston, T.L., compiler, Epithermal deposits in New Mexico: New Mexico Bureau of Mines and Mineral Resources Circular 199, p. 17–24.
- Sherer, R.L., 1990, Pajarito yttrium-zirconium deposit, Otero County, New Mexico: New Mexico Geology, v. 12, p. 21.

- Sillitoe, R.H., 1972, Relation of metal provinces in western America to subduction of oceanic lithosphere: Geological Society of America, Bulletin, v. 83, p. 813-818.
- Sillitoe, R.H., 1981, Ore deposits of the Cordilleran and island arc settings, in Dickinson, W.R., and Payne, W.D., eds., Relations of tectonics to ore deposits in the southern Cordillera: Arizona Geological Society Digest, v. 14, p. 49-69.
- Sillitoe, R.H., 2005, Supergene oxidized and enriched porphyry copper and related deposits, in Hedenquist, J.W., Thompson, J.F.H., Goldfarb, R.J., and Richards, J.P., eds., Economic Geology 100th Anniversary Volume: Economic Geology, p. 723-768.
- Simon, D.B., 1973, Geology of the Silver Hill area, Socorro County, New Mexico [M. S. thesisl: New Mexico Institute of Mining and Technology, Socorro, 107 p., New Mexico Bureau of Mines and Mineral Resources Open-File Report 41.
- Slawson, W.R., and Austin, C.F., 1962, An isotope study defines a geologic structure: Economic Geology, v. 57, p. 21-29.
- Smith, C.T., 1987, Further evaluation, Independence claim group, Mockingbird Mining Company, Socorro, New Mexico: unpublished report on file at NMBMMR petroleum core library, 116 p.
- Smith, C.T., Budding, A. J., and Pitrat, C.W., 1961, Geology of the southeastern part of the Chama Basin: New Mexico Bureau of Mines and Mineral Resources Bulletin 75, 57 p.
- Smith, T.J., 1981, Barite in the White Sands Missile Range: New Mexico Geology, v. 3, p. 1–5.
- Soulé, J.H., 1956, Reconnaissance of the "red bed" copper deposits in southeastern Colorado and New Mexico: U.S. Bureau of Mines, Information Circular 7740, 74 p. Soulé, J.H., 1972, Structural geology of
- northern part of Animas Mountains, Hidalgo County, New Mexico: New Mexico Bureau of Mines and Mineral Resources Circular 125, 15 p.
- Staatz, M.H., 1985, Geology and description of the thorium and rare-earth veins in the Laughlin Peak area, Colfax County, New Mexico: U.S. Geological Survey Professional Paper 1049-E, 32 p.
- Staatz, M.H., 1986, Geologic map of the Pine Buttes quadrangle, Colfax County, New Mexico: U.S. Geological Survey, Geologic Quadrangle Map GQ-1591, scale 1:24,000.
- Staatz, M.H., Adams, J.W., and Conklin, N.M., 1965, Thorium-bearing microclinerich rocks in the southern Caballo Mountains, Sierra County, New Mexico: U.S. Geological Survey Professional Paper 525-D, p. 48-51.
- Stein, H.L., 1983, Geology of the Cochiti mining district, Jemez Mountains, New Mexico [M.S. thesis]: University of New Mexico, Albuquerque, 122 p.
- Stott, C.E., 1931, Geology of the Pecos mine: Engineering and Mining Journal, v. 131, p. 270–275.

- Otero County, New Mexico [abs.]: Geological Society of America, Abstracts with Programs, v. 23, p. 98.
- Strongin, O., 1957, Geology and ore deposits of Apache Hills and northern Sierra Rica, Hidalgo County, New Mexico [Ph. D. dissertation]: Columbia University, New York, 221 p.
- Sully, J.M., 1908, Report on property of Santa Rita Company situated in Grant County, New Mexico: unpublished report on file at New Mexico Bureau of Mines and Mineral Resources, 96 p.
- Talmage, S.B., and Wootton, T.P., 1937, The non-metallic mineral resources of New Mexico and their economic features (exclusive of fuels): New Mexico Bureau of Mines and Mineral Resources Bulletin 12, 159 p.
- Thompson, A. J., 1965a, Lead; in Mineral and water resources of New Mexico: New Mexico Bureau of Mines and Mineral Resources Bulletin 87, p. 149-154.
- Thompson, A. J., 1965b, Zinc, in Mineral and water resources of New Mexico: New Mexico Bureau of Mines and Mineral Resources Bulletin 87, p. 154-159.
- Thompson, J.R., 1983, Mineral investigation of the Guadalupe Escarpment Wilderness Study Area, Eddy County, New Mexico: U.S. Bureau of Mines, Report MLA 41-83, 7 p.
- Thompson, T.B., 1968, Hydrothermal alteration and mineralization of the Rialto Stock, Lincoln County, New Mexico: Economic Geology, v. 63, p. 943–949.
- Thompson, T.B., 1973, Mineral deposits of Nogal and Bonito mining districts, New Mexico: New Mexico Bureau of Mines and
- Mineral Resources Circular 123, 29 p. Thompson, T.B., 1995, Characterization of alkaline rock-related mineralization in the Nogal mining district, Lincoln County, New Mexico, Discussion: Economic Geology, v. 90, no. 4, p. 983-984.
- Thorman, C.H., and Drewes, H., 1978, Geologic map of the Gary and Lordsburg quadrangles, Hidalgo County, New Mexico: U.S. Geological Survey, Miscellaneous Investigation Series Map I-1151, scale 1:24,000.
- Thorman, C.H., and Drewes, H., 1980, Geologic map of the Victorio Mountains, New Mexico: U.S. Geological Survey, Miscellaneous Field Studies Map MF-1175, scale 1:24,000.
- Tingley, J.V., 1998, Mining districts of Nevada: Nevada Bureau of Mines and
- Geology, Report 47, 128. Tooker, E.W., and Vercoutere, T.L., 1986, Gold in the conterminous United States. perspective of 1986-Preliminary map of selected geographic, economic, and geologic attributes of productive (>10,000 oz) gold districts: U.S. Geological Survey
- Open-File Report 86-209, 32 p.
- Tschanz, C.M., Laub, D.C., and Fuller, G.W. 1958, Copper and uranium deposits of the Coyote district, Mora County, New Mexico: U.S. Geological Survey Bulletin 1030-L. p. 343-398.

- Strachan, D.G., 1991, Ore Grande district, Turner, D. R., 1990, Geochemistry, stable isotopes, and fluid flow of the Empire zinc skarns, Central mining district, Grant County, New Mexico [Ph. D. dissertation]: University of Utah, Salt Lake City, 295 p.
 - Turner, D.R. and Bowman, J.R., 1993, Origin and evolution of skarn fluids, Empire zinc skarns, Central mining district, New Mexico, U.S.A.: Applied Geochemistry, v. 8, p. 9–36.
 - USBM (U.S. Bureau of Mines), 1927-1990, Minerals Yearbook: Washington, D.C., U.S. Government Printing Office, variously paginated.
 - USGS (U.S. Geological Survey), 1902-1927, Mineral resources of the United States (1901-1923): Washington, D.C., U.S. Government Printing Office, variously paginated.
 - USGS (U.S. Geological Survey), 1965, Mineral and water resources of New Mexico: New Mexico Bureau of Mines and Mineral Resources Bulletin 87, 437 p.
 - Van Allen, B.R., Emmons, D.L., and Paster, T.P., 1986, Carbonatite dikes of the Chupadera Mountains, Socorro, County, New Mexico: New Mexico Geology, v. 8, no. 2, p. 25–29, 40.
 - Van Allen, B.R., Gill, R.D., and Emmons, D.L. 1983, Minerals reconnaissance of the Pedro Armendaris Grants nos. 33 and 34 and adjacent areas, Sierra and Socorro Counties, New Mexico: Tenneco Minerals Company report available at Library of the University of Wyoming in Laramie, 159 p.
 - Vance, Z., 2013, Mineralogy, Geochemistry and Genesis of the Hydrothermal REE-Fluroite-AG-PB-CU Ore Deposits of the Gallinas Mountains, New Mexico [M.S. thesis]: Socorro, New Mexico Institute of Mining and Technology, 219 p.
 - Von Bargen, D.J., 1979, The silver-antimonymercury system and the mineralogy of the Black Hawk district, New Mexico [Ph.D dissertation]: Purdue University, West Lafayette, 226 p.
 - Wargo, J.G., 1964, Geology of a disseminated copper deposit near Cerrillos, New Mexico: Economic Geology, v. 59, p. 1525-1538.
 - Weber, R.H., 1964, Geology of the Carrizozo quadrangle, New Mexico: New Mexico Geological Society, Guidebook 15, p. 100-109.
 - Wells, E.H., and Wootton, T.P., 1940, Gold mining and gold deposits in New Mexico: New Mexico Bureau of Mines and Mineral Resources Circular 5, 25 p.
 - White, J.L., 1991, Ore deposits of the San Pedro mine and vicinity, Santa Fe County, New Mexico (abs.): Geological Society of America, Abstracts with Programs, v. 23, p. 104.
 - Wilkins, J., and Hedrick, T.L., 1991, The relationship between the Emory cauldron and mineralization in the Carpenter district, Grant County, New Mexico [abs.]: Geological Society of America, Abstracts with Programs, v. 23, p. 105.

- Wilkinson, W.H., 1976, Geology of the Tres Montosas–Cat Mountain area, Socorro County, New Mexico: M.S. thesis, New Mexico Institute of Mining and Technology, Socorro, 169 p., also New Mexico Bureau of Mines and Mineral Resources, Open-file Report 39.
- Willard, M.E., 1973, Geology of the Luis Lopez manganese district, New Mexico: New Mexico Bureau of Mines and Mineral Resources Open-File Report 186, 81 p.
- Williams, F.E., 1966, Fluorspar deposits of New Mexico: U.S. Bureau of Mines Information Circular 8307, 143 p.
- Williams, M.L., 1982, Geology of the copper occurrence at Copper Hill, Picuris Mountains, New Mexico: M.S. thesis, University of Arizona, Tucson, 98 p.
- Williams, M.L. and Bauer, P.W., 1995, The Copper Hill Cu-Ag-Sb deposit, Picuris Range, New Mexico: Retrograde mineralization in a brittle-ductile trap: Economic Geology, v. 90, p. 1994–2005.
- Williams, S.A., 1978, Mineralization at Granite Gap, Hidalgo County, New Mexico, in Callender, J.F., Wilt, J., Clemons, R.E., James, H.L., eds., Land of Cochise (Southeastern Arizona): New Mexico Geological Society, 29th Annual Field Conference, Guidebook, p. 329–330.
- Wobus, R.A., and Manley, K., 1982, Reconnaissance geologic map of the Burned Mountain quadrangle, Rio Arriba County, New Mexico: U.S. Geological Survey, Miscellaneous Field Studies Map MF-1409, scale 1:24,000.
- WoldeGabriel, G., 1989, Hydrothermal systems in two areas of the Jemez volcanic field: Sulphur Springs and the Cochiti mining district: Los Alamos Report, LA-11509-OBES, 67 p.

- Woodward, L.A., 1987, Geology and mineral resources of Sierra Nacimiento and vicinity, New Mexico: New Mexico Bureau of Mines and Mineral Resources Memoir 42, 84 p.
- Woodward, L.A., and Fulp, M.S., 1991, Gold mineralization associated with alkali trachyte breccia in the Gallinas Mining district, Lincoln County, New Mexico, in Barker, J.M., Kues, B.S, Austin, G.S., and Lucas, S.G., eds., Geology of the Sierra Blanca, Sacramento, and Capitan Ranges, New Mexico: New Mexico Geological Society, 42nd Annual Field Conference, Guidebook, p. 323–325.
- Woodward, L.A., Kaufman, W.H., Schumader, O. L., and Talbatt, L.W., 1974, Stratabound copper deposits in Triassic sandstone of Sierra Nacimiento: Economic Geology, v. 69, p. 108–120.
- Woodward, L.A., Parchman, M.A., Edwards, D.L., and Husler, S.W., 1979, Stratigraphy and mineralization of the Hell Canyon greenstone belt (Precambrian), New Mexico, in Ingersoll, R.V., Woodward, L.A., and James, H.L., eds., Santa Fe country: New Mexico Geological Society, 30th Annual Field Conference, Guidebook, p. 189–195.
- Woodward, L.A., Snyder, D.O., and Husler, J.W., 1978, Geology and mineralization at the Milagros gold deposit, central New Mexico: The Mountain Geologist, v. 14, no. 3, p. 73–78.
- Wright, A., 1983, The Ortiz gold deposit (Cunningham Hill)—geology and exploration; in Papers given at the precious-metals symposium, Sparks, Nevada, November 17–19, 1980: Nevada Bureau of Mines and Geology, Report 36, p. 42–51.

- Wronkiewicz, D.J., Norman, D.I., Parkison, G.A., and Emanuel, K.M., 1984, Geology of the Cochiti mining district, Sandoval County, New Mexico, in Baldridge, W.S., Dickerson, P.W., Riecker, R.E., and Zideck, J., eds., Rio Grande rift: northern New Mexico: New Mexico Geological Society, 35th Annual Field Conference, Guidebook, p. 219–222.
- Wunder, R.D. and Trujillo, A.D., 1987, Chino mine modernization: Mining Engineering, v. 39, no. 7, p. 867–872.
- Young, T.H., 1982, Geological and exploration characteristics of precious metal mineralization at the Volcano mine and vicinity, Peloncillo Mountains, Hidalgo County, New Mexico [M.S. thesis]: University of Arizona, Tucson, 185 p.
- Yung, M.B., and McCaffery, R.S., 1902, The ore deposits of the San Pedro district, New Mexico: Transactions of the American Institute of Mining Engineers, v. 33, p. 350–362.
- Zeller, R.A., Jr., 1970, Geology of Little Hatchet Mountains, Hidalgo and Grant Counties, New Mexico: New Mexico Bureau of Mines and Mineral Resources Bulletin 96, 26 p.
- Zeller, R.A., Jr., 1975, Structural geology of the Big Hatchet Peak quadrangle, Hidalgo County, New Mexico: New Mexico Bureau of Mines and Mineral Resources Circular 146, 23 p.
- Zeller, R.A., Jr., and Alper, A.M., 1965, Geology of the Walnut Wells quadrangle, Hidalgo County, New Mexico: New Mexico Bureau of Mines and Mineral Resources Bulletin 84, 105 p.

SELECTED CONVERSION FACTORS* **To Convert** Multiple By To Obtain Length Density inches, in 2.540 lb incentimeters, cm Viscosit 3.048×10^{-1} feet, ft meters, m 9.144×10^{-1} yards, yds m poises Dischar 1.609 statute miles, mi kilometers, km 1.829 U.S. § fathoms m 1.0×10^{-8} angstroms, Å cm gpm 1.0×10^{-4} ft3 sec Å micrometers, µm Area Hydrolid 6.452 U.S. § in² cm² 9.29×10^{-2} Permea ft^2 m^2 yds2 8.361×10^{-2} m^2 darcie mi^2 2.590 km² Transm 4.047×10^{3} acres m^2 U.S. § 4.047×10^{-1} hectares, ha U.S. § acres Volume (wet and dry) Energy, 1.639×10^{-1} Britis in cm3 BTU ft³ 2.832×10^{-2} m³ vds³ 7.646×10^{-1} m³ BTU liters, l or L fluid ounces 2.957×10^{-2} Temper 9.463 × 10-1 °C+ quarts 1 U.S. gallons, gal 3.785 °C+ 1 U.S. gal 3.785×10^{-3} m^3 °F - 3 1.234×10^{-3} acre-ft m³ barrels (oil), bbl 1.589×10^{-1} m³ ft^2 = 0.0929 Weight, mass ounces avoirdupois, avdp 2.8349×10^{1} grams, gr 3.1103×10^{1} troy ounces, oz pounds, lb 4.536×10^{-1} kilograms, kg long tons 1.016 metric tons, mt short tons 9.078×10^{-1} mt 3.43×10^{1} oz mt1 parts per million, ppm

APPENDIX 1 FOLLOWS ON PAGE 36. Mining districts and prospect areas in New Mexico (updated and modified from Lindgren et al., 1910; File and Northrop, 1966; Howard, 1967; North and McLemore, 1986; McLemore and Chenoweth, 1989; McLemore, 2001). Districts and prospect areas are in alphabetical order by county then by district name. Estimated production is in dollars at the time of production. Commodity symbols are explained in Table 5. Types of deposits are summarized in Tables 2 and 3 and described by McLemore et al. (2017). Summary of metals production is in Table 1. REE=rare earth elements, PGE=platinum group elements, VMS=volcanic massive sulfide, MVT=Mississippi Valley type, RGR=Rio Grande rift, GPM=Great Plains Margin. Names in italics are prospect areas with no production. Note that the Grants uranium district consists of several subdistricts as indicated by McLemore and Chenoweth (1989).

APPENDICES 1, 2, AND 3 in their complete form are available for download online in Excel, CVS, and Pdf formats through our website at XXXXXXXNEED REPOSITORY LINK.

To Convert	Multiply By	To Obtain
1		
$^{3} (= 1b/in^{3})$	2.768×10^{1}	$\operatorname{gr} \operatorname{cm}^{-3} (= \operatorname{gr/cm}^3)$
ity		
s	1.0	gr cm- ¹ sec- ¹ or dynes cm ⁻²
rge		
gal min ⁻¹ , gpm	6.308×10^{-2}	1 sec-1
	6.308×10^{-5}	m ³ sec ⁻¹
c-1	2.832×10^{-2}	m ³ sec ⁻¹
c conductivity		
gal day-1 ft-2	4.720×10^{-7}	m sec ⁻¹
ability		
es	9.870×10^{-13}	m ²
nissivity		
gal day-1 ft-1	1.438×10^{-7}	m ² sec ⁻¹
gal min ⁻¹ ft ⁻¹	2.072×10^{-1}	1 sec-1 m-1
, heat		
sh thermal units BTU	2.52×10^{-1}	calories, cal
	1.0758×10^{2}	kilogram-meters, kgm
lb-1	5.56×10^{-1}	cal kg-1
rature		
273	1.0	°K (Kelvin)
17.78	1.8	°F (Fahrenheit)
32	5/9	°C (Celsius)

*Divide by the factor number to reverse conversions.

Exponents: for example 4.047 \times 10^3 (see acres) = 4,047; 9.29 \times 10^2 (see $ft^2)$ = 0.0929

District Id, District or Prospect Area (highlighted)	County	Major commodity catergory	Year of Discovery	Year of Initial Production-Year of Last Production	Estimated Cumulative Production (all commodities)	Commodities Produced	Other commodities	Types of Deposits	Description	Comments
DIS001, Albuquerque	Bernalillo	industrial minerals	before 1900	1900-present	>\$1,000,000	brick, clay, scoria, aggregate, gypsum	_	aggregate, clay, processing plants	Plants producing bricks from local clay, cinder blocks from scoria, and wallboard from gypsum. Aggreagate locally mined.	Kinney Brick Co. (NMCI0106) has operat a plant in Albuquerque since 1928.
DIS012, Bernabe Montaño subdistrict (Grants district)	Bernalillo, Cibola, Sandoval	uranium	1970s	_	\$0	_	U, V, Ti, Zr, REE, Th, Mo	sandstone uranium, beach- placer sandstone	Sandstone uranium deposits in Jurassic Morrison Formation. Cretaceous beach placer sandstone deposits.	No production. Subdistrict of the Grants uranium region. Exploration drilling in the 1970s and 1980s.
DIS002, Coyote Canyon	Bernalillo	metals	1900	1910–1916	\$4,000-12,000	F, Pb, Ag, Au	Cu, Ba, Be, Fe	pegmatite, placer gold, RGR, scoria, Vein and replacement deposits in Proterozoic rocks	Veins filling faults and fissures in Proterozoic schist, phyllite, and granite gneiss. Ba-F-Pb veins in Pennsylvanian Sandia and Madera Formations.	Can be separated from Tijeras Canyon district by geology and locations of mines (North and McLemore, 1986).
DIS250, Hell Canyon	Bernalillo, Torrance, Valencia	metals	1880	1880–1976	\$350,000	Au, Ag, Cu, Mo	_	Vein and replacement deposits in Proterozoic rocks, VMS, placer gold	Veins filling shear zones in Proterozoic greenstone. Gold placers. Fulp and Woodward (1990) suggest these veins are epithermal veins.	Can be separated from Tijeras Canyon district by geology and locations of mines (North and McLemore, 1986).
DIS004, Tijeras Canyon	Bernalillo	industrial minerals	1880	1880–present	>\$1,000,000,000	cement, limestone, clay, Cu, Pb, Au, Ag, F	Zn, U, Ba, Ni, REE, Th	RGR, sedimentary- copper, Vein and replacement deposits in Proterozoic rocks, VMS, placer gold, pegmatite, volcanogenic uranium, volcanic-epithermal vein, sedimentary	New Mexico produces 7 types of cement at an estimated capacity of 800,000 metric tons/ year from the Tijeras cement plant operated by Grupos Cementos de Chihuahua (GCC). Veins and small stratiform orebodies in Proterozoic Tijeras greenstone. Stratabound sedimentary- copper deposits in Permian Abo Formation and Ba-F-Pb veins in Pennsylvanian Madera Group. Placer gold deposits reported.	Metals produced 1880–1952. Cement produced 1959–present. Could have been mined by Spanish Colonials.
DIS006, Cimarron Mesa-Red Hill	Catron	industrial minerals	unknown	unknown	>\$10,000	aggregate, scoria	pumice	scoria	Scoria from basaltic field.	
DIS007, Mogollon	Catron	metals	1875	1875–1969	>\$25,000,000	Cu, Pb, Au, Ag, U, Zn	Ba, Mn, F, Mo, Fe, Te	volcanic-epithermal	Oligocene-Miocene veins filling faults cutting Oligocene volcanic rocks, in the ring-fracture zone of the Bursum caldera.	The largest gold-silver production from volcanic-epithermal veins in New Mexico.
DIS008, Red Basin- Pietown	Catron	uranium	1954	1954–1957	\$13,000	U, V	_	sandstone uranium, volcanogenic uranium	Roll-type sandstone uranium deposits are found along a paleosol formed at the top of the Crevasse Canyon Formation, just below the Eocene Baca Formation.	File and Northrop (1966) mention McPhau Ranch as a propect area.
DIS010, Wilcox	Catron, Grant	metals	1879	1941	\$100,000-500,000	Au, Ag, Cu, F, Te, Mn	Pb, Zn, Mo, Cd, Bi	volcanic-epithermal, fluorite veins	Veins filling faults and fissures cutting Oligocene volcanic rocks in the ring-fracture zone of the Bursum caldera. Acid-sulfate alteration is older than veins.	Includes Sevety-four district of File and Northrop (1966).
DIS011, Zuni salt lake	Catron	industrial minerals	1540	1540–1980s	\$1,000	salt	_	salt	Shallow, salt lake in a maar. Pueblo Indians harvest salt from the lake annually.	Salt plant in the 1930s.
DIS013, East Grants Ridge	Cibola	industrial minerals	1940s	1946–2000	>\$431,000,000	perlite, pumice	gems, Be, obsidian, scoria, garnet	perlite, pumice, scoria	Pumice was produced from 1939 to 1952. U.S. Gypsum Co. operated from 1953 to 2000. The U.S. Gypsum perlite mine produced <10,000 tpy perlite and trucked ore to a processing facility in Grants.	Limestone uranium deposits on flank of East Grants Ridge are in the Ambrosia Lak subdistrict of the Grants uranium district.
DIS014, Laguna subdistrict (Grants district)	Bernalillo, Cibola, Sandoval, Valencia	uranium	1951	1951–1983	\$2,000,000,000	U, V, Mo	Se	sandstone uranium, limestone uranium, uraniferous collapse-breccia pipe	Sandstone uranium deposits in Jurassic Morrison Formation. Limestone uranium deposits in Todilto Formation.	Subdistrict of the Grants uranium region, Woodrow breccia pipe (NMCI0106) is largest breccia pipe in NM
DIS015, Marquez subdistrict (Grants district)	Cibola, McKinley, Sandoval	uranium	1970s	1979–1980	\$714,000	U, V	_	sandstone uranium	Sandstone uranium deposits in Jurassic Morrison Formation.	subdistrict of the Grants uranium region
DIS017, Zuni Mountains	Cibola	metals	late 1800s	1905–1965	\$1,700,000- 8,400,000	Cu, Au, Ag, F, Pb, scoria, mica	U, V, Ba, Fe, REE, serpentinite, Te, PGE	sedimentary-copper, Vein and replacement deposits in Proterozoic rocks, RGR, episyenites (metasomatites), mica, scoria, high Ca limestone, Fe deposits	Quartz veins in shear zones and disseminated deposits in Proterozoic granite. Stratabound sedimentary-copper deposits in Permian Abo Formation. Fluorite veins filling faults and fissures in Proterozoic rocks and Permian Abo Formation. Platinum minerals identified in Proterozoic mafic rocks, but not in economic concentrations.	Metals produced 1905–1965. Fluorite produced 1946–1953.
DIS018, Cimarroncito	Colfax	metals	1890	1896–1940	<\$5,000	Au, Ag, Cu	Bi, Pb	GPM, placer gold	Skarn deposits in Pennsylvanian limestones adjacent to Oligocene porphyritic trachydacite to dacite dikes.	Gold placers worked in 1898, but production was not recorded (Johnson, 1972).
DIS019, Elizabethtown-Baldy	Colfax	metals	1866	1866–1968	\$10,000,000	Au, Ag, Cu, Pb, W	Mo, Bi, Te, U, Ni, Fe, garnet	GPM, placer gold	Veins filling fissures in Oligocene sills and Cretaceous Pierre Shale. Minor copper- and iron-skarn deposits in shale beds in the Pierre Shale. Gold placers in dry washes and Moreno Creek derived from the lode deposits.	T27, 28N, R16E is the Elizabethtown subdistrict and T27N, R16-18E is the Mount Baldy subdistrict. One of the early gold rushes in New Mexico in 1860s. Aztec mine (NMCO0034) yielded >\$4 million.

District Id, District or Prospect Area (highlighted)	County	Major commodity catergory	Year of Discovery	Year of Initial Production-Year of Last Production	Estimated Cumulative Production (all commodities)	Commodities Produced
DIS020, Laughlin Peak	Colfax	metals	1950s	?	\$0	_
DIS022, Springer	Colfax	industrial minerals	1890	1890–1899	\$90,000	limestone, cement
DIS023, Aden	Doña Ana, Luna	industrial minerals	1900s	1950s-present	\$3,000,000- 10,000,000	scoria, basalt
DIS024, Bear Canyon	Doña Ana	metals	1883	early 1900s-1950s	<\$5,000	Cu, Pb, Ba, Ag
DIS025, Black Mountain No. 1	Doña Ana	metals	1883	1883–1900s	\$33,000–78,000	Cu, Pb, F, Au, Ag
DIS026, Brickland	Doña Ana	industrial minerals	1900s	1900-present	<\$10,000,000	limestone, silica, brick clay, shale
DIS027, Doña Ana Mountains	Doña Ana	metals	1900	1900	\$5,000	Cu, Au, Ag
DIS028, Iron Hill	Doña Ana	metals	1930s	?	<\$10,000	Fe
DIS029, Northern Franklin Mountains	Doña Ana	metals	1914	1914	\$1,000	Ag, Pb, jarosite
DIS030, Organ Mountains	Doña Ana	metals	1830s (perhaps as early as 1797)	1849–1972	\$4,000,000	Cu, Au, Ag, Pb, Zn, U, F, Ba, Bi
DIS031, Potrillo	Doña Ana	metals	1883	?	<\$1,000	Cu, Au, Ag, Pb
Mountains	Dona Ana	metais	1885	ŗ	<\$1,000	Cu, Au, Ag, Fb
DIS032, Rincon	Doña Ana, Sierra	metals	1918	1918–2002	\$12,000–100,000	Mn, Ba, U, V, travertine, bentonite
DIS033, San Andrecito	Doña Ana, Sierra	metals	1890s	1914–1930	\$23,000	Cu, Ag, Pb, talc
DIS034, San Andres Canyon	Doña Ana	metals	1900	1900–1904	<\$1,000	Cu, Pb

Other commodities	Types of Deposits	Description	Comments		
Au, Ag, REE, U, Th, Nb, Fe, Be, zeolites	GPM, carbonatite, volcanogenic uranium	REE-Th veins and breccia deposits, trace gold in Tertiary volcanics and intrusions.	no production, exploration drilling in the 1980s.		
alum	sedimentary Limestone mined from quarry in Cretaceous Timpas limestone.		Cement plant operated 1890-1899 and produced 85,500 barrels of cement worth \$89,125.		
_	igneous, scoria	Scoria and basalt found in more than 150 cinder cones and associated basaltic flows that form the Potrillo volcanic field.	File and Northrop (1966) designated Black Mountain No. 2 as a separate district. McLemore (1996c) combined it with Aden		
Mo, F, V	RGR	Irregular replacement and vein deposits in Silurian dolomites and veins associated with a low-angle normal fault between Ordovician limestones and Proterozoic granite.			
Ba	RGR	Veins in Proterozoic granite at the contact of Proterozoic (?) diorite dikes and granite. Vein deposits along faults between Proterozoic granite and Ordovician El Paso Limestone, with minor replacement deposits in the El Paso Limestone.	Black Mountain is restricted to include only RGR deposits in the Black Mountain area. Mineral Hill deposits are in the Orga Mountains district.		
_	clay, sedimentary	American Eagle Brick pit consists of marine shales and siltstone of Lower Cretaceous age.	American Eagle Brick pit in production since 1979		
Mn	volcanic-epithermal, carbonate-hosted Pb-Zn (Cu, Ag) replacement, carbonate-hosted Pb-Zn (Cu, Ag) replacement	Veins at the contact of silicified rhyolite and altered Oligocene-Eocene Cleofas andesite.	_		
Cu, Mn	sedimentary iron deposits, carbonate-hosted Pb-Zn (Cu, Ag) replacement	Lenticular iron-replacements, breccia cement, and cavity fillings in Pennsylvanian-Permian limestones.	_		
F, Ba, clay	RGR, sedimentary	Veins filling faults in Silurian Fusselman Dolomite and along contact with overlying Devonian Canutillo Formation. Minor replacement deposits. Copiapo jarosite deposit is epithermal.	_		
Mo, Te, W, Sn, Mn, Fe, Be, asbestos, REE in stream sediments, garnet	GPM, carbonate-hosted Pb-Zn, copper-lead- zinc skarn, polymetallic veins, porphyry copper- molybdenum, Vein and replacement deposits in Proterozoic rocks, RGR, carbonate-hosted manganese replacement, fluorite veins	Zoned replacement and vein deposits in Paleozoic limestones and dolomites surrounding Tertiary Organ batholith. Inner zone consists of gold-pyrite veins, grading outward to zinc replacement deposits, to lead-silver, and finally to fluorite. Vein deposits in faults and fissures of Proterozoic granite. Silver-bearing pegmatites in Organ batholith. Mineralization, geochemical analyses, and alteration suggests presence of copper-molybdenum porphyry deposits.	Includes deposits in the Mineral Hill, Gold Camp, Modoc, South Canyon, Texas and Bishop's Cap areas/districts of File and Northrop (1966) due to similar geology by McLemore et al. (1996c).		
Ba, F, limestone, marble, Mn	RGR	Small replacement bodies and veins in Permian Hueco Formation localized by faults.	_		
F, W, Cu, Pb, Zn, Ag, Th, Be	epithermal manganese, RGR, Rio Grande Rift Cu-Ag (U) vein, carbonate- hosted manganese replacement, carbonate- hosted Pb-Zn (Cu, Ag) replacement, travertine	Barite, fluorite and manganese deposits. Trace amounts of silver and galena in barite deposits at Palm Park.	Metals produced 1918–1953. includes Derry district of File and Northrop (1966) because of similar geology and overlapping boundaries.		
Ba, F, Fe, W	RGR, Vein and replacement deposits in Proterozoic rocks, sedimentary iron, talc	Veins filling faults in Cambrian Bliss Formation and Ordovician El Paso and Montoya Groups. Veins and replacement deposits in Lead Camp Limestone. Veins in Proterozoic rocks.	Historic resource of 6,500 short tons talc remaining		
Ag, Au, Ba, F	RGR	Irregular replacement deposit in Silurian Fusselman Dolomite adjacent to a high-angle normal fault.	_		

District Id, District or Prospect Area (highlighted)	County	Major commodity catergory	Year of Discovery	Year of Initial Production-Year of Last Production	Estimated Cumulative Production (all commodities)	Commodities Produced
DIS035, Tonuco Mountain	Doña Ana	metals	1900	1919–1935	\$77,200–386,000	Ba, F, Mn
DIS036, Tortugas Mountain	Doña Ana	metals	1900	1919–1943	\$200,000-1,000,000	F, Mn, Ba
DIS037, Calumet	Eddy	metals	1900s	?	<\$2,000	
DIS038, Carlsbad potash	Eddy, Lea	industrial minerals	1925	1931-present	>\$15,000,000,000	potash, salt
DIS040, Lone Eagle	Eddy	metals	1905	1905–1956	\$8,000	Cu, Ag
DIS041, Red Lake	Eddy	metals	unknown	1900s	\$1,000	Cu, Ag
DIS039, Two Ladies	Eddy	metals	1900s	1900s	\$1,000	РЬ
DIS042, Alum Mountain	Grant	industrial minerals	1893	1900–1945	<\$1,000,000	meerschaum, clay, Au, Ag, alum
DIS044, Black Hawk	Grant	metals	1881	1881–1960	>\$1,000,000	Au, Ag, Cu, Pb, F, W
DIS045, Bound Ranch	Grant	metals	unknown	1900	\$ 32,000-\$162,000	W, F
DIS046, Burro Mountains	Grant	metals	1871, earlier mining by Spanish and Indians	1879-present	>\$2,000,000,000	Au, Ag, Cu, Mo, Pb, Zn, F, W, Mn, Bi, U, turquoise
DIS048, Cap Rock Mountain	Grant, Hidalgo	metals	1917	1917–1959	\$2,000	Mn, F
DIS049, Carpenter	Grant, Sierra	metals	1891	1891–1969	\$1,360,000	Au, Ag, Cu, Pb, Zn
DIS043, Central	Grant	metals	1858	1902–1969	>\$60,000,000	Cu, Pb, Au, Ag, Zn, V, Fe, limestone
DIS050, Chloride Flat	Grant	metals	1870	1873–1946	\$13,000,000	Au, Ag, Cu, Pb, Mn, Fe
DIS051, Copper Flat	Grant	metals	1890	1927–1947	>\$120,000	Cu, Au, Ag, Pb, Zn, Fe, limestone
DIS052, Cora Miller	Grant	metals	1880	1885–1941	<\$10,000	Cu, Au, Ag, Pb
DIS053, Eureka	Grant, Hidalgo	metals	1871	1878–1961	\$1,590,000	Au, Ag, Cu, Pb, W, Zn, As, turquoise

turquoise

Other commodities	Types of Deposits	Description	Comments
U, Fe, travertine	fluorite veins, carbonate- hosted manganese replacement, RGR, travertine	Fluorite veins along faults.	_
travertine	RGR, carbonate-hosted manganese replacement, travertine	Fluorite-calcite veins along faults.	_
Cu, Pb, Zn, Ag, Au	MVT, sedimentary copper	Irregular replacement deposits along the limestone-dolomite interface in algal-reef deposits at or near the contact between the Seven Rivers and Yates Formations.	File and Northrop (1966) recognize a Guadalupe Mountains district in Otero County, but no evidence of mineral deposi in that exact area.
halite, clay	potash, salt	Potash-bearing evaporites occur in Ochoan (Permian) marine rocks in the Delaware Basin. United Salt Corp. acquired a solar evaporation salt plant near Carlsbad in 1962, where salt is harvested on a 2,600 acre salt lake after the sun has evaporated the water from the brine.	112,054,218 short tons potash produced 1951–2014. Estimated potash reserves >55 million short tons. Intercontinental Potash Corp. announced the discovery of the Och Potash Project in Lea County.
U, Au, Fe	sedimentary-copper, MVT, sandstone uranium, sedimentary-copper	Stratabound sedimentary-copper deposits in sandstone along an anticlinal feature within the Permian Yates Formation.	File and Northrop (1966) recognize a Guadalupe Mountains district in Otero County, but no evidence of mineral deposi in that exact area.
Pb, Zn	MVT	Secondary Cu-Pb-Zn mineralization in collapse breccias in the Permian Rustler Formation.	_
Zn, Ag, Fe	MVT	Replacement of carbonate and open-space filling in collapse breccia in brecciated dolomite of the Permian Yates Formation.	_
Cu, Pb, Zn, Ga	volcanic-epithermal, advanced argillic alteration, alunite	Highly altered Oligocene andesite with shows of precious metals associated with acid-sulfate alteration.	An estimated 2 million pounds of meerschaum was shipped from the Meerschaum mine (NMGR0223)
Co, Ni, U, Bi, Mo, Ba, Zn, REE, garnet, Fe, Mn	polymetallic vein, pegmatite, placer tungsten, placergold	Veins filling fissures and faults in Proterozoic quartz-diorite gneiss and granite near the contact with Upper Cretaceous-Tertiary Twin Peaks monzonite-porphyry stock.	_
Au, U, Ba, REE	fluorite veins, Laramide vein	Veins with gold filling faults and fissures in Proterozoic granite.	_
Te, Be, Fe, REE, mica	placer gold, porphyry copper, polymetallic vein, episyenites (metasomatites), epithermal manganese, pegmatite, tungsten veins, volcanic-epithermal vein	Porphyry copper deposit in early Eocene quartz- monzonite porphyry of Tyrone. Polymetallic veins filling fissures and shears in Proterozoic granite adjacent to the Tertiary stock. Minor gold placer deposits. Episyenites contain REE, TH, and U.	In 2015, 84 mill pounds Cu produced and 13 million metric tons leaching reserves of 0.42% Cu at Tyrone (NMGR0084).
Be	epithermal manganese, fluorite veins	Manganese and fluorite veins in volcanic rocks.	_
F, W, Be, Ba, Nb, Ta, U, garnet	carbonate-hosted Pb-Zn, skarn, pegmatite, volcanic- epithermal vein	Veins filling faults in Ordovician Montoya Formation and Silurian Fusselman Dolomite. Some deposits also localized along andesite dikes.	_
W, Mo, Te, Ba, asbestos, U, In	polymetallic vein, placer gold	Veins filling faults and locally replacement deposits in favorable beds at depth. Gold placers.	Includes Fierro Manganese district of File and Northrop (1966).
Zn	carbonate-hosted Ag-Mn	Replacement deposits in Silurian Fusselman Dolomite near the contact with overlying Devonian Percha Shale.	Historically the Chloride Flat district was included as part of the Central district. \$5 million produced 1871 to 1893.
Mn, asbestos	Pb-Zn and Cu skarn, sedimentary	Skarn and replacement deposits in Pennsylvanian Oswaldo Formation adjacent to the lower Tertiary Copper Flat stock.	-
Mn	volcanic-epithermal	Fissure quartz veins in rhyolite ash-flow tuff, associated with Schoolhouse Mountain caldera ring fraction zone.	_
Be, Te, Bi, Mo, Ba, F, U, garnet	polymetallic vein, Pb-Zn and Cu skarn, placer gold, sandstone uranium	Skarn and replacement deposits in limestone of the Cretaceous U-Bar Formation adjacent to a Cretaceous-Tertiary monzonite stock.	_

istrict Id, District r Prospect Area iighlighted)	County	Major commodity catergory	Year of Discovery	Year of Initial Production-Year of Last Production	Estimated Cumulative Production (all commodities)	Commodities Produced	Other commodities	Types of Deposits	Description	Comments
S054, Fierro- mover	Grant	metals	1850	1880–1982	>\$2,000,000,000	Au, Ag, Cu, Pb, Zn, Fe, F, Mn, limestone, garnet	Ge, Be, Bi, Cd, As, Mo, asbestos, U	Pb-Zn and Cu skarn, polymetallic vein, porphyry copper, carbonate-hosted Mn, sedimentary	Skarn deposits chiefly in the Tierra Blanca Member of the Mississippian Lake Valley Limestone and the Pennsylvanian Oswaldo Formation adjacent to granodiorite porphyry of the Paleocene Hanover-Fierro pluton, commonly localized by faults	Historically the Fierro-Hanover district w included as part of the Central district. The Cobre deposit (NMGR0033) contains 16 mill metric tons of mill reserves at 0.53% Cu and 62 mill metric tons of leaching reserves at 0.31% Cu (in 2015).
IS055, Fleming	Grant	metals	1882	1882–1948	\$320,000	Cu, Au, Ag, Pb, Zn, Mn, F	Fe	polymetallic vein, fluorite veins	Irregular oxidized bodies in Cretaceous Beartooth Quartzite. Veins filling fissures in Proterozoic granite.	Historically the Fleming district was included as part of the Central district.
IS056, Georgetown	Grant	metals	1866	1866–1985	\$3,500,000	Ag, Pb, Au, Cu, Zn	Bi, F, Ba, Mn	carbonate-hosted Ag-Mn	Irregular oxidized bodies in Silurian Fusselman Formation localized by contact with overlying Devonian Percha Shale and Paleocene-Eocene granodiorite-porphyry dikes.	_
DIS057, Gila luorspar	Grant	industrial minerals	1880	1880–1979	\$470,000-2,350,000	F	Ba, Au, Ag, Cu, U, Pb, Zn, Mo	volcanic-epithermal, fluorite veins	Miocene fluorite veins in altered andesite and latite with minor amounts of precious metals. Acid-sulfate alteration is older than veins.	_
DIS058, Gold Hill	Grant, Hidalgo	metals	1884	1886–1941	>\$200,000	Au, Ag, Cu, Pb, W, F, Be, REE	U, Th, Ta, Ba, Mn, Nb, Bi	polymetallic vein, placer gold, epithermal Mn, pegmatite	Veins in Proterozoic granite and at the contact of Proterozoic hornblende gneiss with granite. Gold placers along Gold Hill Canyon.	_
DIS059, Lone Aountain	Grant	metals	1871	1871–1950	>\$30,000	Au, Ag, Pb, Mn, Cu, Fe, limestone	U, Bi	carbonate-hosted Ag-Mn, skarn, porphyry copper, sedimentary	Carbonate-hosted deposits filling fissures in Silurian Fusselman Dolomite. Drilling indicates skarn in Paleozoic limestones and porphyry copper deposits at depth.	Historically, the Lone Mountain district w included as part of the Central district.
IS060, Malone	Grant	metals	1884	1884–1961	\$300,000	Cu, Au, Ag, Pb, Zn, F	Bi, perlite, U, Mn	polymetallic vein, placer gold, fluorite veins	Veins filling faults in Proterozoic granite and at the contact of granite and Proterozoic mafic dikes.	_
DIS061, Northern Cooks Range	Grant	metals	unknown	1948–1953	\$630,000-3,150,00	Ag, Pb, F	Zn	carbonate-hosted Pb-Zn, fluorite veins, RGR	Veins in faults and breccia zones in Silurian Fusselman Dolomite near the contact with overlying Devonian Percha Shale. Granodiorite contains disseminated fluorite.	_
IS062, Piños Altos	Grant	metals	1800	1860–1997	>\$11,000,000	Cu, Au, Ag, Pb, Zn, Fe, meerschuam	W, In, Be, Ba, asbestos	Pb-Zn and Cu skarns, polymetallic vein, placer gold	Veins filling fissures in Piños Altos stock, Late Cretaceous diorite porphyries and andesite breccias. Replacement deposits in Pennsylvanian Magdalena Group limestones. Gold placers derived from lodes.	Metals produced 1860–1957. Historically, the Piños Altos district was included as pa of the Central district. Latest production averaged 5.2% Cu, 7.46 oz/ton Ag and 0.017 oz/ton Au. Includes Juniper district File and Northrop (1966).
DIS063, Ricolite	Grant	metals	pre1940	1940s	\$150,000-800,000	Mn, F, ricolite	Fe, U, asbestos, magnesite, serpentine	dimension stone, epithermal manganese, fluorite veins, talc	Ricolite (banded mixture of serpentine, talc, and chlorite) found in Proterozoic granite and metadiabase. Fluorite veins.	_
DIS064, San rancisco	Grant, Catron	metals	1960s	_	\$0	_	Au, Ag, Cu, Mo, Sb, Mn	volcanic-epithermal	Oligocene to Miocene quartz veins. Gold placer deposits produced along San Francisco River in Arizona.	
IS065, Santa Rita	Grant	metals	1800	1801–present	>\$2,000,000,000	Cu, Au, Ag, Mo, Fe, limestone, sulfuric acid	Zn, Pb, Sb, Be, Te(?), U	porphyry copper, Cu skarns	Porphyry copper deposit in early Eocene Santa Rita quartz-monzonite stock. Copper skarns associated with porphyry. Gold and silver as by-product of copper production.	Historically, the Santa Rita district was included as part of the Central district. Largest Cu, Au, and Ag producer in the state. In 2015, 314 mill pounds Cu produced and 93 mill metric tons of mill reserves of 0.56% Cu and 73 mill metric tons leaching reserves of 0.3% Cu at Santa Rita
DIS066, Steeple Rock	Grant	metals	1860	1880–2014	\$10,000,000	Au, Ag, Cu, Pb, Zn, F, Mn	Mo, clay, alunite, U, Be, Ba, Te	volcanic-epithermal, epithermal Mn	Miocene vein deposits filling faults in Oligocene volcanic rocks. Base-metals increase with depth. Acid-sulfate alteration is older than the veins.	Summit mine (NMGR0459) on standby.
DIS067, Telegraph	Grant	metals	1881	1885–1951	\$164,000-800,000	F, Cu, Au, Ag, Pb, Zn, Mn	U, Th, Ba, REE	Vein and replacement deposits in Proterozoic rocks, polymetallic vein, volcanic-epithermal veins, disseminated Y-Zr deposits in alkaline rocks, epithermal manganese, fluorite veins	Veins filling faults and fissures in Proterozoic granite and Cretaceous Beartooth Quartzite.	_

District Id, District or Prospect Area (highlighted)	County	Major commodity catergory	Year of Discovery	Year of Initial Production-Year of Last Production	Estimated Cumulative Production (all commodities)	Commodities Produced
DIS068, White Signal	Grant	metals	1880	1880–1968	\$100,000-230,000	Cu, U, Au, Ag, Pb, Bi, F, Ra, garnet
DIS069, Pastura	Guadalupe	metals	1900	1916–1969	>\$2,750,000	Cu, Ag, Au, Pb
DIS070, Santa Rosa	Guadalupe	industrial minerals	1900s	1930–1939	\$200,000	bituminous sand
DIS071, Bueyeros	Harding	metals	?	—	\$0	_
IS072, Gallegos	Harding	metals	?	_	\$0	_
DIS073, Polita No. 2	Harding	uranium	1950s	1955	\$1,000	U, V
DIS086, Animas	Hidalgo	metals	1880	1940–1949	\$320,000	Cu, Au, Ag, Pb, siliceous flux
DIS085, Antelope Pass	Hidalgo	industrial minerals	1902	1902–2000	>\$200,000	fire clay, Mn
DIS074, Antelope Wells-Dog Mountains	Hidalgo	uranium	1950s	1954	<\$100	Mn, guano
IS075, Apache Io. 2	Hidalgo, Grant	metals	1879	1880–1956	\$107,000	Au, Ag, Cu, Pb, Zn, Bi
DIS076, Big Hatchet Mountains	Hidalgo	metals	1917	1917–1919	\$2,000	Ag, Pb, Zn
DIS077, Brockman	Hidalgo	industrial	early 1900s	early 1900s-1999	\$1,000,000	silica
IS078, Fremont	Hidalgo, Luna	minerals metals	1860	1880–1951	\$17,000	Cu, Pb, Zn, Au, Ag, U, V
DIS079, Gillespie	Hidalgo	metals	1880	1905–1970s	\$100,000	Au, Ag, Cu, Pb, F, Mn
DIS082, Lordsburg	Hidalgo	metals	1854	1870–1999	>\$60,000,000	Cu, Pb, Zn, Au, Ag, F, perlite, pumice, silica flux
DIS266, Lordsburg Mesa	Hidalgo, Grant	uranium	1985	_	\$0	_
DIS083, McGhee Peak	Hidalgo	metals	1894	1894–1956	<\$1,500,000	Cu, Pb, Zn, Au, Ag
DIS084, Muir	Hidalgo	metals	?	1940s-1952	\$90,000-\$400,000	F, Ag,
DIS080, San Simon	Hidalgo	metals	1875	1897–1955	\$1,950,000	Cu, Pb, Zn, Au, Ag, W, Sb, Mn
DIS081, Steins Pass	Hidalgo	metals	1875	1875–1953	\$500,000	Cu, Au, Ag, Pb, Zn, Mn

Other commodities	Types of Deposits	Description
Th, Zn, Nb, Ta, turquoise, Be, REE, Ba, mica, Te	polymetallic vein, placer gold, pegmatites, episyenites (metasomatites) porphyry copper	Veins filling faults and fissures in Prote granite and along the contact between and early Tertiary rhyolite dikes.
U	sedimentary-copper	Stratabound sedimentary-copper depo sandstones of Triassic Santa Rosa Forr and Permian Grayburg–Queen Format
U	sandstone uranium, sedimentary	Bitumin (asphalt) and uranium in sanc
Au, U	volcanic-epithermal, sandstone uranium	Gold assays reported in quartz stringer basalt north and west of Bueyeros.
Cu, Au, Ag	sedimentary-copper, placer gold	Gold placers reported in gravels of Ute Stratabound sedimentary-copper depo reported in Triassic rocks.
_	sedimentary-uranium	Uranium in Morrison Formation sand
F, Mn, fire clay	carbonate-hosted Pb-Zn, epithermal Mn, volcanic- epithermal	Replacement deposits in Pennsylvanian Horquilla Limestone localized by mino
W, F, Au	sedimentary, hydrothermal clay, volcanic-epithermal vein	Fire clay mined 1902–2000 for use in from Paleozoic shale. Minor fluorite at manganese veins in andesite.
U	epithermal Mn, guano, travertine, volcanic- epithermal vein, volcanogenic uranium	Epithermal veins, travertine, and cave of guano are in the Alamo Hueco, Wh Dog Mountains.
W, Ge, Be, Mo, F	carbonate-hosted Pb-Zn, skarn, volcanic- epithermal	Oligocene skarn, carbonate-hosted rep and polymetallic vein deposits in limes adjacent to Oligocene monzonite porp Oligocene sulfide vein deposits filling f Tertiary volcanic rocks.
Cu	carbonate-hosted Pb-Zn	Small replacement bodies in along fau Pennsylvanian-Permian Horquilla Lim
_	sedimentary	Silica sand from the Mojado Formatio smelter flux.
Bi, F, Ba, Mn	volcanic-epithermal vein, carbonate-hosted Pb-Zn	Veins filling faults in limestone and Cr Howell's Ridge Formation. Veins alon Tertiary intrusive rocks.
W	volcanic-epithermal veins	Veins filling fissures in Oligocene Oak Tuff and Pennsylvanian-Permian Horg Limestone.
Ge, Be, Mo, Ba, Te, asbestos, Mn	polymetallic vein, placer gold, porphyry copper	Veins filling faults and in the contact z between Late Cretaceous andesite flow granodiorite-porphyry intrusive.
U	surficial uranium	Geophysical and geochemical anomali indicate a chemical trap for surficial un
Te, Mo	carbonate-hosted Pb-Zn (Cu, Ag) replacement, copper-lead-zinc skarn, porphyry copper	Replacement and skarn deposits in lim adjacent to dikes and sills of Oligocen- rocks. Minor veins in Cretaceous-Terti volcanic rocks. Porphyry copper depo subsurface.
Pb, Cu, Au, Sb, Mn, clay, perlite	epithermal Mn, fluorite veins, volcanic-epithermal	Volcanic-epithermal veins in Tertiary a with minor gold and silver. Fire clay an present.
Bi, Be, F, U, REE	carbonate-hosted Pb-Zn (Cu, Ag) replacement, copper-lead-zinc skarn, fluorite veins, tungsten skarns, pegmatite	Veins and replacement deposits in lime adjacent to Oligocene quartz monzoni
Fe	epithermal manganese, volcanic-epithermal vein	Veins filling faults and fissures in Oligovolcanic rocks.

Comm	ents
------	------

oterozoic een granite	Gold placers found in T20S, R14-16W. District includes Gold Lake copper- molybdenum ±gold) porphyry deposit (NMGR0478).
posits in ormation nations.	_
andstone.	_
gers in	No production. Included as a district by McLemore and Chenoweth (1989).
Ute Creek. posits	No production. Included as a district by North and McLemore (1986).
ndstone.	_
iian-Permian inor faults.	_
in smelters e and	\$150,000-\$200,000 produced 1902-1965.
ve deposits Vhite, and	Year of discovery prior to 1954.
replacement nestones orphyry. g faults in	_
aults the imestone.	Indicated resource of 4,500 tons of 3.2% Pb, 2.2% Zn, and 0.4 oz/ton Ag.
tion for	_
Cretaceous long faults in	_
ak Creek orquilla	_
t zone ows and	_
alies I uranium.	No production. Included as a district by McLemore and Chenoweth (1989).
limestone ene felsic ertiary eposit in the	_
y andesite and perlite	_
	_

Disklikk, sylvarineHidilgsmetalikJK71D/2-1977S15,000 $A_{a}, A_{a}, C, n, P_{b}$ $A_{a}, N^{a}, C^{b}, P_{b}$ $Z_{a}, E, E, Tefurther controlsthe dynamic frameware andM_{a} for controls in Genession 100, Genession 100,$												
Norm Number of the state of t	r Prospect Area	County	commodity		Production-Year of	Cumulative Production				Types of Deposits	Description	Comments
$\Lambda \cdot \nabla$ $\Lambda_{c} \nabla$ $\Lambda_{c} \nabla$ $\Lambda_{c} \nabla$ $\Gamma_{c} \Lambda_{c} \Lambda_{c} \Lambda_{c}$ $I=make disting stars of legen are \Lambda_{c} constrained stars in stepses in factors and stars in stepses in stepses in factors and stars in stepses in stepse in stepse$	DIS087, Silver Tip	Hidalgo	metals	1930	—	\$0	_			volcanic-epithermal vein	rhyolite dikes within ring fracture zone of	No production. Exploration drilling 1970s. Included as a district by Nor McLemore (1986).
minutesweak of the colspan="4" statement is weak of the colspan="4" stat	DIS088, Sylvanite	Hidalgo	metals	1871	1902–1957	\$315,000		F	Be, Mo, Bi, Ba,		Formation adjacent to Cretaceous-Tertiary quartz monzonite. Veins filling faults in monzonite and along the contacts of Cretaceous-Tertiary dikes and their host rocks.	_
Matrix B2007, Error D8007, Carline D8007, Sale D8007, Sale D8007, Sale D8007, SaleMark D90-1910Junda D90-1910Junda Sale D90-1910Junda Sale D90-1910Junda Sale D90-1910Junda Sale D90-1910Junda Sale D90-1910Junda 	DIS089, Ancho	Lincoln		1900	1902–1922	\$10,000	gypsum, clay	-	_	sedimentary	Bedded gypsum and clay in Artesia Group.	Brick plant operated in 1902–1922.
$ \begin{aligned} & A = A = A \\ A = A = A \\ A = A = A \\ A = A =$		Lincoln	metals	1911	1960s–2000	\$500,000	Fe, U, Mn, coal	A	Ag, Be, asbestos,	GPM	skarn deposits in Permian sedimentary rocks	_
Water Large Targe Jakes of Jack Provise Vision Portugina Vision Po	DIS090, Estey	Lincoln	metals	1900	1900–1910	\$10,000	Cu, Ag	τ	J	sedimentary-copper	arkoses and limestones of the Permian Abo	_
PbU, Temeansame to symmetables perplyses. Summetables pe	· ·		metals	1881	1909–1955	\$211,000-311,000					Permian Yeso Formation and Tertiary trachyte porphyry and syenodiorite. Stratabound sedimentary-copper deposits in Permian Yeso Formation. iron skarn deposits in Permian sedimentary rocks adjacent to Tertiary	_
$ \begin{array}{c c c c c c c c c c c c c c c c c c c $	DIS093, Jicarilla	Lincoln	metals	1850	1850–1957	\$165,000				GPM, placer gold	monzonite to syenogabbro porphyry. Skarn deposits in limestone beds of the Permian San Andres Formation adjacent to Oligocene	_
Zn molybdenum (rungsten) Seare even, gold-bearing breecia pies, and Brana volcanic and intrusive roots. S20,000 piece gold by 1910. DIS096, Schelerville Lincoln metals late 1800s ? \$10,000 Au, Ag, Ca, Pb - GPM Seare even, gold-bearing breecia pies, and Brana volcanic and intrusive roots. S20,000 piecer gold by 1910. DIS096, Schelerville Lincoln metals 1900 1915-1999 \$24,000 Fe - GPM Fron skarn deposits in Permian sedimentary rocks adjuent to Friary intrusions. PGF reported but not confirmed (Me et al., 1959) DIS099, White Oaks Lincoln metals 1850 1850-1953 \$3,100,000 Au, Ag, Ca, Pb, W, Fe Te, U, asbestos GPM Interalization filling faults and breecks and Cretarcous Meaverele Group. Minor placer deposits. - - DIS100, Black Mountain- Biobe Hills Luna industrial minerals ? 1,000 spart, quartz - ipreous Scoria and black cinder is reported at Black No production. DIS100, Black Mountain- Biobe Hills Luna industrial minerals ? - Spi.000 agatr, quartz - ipreous Scoria and black cinder is reported at Black No production.	DIS094, Macho	Lincoln	metals	1930s	1930s	\$1,000	Fe				Iron in sedimentary rocks and skarns.	_
Discovery Lincoln metals 1900 1915-1999 \$24,000 Fe GPM Free costs and Tertiary diorite and syenine divers FeE reported but not confirmed (Me et al., 1989) DIS099, White Oaks Lincoln metals 1850 1850-1953 \$3,100,000 An, Ag, Cu, Pb, W, Fe Te, U, asbestos GPM, placer gold Immeralization filling intrasions. PGE reported but not confirmed (Me et al., 1989) DIS100, Black Luna industrial ? ? \$1,000 scoria, basalt igneous Scoria and black cinder is reported at Black No production. DIS101, Burdick- Luna industrial 1950s 1950spresent \$50,000 agate, quartz igneous Carbonate-hosted and skard deposits in fermiary diorite and specific divers. No production. DIS101, Burdick- Luna industrial 1950s 1950spresent \$50,000 agate, quartz igneous Carbonate-hosted and skard deposits in fermiary diorite and specific divers. No production. DIS102, Carnel Luna metals 1890s 1980s-1948 \$1,000 Cu, Pb, Ag, An, agate, geodes, U volcanic-epithermal veins. Carbonate-hosted and s	DIS095, Nogal-Bonito	Lincoln	metals	1865	1865–1965	\$300,000		Ν	Mo, Te		fissure veins, gold-bearing breccia pipes, and porphyry molybdenum-copper deposits in Sierra	\$250,000 placer gold by 1910.
DISO9, Whire Oaks Lincoln metals 1850 1850–1953 $33,10,000$ Au, Ag, Cu, Pb, W, Fe DISO0, Black Luna midustrial ? ? 1000 3	DIS096, Schelerville	Lincoln	metals	late 1800s	?	\$10,000	Au, Ag, Cu, Pb	-	_	GPM	volcanic rocks and Tertiary diorite and syenite	_
W, Fe W, Fe W, Fe W, Fe W, Fe Object the design of	DIS098, Tecolote Iron	Lincoln	metals	1900	1915–1999	\$24,000	Fe	-	_	GPM		PGE reported but not confirmed (Mcl et al., 1989)
Mountain minerals Mountain.	DIS099, White Oaks	Lincoln	metals	1850	1850–1953	\$3,100,000		T	Γe, U, asbestos	GPM, placer gold	Oligocene monzonite, monzonite porphyry, lamprophyre dikes, and volcanic rocks and Cretaceous Mesaverde Group. Minor placer	_
Bisbee Hills minerals Refu Auge Bisbee Hills No production. DIS102, Camel Mountain-Eagle Nest Luna , Doña Ana metals ? - \$0 - Au, Ag, Pb, Zn, F, Mn volcanic-epithermal veins, carbonate-hosted Ag-Mn, corport-lead-zinc skarn Carbonate-hosted and skarn deposits in Cretaceous limestone near Tertiary intrusions. No production. DIS103, Carrizalillo Luna metals 1890s 1980s–1948 \$1,000 Cu, Pb, Ag, Au, agate, geodes, U Mn, W, Zn, Mo, perlite volcanic-epithermal, RGR, carbonate-hosted Pb-Zn, carbonate-hosted Ag-Mn, copper-lead-zinc skarn Veins filling faults related to rhyolite doming, andesite. - DIS104, Cooks Range Luna metals ? ? \$1,000 Mn F epithermal manganese Epithermal manganese vein deposits occur -		Luna		?	?	\$1,000	scoria, basalt	-	_	igneous		No production.
Mountain-Eagle Nest Ana Mountain-Eagle Nest Ana DIS103, Carrizalillo Luna metals 1890s 1980s-1948 \$1,000 Cu, Pb, Ag, Au, agate, geodes, U Mn, W, Zn, Mo, perlite opper-lead-zinc skarn Veins filling faults related to rhyolite doming Some veins localized by rhyolite dikes cutting and seite. DIS104, Cooks Range Luna metals ? \$1,000 Mn Mn F epithermal manganese Epithermal manganese veintermal manganese Veins filling faults operated to rhyolite diposits occur		Luna		1950s	1950s-present	\$50,000	agate, quartz	-	_	igneous	Veins of agate and quartz crystals are found in rhyolitic ash-fall tuff and tuffaceous sandstone	_
agate, geodes, U perlite carbonate-hosted Pb-Zn Some veins localized by rhyolite dikes cutting (Cu, Ag) replacement, gems, andesite. igneous, sedimentary DIS104, Cooks Range Luna metals ? ? \$1,000 Mn F epithermal manganese Epithermal manganese vein deposits occur —		· · ·	metals	?	_	\$0				carbonate-hosted Pb-Zn, carbonate-hosted Ag-Mn,		No production.
	DIS103, Carrizalillo	Luna	metals	1890s	1980s–1948	\$1,000				carbonate-hosted Pb-Zn (Cu, Ag) replacement, gems,	Some veins localized by rhyolite dikes cutting	_
		Luna	metals	?	?	\$1,000	Mn	F	7	epithermal manganese		_

District Id, District or Prospect Area (highlighted)	County	Major commodity catergory	Year of Discovery	Year of Initial Production-Year of Last Production	Estimated Cumulative Production (all commodities)	Commodities Produced	Other commodities	Types of Deposits	Description	Comments
DIS105, Cooks Peak	Luna	metals	1876	1876–1965	\$4,200,000	Cu, Au, Ag, Pb, Zn, F, Mn	U, Ba, Fe, asbestos	carbonate-hosted Pb-Zn, carbonate-hosted Mn, epithermal manganese, fluorite veins, polymetallic vein	Replacement deposits in Silurian Fusselman Dolomite localized near the contact of Devonian Percha Shale adjacent to the Cooke's Peak granodiorite stock.	_
DIS253, Deming	Luna	metals	?	_	unknown production amount	Mn, clay (bricks)	stone	sedimentary, mills	A small quantity of bricks were made from clay deposits in Deming prior to 1937. Adobe bricks also were produced. Three mills have operated in Deming. Manganese stockpile.	_
DIS106, Florida Mountains	Luna	metals	1876	1880–1965	\$107,000	Cu, Pb, Zn, Au, Ag, Mn, F, agate, Zn	Ba, Ge, Fe, REE, dolomite	fluorite veins, epithermal manganese, carbonate- hosted Pb-Zn (Cu, Ag) replacement, carbonate-hosted Mn, volcanic-epithermal vein, disseminated Y-Zr deposits in alkaline rocks, RGR, sedimentary	Veins filling faults in Rubio Peak Formation, Silurian Fusselman Dolomite, and Proterozoic hornfels and quartz syenite.	American Magnesium LLC is exploring for high magnesium dolomite.
DIS107, Fluorite Ridge	Luna	industrial minerals	1907	1909–1954	\$930,000–4,650,000	F, Mn, agate	Ва	RGR, epithermal Mn, fluorite veins, sedimentary, travertine	Most of the fluorite veins and fissures occur along faults and fractures; the largest veins occur at intersections of fault and fracture zones.	Ten mines and prospects have produced 87,533 short tons of fluorspar, with 76,000 short tons derived from the Greenleaf and Sadler mines
DIS108, Little Florida Mountains	Luna	metals	1915	1918–1951	\$210,000-780,000	Ba, F, Mn, agate, geodes, clay		RGR, epithermal Mn, fluorite veins, igneous, volcanic-epithermal vein	Epithermal fluorite and manganese veins along faults in fanglomerate and Tertiary volcanic rocks	_
DIS109, Old Hadley	Luna	metals	1880	1880–1929	\$10,000	Cu, Pb, Zn, Au, Ag	Te, Ba, alunite, Ga	volcanic-epithermal, advanced argillic alteration, alunite	Veins filling fissures paralleling faults in Eocene- Oligocene Macho pyroxene andesite	_
DIS110, Red Mountain	Luna	industrial minerals	_	_	\$0	_	Mn, crushed stone	igneous	Epithermal manganese, crushed rock	No production, new prospect area
DIS111, Snake Hills	Luna	industrial minerals	_	_	\$0	_	Au, jasperoid	carbonate-hosted Pb-Zn (Cu, Ag) replacement	Mineralized jasperoids	No production, new prospect area
DIS112, Taylor Mountain	Luna	industrial minerals	1979	1979–2000	\$185,000	Fire clay, stone	_	clay, igneous	Clay is quarried at Lucretia quarry (NMLU0375).	_
DIS113, Tres Hermanas	Luna	metals	1881	1885–1957	\$600,000	Cu, Pb, Zn, Au, Ag, Mn	U, W, Ge, Be, F, Fe, travertine, garnet	copper-lead-zinc skarn, polymetallic vein, carbonate-hosted Pb-Zn (Cu, Ag) replacement, travertine	Replacement and skarn deposits in Mississippian Escabrosa Limestone and Lower Pennsylvanian limestone adjacent to Tres Hermanas quartz-monzonite stock.	_
DIS114, Victorio	Luna	metals	1870s	1880–1959	\$2,330,700	Cu, Pb, Zn, Au, Ag, W	Be, U, Fe, F, Mo, asbestos, As	carbonate-hosted Pb-Zn (Cu, Ag) replacement, W-Be contact-metasomatic deposits, porphyry Mo-W (?), polymetallic vein	Replacement and vein deposits localized by faults in Silurian Fusselman Dolomite. Gulf Mineral Resources, Inc. delineated a stratiform Mo-W-Be deposit.	Measured and indicated resources (NI43- 101) are estimated as 39,400,550 short ton of 0.11% Mo and 0.11% W (for 2014)
DIS115, Ambrosia Lake subdistrict (Grants district)	McKinley	uranium	1950	1951-2002	\$4,000,000,000	U, V, Mo	Se	sandstone uranium, limestone uranium, uraniferous collapse-breccia pipe	Sandstone uranium deposits in Jurassic Morrison Formation. Limestone uranium deposits in Todilto Formation. Small breccia pipes.	A subdistrict of the Grants uranium region.
DIS116, Chaco Canyon subdistrict (Grants district)	McKinley, San Juan	uranium	1960s	_	\$0	_	U, V, Mo, Se	sandstone uranium	Sandstone uranium deposits in Jurassic Morrison Formation.	No production, a subdistrict of the Grants uranium region, exploration drilling in the 1970s. Included as a district by McLemore and Chenoweth (1989).
DIS117, Church Rock-Crownpoint subdistrict (Grants district)	McKinley	uranium	1951	1952–1986	\$400,000,000	U, V, Mo	Se, REE, Ti, Nb, Zr	sandstone uranium, limestone uranium, beach placer	Sandstone uranium deposits in Jurassic Morrison and Dakota Formations. Cretaceous beach placer sandstone deposits. Limestone uranium deposits in Todilto Formation.	A subdistrict of the Grants uranium region this name is used by industry.
DIS120, Nose Rock subdistrict (Grants district)	McKinley	uranium	1960s	_	\$0	_	U, V, Mo, Se	sandstone uranium	Sandstone uranium deposits in Jurassic Morrison Formation.	No production, a subdistrict of the Grants uranium region, exploration drilling in the 1970s. Included as a district by McLemore and Chenoweth (1989).
DIS122, Smith Lake subditrict (Grants district)	McKinley	uranium	1951	1951–1985	\$300,000,000	U, V, Mo	Se	sandstone uranium, limestone uranium	Sandstone uranium deposits in Jurassic Morrison Formation. Limestone uranium deposits in Todilto Formation.	A subdistrict of the Grants uranium region

District Id, District or Prospect Area (highlighted)	County	Major commodity catergory	Year of Discovery	Year of Initial Production-Year of Last Production	Estimated Cumulative Production (all commodities)	Commodities Produced	Other commodities	Types of Deposits	Description
DIS123, Twin Buttes	McKinley	industrial minerals	1900s	present	\$10,000	basalt, scoria		igneous, scoria	Scoria and basalt
DIS125, Coyote Creek	Mora	metals	1847	1917–1956	\$1,000-2,000	Cu, Ag, U, Pb, mica	Se	sedimentary-copper, pegmatite, sandstone uranium, Vein and replacement deposits in Proterozoic rocks	Stratabound sedii in arkoses and sh Permian Sangre d
DIS126, Mora	Mora	metals	1870	_	\$1,000	Au	Cu, mica, REE, mica	Vein and replacement deposits in Proterozoic rocks, placer gold, pegmatite	Gold in quartz len metasediments. G Pegmatites.
DIS127, Bent	Otero	metals	1900	1905–1957	\$60,000	Ag, Cu	U, Mo	sedimentary-copper, Rio Grande Rift copper-silver (uranium) vein	Copper-silver veir Proterozoic diorit Formation. Strata deposits in sandst Formation.
DIS128, Cornudas Mountains	Otero	metals	3	1990s	<\$100	nephline syenite	Ag, Be, Au, U, REE, Th, Nb, Zr, zeolites	GPM, igneous	Fracture-filling we alkalic intrusions Mountain nephel for use as a const flatware and for
DIS255, Hueco Mountains	Otero	metals	1950	_	\$1,000	limestone	Cu, Ag, Zn, Au, REE, Be	GPM skarn, sedimentary	Small, discontinu are low in precio
DIS129, Orogrande	Otero	metals	1879	1879–1966	>\$2,000,000	Au, Ag, Cu, Pb, W, Fe, turquoise	Mo, Zn, U, Te, asbestos, garnet, Mn	Great Plains margin- iron skarn, Great Plains margin-skarn, placer gold, porphyry copper	Skarn deposits in adjacent to monz Gold placers deri
DIS130, Pajarito	Otero	metals	1900s	1952	\$100	Fe	REE, Y, Zr, F	Disseminated Y-Zr deposits in alkaline rocks, REE-Th-U veins, replacement iron	Eudialyte, with F at Parajito Mour throughout syen granite.
DIS131, Sacramento	Otero	metals	1900	1900–1962	\$100,000	Cu, Pb, Au, Ag, Zn, limestone	U, PGE	sedimentary-copper, Vein and replacement deposits in Proterozoic rocks, carbonate-hosted Ag-Mn, syenite/gabbro-hosted Cu- Ag-PGE	Copper and lead in sandstones of general, the copp lead ores little co rocks. Minor car
DIS132, Three Rivers	Otero	metals	1911	1943	\$160	Fe	Ba, Cu, Ag, Pb, Zn, REE	replacement iron, volcanic- epithermal vein, GPM	Replacement iro Limestone. Smal volcanic rocks.
DIS133, Tularosa	Otero	metals	1904	1906–1957	\$1,000	Cu, Ag, Pb	U, Fe, Mo	sedimentary-copper, replacement iron	Stratabound sedi Permian Abo Fo
DIS134, White Sands	Otero, Doña Ana	industrial minerals	1900s	1900s-1997	>\$100,000	gypsum, salt	sodium sulfate, borax	gypsum, salt	Approximately 4 pure gypsum is for National Monum Alkali Flats and 1
DIS135, Logan	Quay	metals	1950s	_	\$0	_	Cu, Ag, U, Au	sedimentary-copper, sandstone uranium	Stratabound sedi shaly sandstone o
DIS136, San Jon	Quay	metals	1950s	1954–1956	\$1,000	U, V	Cu, Ag, Ba	sedimentary-copper, sandstone uranium	Argentiferous cha stratabound sedin Triassic Chinle Fo
DIS270, Tucumcari	Quay	uranium	1972	_	\$0	_	U, V	sandstone uranium	Uranium in Mor
DIS137, Abiquiu	Rio Arriba	metals	1859	1954	\$1,000	U, V	Cu, Ag, Au	sedimentary-copper, sandstone uranium, limestone uranium, placer gold	Stratabound sedi conglomerate an the Triassic Chin
DIS275, Apache Mesa	Rio Arriba	industrial minerals	1956	_	\$0	_	REE, U, Th, Ti	beach placer	Beach placer san
									o 11.11

U, V

limestone uranium

Formation.

_

DIS138, Box Canyon Rio Arriba

1950s

uranium

1955

\$2,000

Scoria and basalt found in volcanic rocks	_
Stratabound sedimentary-copper deposits in arkoses and shales of the Pennsylvanian- Permian Sangre de Cristo Formation.	_
Gold in quartz lenses and veins in Proterozoic metasediments. Gold placers derived from lodes. Pegmatites.	_
Copper-silver veins and replacements in Proterozoic diorite and Cambrian Bliss Formation. Stratabound sedimentary-copper deposits in sandstones of the Permian Abo Formation.	_
Fracture-filling veins in Tertiary mafic dikes and alkalic intrusions. The outer zone of the Wind Mountain nepheline syenite was examined for use as a constituent in glass, ceramics, and flatware and for use as an abrasive.	Test shipment of nepheline syenite in mid 1990s by Addwest Minerals Inc.
Small, discontinuous skarns and jasperoids that are low in precious and base metals content.	_
Skarn deposits in Pennsylvanian formations adjacent to monzonite–quartz-monzonite stock. Gold placers derived from lode deposits.	259,000 tons Fe ore produced 1878–1966. ~198,000 tons Fe ore produced from rock piles in 2012.
Eudialyte, with REE, is the major ore mineral at Parajito Mountain and is disseminated throughout syenite, quartz syenite, and alkali granite.	Historic resource of 2.7 million short tons grading 0.18% Y2O3 and 1.2% ZrO2 was reported during exploration in 1980s. Additional drilling in 2014.
Copper and lead deposits with minor silver in sandstones of Permian Abo Formation. In general, the copper ores contain little lead, the lead ores little copper. Veins in Proterozoic rocks. Minor carbonate-hosted Ag-Mn deposits.	_
Replacement iron deposits in San Andres Limestone. Small volcanic–epithermal veins in volcanic rocks.	_
Stratabound sedimentary-copper deposits in Permian Abo Formation.	-
Approximately 4.5 billion short tons of 96% pure gypsum is found in the White Sands National Monument. Sodium sulfate is found at Alkali Flats and Lake Lucero.	_
Stratabound sedimentary-copper deposits in shaly sandstone of Triassic Chinle Formation.	No production. Prospect area by File and Northrop (1966).
Argentiferous chalcocite nodules and stratabound sedimentary-copper deposits in Triassic Chinle Formation.	Prospect area by File and Northrop (1966).
Uranium in Morrison Formation.	No production. Included as a district by McLemore and Chenoweth (1989).
Stratabound sedimentary-copper deposits in conglomerate and conglomeratic sandstone of the Triassic Chinle Formation.	Probable early Spanish mining, discovered by J.S. Newberry of the Malcomb expedition
Beach placer sandstone deposits.	_
Small limestone uranium deposit in Todilto Formation.	-

District Id, District or Prospect Area (highlighted)	County	Major commodity catergory	Year of Discovery	Year of Initial Production-Year of Last Production	Estimated Cumulative Production (all commodities)	Commodities Produced	Other commodities	Types of Deposits	Description
DIS139, Bromide No. 2	Rio Arriba	metals	1881	1881–1940	\$50,000	Au, Ag, Cu, U	Fe, REE, Th, F, Ba, Mo, Ni, Mn	vein and replacement deposits in Proterozoic rocks, Proterozoic iron formation, REE-Th-U veins, VMS(?)	Veins in Prote series. Bandec VMS deposits
DIS140, Chama Canyon	Rio Arriba	metals	1911	—	\$0	—	Cu, U, Ag	sedimentary-copper	Stratabound s silver in Perm
DIS149, Chama Placers	Rio Arriba	metals	1848	1848–1938?	<\$35,000	Au	_	placer gold	Gold placers sand and grav near the inter Abiquiu.
DIS141, Coyote	Rio Arriba, Sandoval	metals	1911	1956–1957	\$4,000	Ag, Cu, U, Pb	_	limestone uranium, sandstone uranium, sedimentary-copper	Stratabound s sandstones of
DIS142, Cruces Basin	Rio Arriba	metals	1900s	_	\$0	_	Ag, Mn, Cu, Be	volcanic-epithermal vein	Silver associat manganese (0 faults in the T underlying Pr
DIS268. Eastern San Juan Basin	Rio Arriba, Sandoval	uranium	1957	_	\$0	_	U, V	sandstone uranium	Sandstone ura Formation.
DIS143, El Rito	Rio Arriba	metals	1933	1933	\$1,000	Au	F	placer gold, fluorite veins	Gold placers i Rito Creek ar
DIS144, Gallina	Rio Arriba, Sandoval	metals	1900s	1908–1956	\$1,000-2,000	U, V, Cu, Ag, Pb, F	Mn	sandstone uranium, sedimentary, sedimentary- copper	Small copper sandstones an correlative Cu
DIS145, Hopewell	Rio Arriba	metals	1880	1881–1940	\$400,000	Au, Ag, Cu, Pb	Zn, Fe, REE, Mn	Vein and replacement deposits in Proterozoic rocks, placer gold, Proterozoic iron formation	Veins in Prote series. Bandec placer deposit Possible VMS
DIS147, Ojo Caliente No. 1	Rio Arriba	industrial minerals	1900s	1940s–1965	\$5,000	mica	Bi, Nb, REE, garnet	pegmatite, placers	Mica has been
DIS148, Petaca	Rio Arriba	industrial minerals	1870	1870–1965	\$900,000	mica, Nb, Ta, Be, quartz, feldspar, kyanite, REE, U	Sn, Th, Cu, Bi, F, Mo, REE, asbestos, pyrophyllite,	pegmatite, kyanite, sandstone uranium, Vein and replacement deposits in Proterozoic rocks	Mica, feldspa commodities pegmatites.
DIS151, Boyd	San Juan	uranium	1950s	1955	\$1,000	U, V	garnet	sandstone uranium	Uranium in K
DIS152, Carrizo Mountains	San Juan	uranium	1920s	1948–1967	\$4,000,000	U, V	_	sandstone uranium	Uranium depo Morrison For
DIS153, Chuska Mountains	San Juan	uranium	1950s	1952–1982	\$8,000,000	U, V	Ti, REE, Th, Y, Zr, Fe	sandstone uranium, limestone uranium, beach placer	Uranium depe Members of M
DIS154, Farmington	San Juan	uranium	1950s	1954	\$1,000	U, V	REE, Ti, Th, Fe, Nb, Zr	beach placer, sandstone uranium	Beach placer s
DIS159, Toadlena area	San Juan	uranium	1950s	_	\$0	_	U, V, Ti, REE, Th, Zr, Nb, coal	beach placer, sandstone uranium	Beach placer s
DIS160, Tocito Dome area	San Juan	uranium	1960s	_	\$0	_	U, V	sandstone uranium	Uranium depo
DIS161, El Porvenir	San Miguel	metals	1916	1916	\$1,000	Mo, U, mica	Cu, Ag, Au, Th, F, W, Bi, Ta, Nb, mica, BEE_asbestos	sedimentary-copper, pegmatite, Vein and replacement deposits in Proterozoic rocks	Veins filling fi granite. Strata deposits in Pe Cristo Forma

REE, asbestos, in Proterozoic rocks,

sandstone uranium

Be

Veins in Proterozoic Moppin metavolcanic series. Banded iron formation present. Possible VMS deposits (Robertson et al., 1986).	Once part of the larger Headstone district, which included the Bromide No. 2 and the Hopewell districts (Lindgren et al., 1910).
Stratabound sedimentary-copper deposits with silver in Permian Cutler Formation.	No production. Included as a district by McLemore and Chenoweth (1989).
Gold placers were found prior to 1848 in the sand and gravel deposits of the Chama River near the intersection of Canones Creek west of Abiquiu.	_
Stratabound sedimentary-copper deposits in sandstones of the Permian Cutler Formation.	_
Silver associated with small deposits of manganese (0.14–6% Mn) along fractures and faults in the Tertiary Conejos quartz latite and underlying Proterozoic gneiss and pegmatites.	no production, extends into Colorado
Sandstone uranium occurrences in San Jose Formation.	no production, exploration drilling in the 1970s, Included as a district by McLemore and Chenoweth (1989).
Gold placers in sand and gravel deposits in El Rito Creek and Arroyo Seco.	_
Small copper orebodies are found in fluvial sandstones and adjacent units in the Abo and correlative Cutler Formations.	_
Veins in Proterozoic Moppin metavolcanic series. Banded iron formation present. Gold placer deposits in gravels of Placer Creek. Possible VMS deposits (Robertson et al., 1986).	Once part of the larger Headstone district, which included the Bromide No. 2 and the Hopewell districts (Lindgren et al., 1910).
Mica has been produced from zoned pegmatites	_
Mica, feldspar, beryl, uranium, and other commodities have been produced from zoned pegmatites.	_
Uranium in Kirkland calcareous sandstone.	_
Uranium deposit in Salt Wash Member of Morrison Formation.	A subdistrict of the Shiprock uranium district.
Uranium deposit in Salt Wash and Recapture Members of Morrison Formation.	A subdistrict of the Shiprock uranium district. Historic resource at Sanostee (NMSJ0088) reported as 700,000 metric tons titanium.
Beach placer sandstone deposits.	_
Beach placer sandstone deposits.	No production, a subdistrict of the Shiprock uranium district, exploration drilling in the 1970s, Included as a district by McLemore and Chenoweth (1989).
Uranium deposits in Morrison Formation.	No production, a subdistrict of the Shiprock uranium district, exploration drilling in the 1970s, Included as a district by McLemore and Chenoweth (1989).
Veins filling fissures in Proterozoic pegmatitic granite. Stratabound sedimentary-copper deposits in Pennsylvanian-Permian Sangre de Cristo Formation.	-

District Id, District or Prospect Area (highlighted)	County	Major commodity catergory	Year of Discovery	Year of Initial Production-Year of Last Production	Estimated Cumulative Production (all commodities)	Commodities Produced	Other commod
DIS162, Elk Mountain	San Miguel	industrial minerals	1936	1940	\$10,000	Mica, Ta, REE, U	Ag, Pb, Nb, Th, E asbestos, garnet
DIS163, Las Vegas	San Miguel	industrial minerals	1883	1907	\$100,000	limestone, brick clay	Au, Cu, U
DIS164, Rociada	San Miguel, Mora	industrial minerals	1900	1945–1946	\$1,000	mica, Li, REE, Ta	Cu, Pb, A Au, Zn, U Mo, Be, asbestos
DIS165, Sabinoso	San Miguel	metals	1950s	1956	\$1,000	U, V	Cu, Ag
DIS166, Tecolote	San Miguel	metals	1879	1900–1955	\$25,000	Cu, Pb, Be, Ta, REE, Nb, Fe	U, V, mics feldspar, REE, Th,
DIS167, Willow Creek	San Miguel	metals	1883	1927–1944	\$40,000,000	Cu, Pb, Zn, Au, Ag	asbestos,
DIS168, Cochiti	Sandoval	metals	1880	1893–1963	\$1,400,000	Ag, Au, Cu, Pb	U, Te, Fe, perlite, M
DIS169, Collins- Warm Springs	Sandoval	uranium	1950s	1957–1959	\$10,000	U, V	—
DIS170, Cuba Manganese	Sandoval	metals	1926	1942–1959	\$250,000	Mn	U
DIS267, Dennison Bunn	Sandoval	uranium	1979	_	\$0	_	U, V
DIS273, Hagan Basin	Sandoval	uranium	1970	_	\$0		U, V, Se, 1
DIS172, Jemez pumice	Sandoval, Rio Arriba, Santa Fe	industrial minerals	1950	1950-present	\$31,000,000	pumice, diatomite, sulfur	perlite, travertine
DIS173, Jemez Springs	Sandoval	metals	1849	1928–1937	\$4,000	Cu, Ag, Au, Pb	U, S
DIS174, La Ventana	Sandoval	uranium	1884	1904–1983	\$2,600,000	U, V, coal, humate	Se
DIS175, Mesa Portales	Sandoval	uranium	1950s	—	\$0	_	U, V
DIS176, Nacimiento	Sandoval, Rio Arriba	metals	1880	1880–1975	\$1,500,000	Cu, Ag, Au, Pb, Zn	U, V, Mn
DIS177, Ojito Spring	Sandoval	uranium	1960s	_	\$0	_	U, V

Other commodities	Types of Deposits	Description
Ag, Pb, Nb, Th, Be, asbestos, garnet	pegmatite, Vein and replacement deposits in Proterozoic rocks, disseminated Y-Zr deposits in alkaline rocks	Pegmatites, quartz veins in Proterozo metamorphic rocks.
Au, Cu, U	placer gold, sedimentary, sandstone uranium	Gold placer deposits near Las Vegas. potential sandstone uranium deposits Vegas basin.
Cu, Pb, Ag, Au, Zn, U, Mo, Be, asbestos	pegmatite, sedimentary- copper, Vein and replacement deposits in Proterozoic rocks,VMS	Mineralized quartz veins in Proteroze VMS deposits in graywacke. Stratabe sedimentary-copper deposits in sands of Pennsylvanian-Permian Sangre de Formation.
Cu, Ag	sandstone uranium, sedimentary-copper	Stratabound sedimentary-copper-uran deposits in sandstones of the Triassic Formation.
U, V, mica, feldspar, Ta, REE, Th, Mo	pegmatites, sedimentary- copper, Vein and replacement deposits in Proterozoic rocks	Stratabound sedimentary-copper dep sandstone. Placer gold deposits in Glo Sandstone along Pecos River between Villanueva. Pegmatites.
asbestos, mica	placer gold, Vein and replacement deposits in Proterozoic rocks, VMS	VMS deposits in metamorphosed seq of Proterozoic subaqueous volcanic a volcaniclastic sedimentary rocks. Also disseminated VMS deposits. Placer de
U, Te, Fe, Zn, perlite, Mn	volcanic-epithermal veins	Miocene to Pliocene veins filling fault fissures in Tertiary andesite flows, flo rhyolite and quartz monzonite stock.
_	sandstone uranium	Uranium deposits in Morrison Forma
U	epithermal Mn	Manganese is found in shales and sar the San Jose Formation in small disco bodies.
U, V	sandstone uranium	Sandstone uranium deposits in Jurass Morrison Formation.
U, V, Se, Mo	sandstone uranium	Uranium-selenium deposits in Galiste Formation.
perlite, travertine	pumice, diatomite, perlite, travertine, sulfur	Commercial pumice is in the Otowi M the Bandelier Tuff and the El Cajete F 1953–1954, a small amount of diator mined in the Santa Fe Group.
U, S	sandstone uranium, sedimentary-copper, travertine, placer gold, sulfur	Stratabound sedimentary-copper dep in sandstone, siltstone, and limestone Permian Abo Formation.
Se	sandstone uranium, coal, humate	Uranium deposits in shale and coal (I Formation).
U, V	sandstone uranium	Uranium deposits in Ojo Alamo Sanc
U, V, Mn	sedimentary-copper, sandstone uranium, Vein and replacement deposits in Proterozoic rocks, travertine, volcanogenic uranium	Stratabound sedimentary-copper dep sandstones of the Triassic Chinle For Minor deposits in sandstones and lim of Permian Abo Formation and Penn Madera Formation. Some veins in sho in Proterozoic quartz monzonite.
U, V	sandstone uranium	Uranium deposits in Morrison Forma

zoic	_
s. Includes its in Las	_
zoic granite. bound dstone e Cristo	_
ranium ic Chinle	_
eposits in Glorieta en Sena and	Priest mine (NMSM0074) supplied mica for windows to Spanish settlements. \$15,000 metals produced from district, \$10,000 produced from Priest mine.
equence : and lso deposits.	The Pecos mine was the largest lead and zinc producer in New Mexico from 1927 to 1939 and is one of the top 10 lead and zinc producers in New Mexico.
ults and low breccias, k.	One of the first cyanide mills in New Mexico was built at Albermarle mine
nation	_
andstones of continuous	Most manganese mined out.
issic	No production, exploration drilling in the 1970s, Included as a district by McLemore and Chenoweth (1989).
steo	No production. An estimated 800,000 lbs resoures at grade 0.09% U ₃ O ₈ . Included as a district by McLemore and Chenoweth (1989).
i Member of e Pumice. In comite was	_
eposits ne of the	Combined with Jemez Sulfur district.
(Dakota	_
ndstone.	No production, exploration drilling in the 1970s, Included as a district by McLemore and Chenoweth (1989).
eposits in ormation. imestones ansylvanian shear zones	Possible mining by early Spanaish explorers and/or Pueblo Indians.
nation	No production, Included as a district by McLemore and Chenoweth (1989).

District Id, District or Prospect Area (highlighted)	County	Major commodity catergory	Year of Discovery	Year of Initial Production-Year of Last Production	Estimated Cumulative Production (all commodities)	Commodities Produced	Other commodities	Types of Deposits	Description	Comments
DIS178, Placitas	Sandoval, Bernalillo	metals	1860s	1904–1961	\$2,400	Cu, Ag, Au, Pb, Zn	Ba, F, Fe	RGR, sedimentary-copper, Vein and replacement deposits in Proterozoic rocks, placer gold	Veins in faults and fissures in Proterozoic Sandia Granite and metamorphic rocks and Pennsylvanian Madera and Sandia Formations. Copper, barite, and silver in Chinle Formation. Small gold placer deposits reported in arroyos.	Spanish mining in 1500–1600s
DIS179, White Mesa	Sandoval	industrial minerals	1950s	1960-present	>\$20,000,000	gypsum	_	gypsum	Gypsum in the Todilto Formation	_
DIS180, Cerrillos	Santa Fe	metals	1680s	1879–1957	\$2,620,000	turquiose, Cu, Ag, Au, Zn, clay	Mo, Fe, U,	GPM-vein, porphyry copper, sandstone uranium, volcanogenic uranium	Veins filling shear zones and faults in Oligocene intrusions, Espinaso Volcanics, and Cretaceous Mancos Shale. A small copper porphyry at depth.	Possibly mined as early as 700 AD by Pueblo Indians; one of the oldest mining districts in U.S.
DIS182, El Cuervo Butte	Santa Fe	metals	1950s	—	\$0	—	Ba, Pb, Ag	RGR	Veins along fault in Permian Yeso Formation and Glorieta Sandstone.	No production. Included as a district by North and McLemore (1986).
DIS183, Glorieta	Santa Fe	metals	1900	1900–1905	\$5,000	Cu, Ag, Pb, Fe	V, U, Au,	replacement iron, sandstone uranium, sedimentary iron, sedimentary-copper, Vein and replacement deposits in Proterozoic rocks	Stratabound sedimentary-copper deposits in the Pennsylvanian–Permian Sangre de Cristo Formation. Minor copper-quartz veins in Proterozoic schist and amphibolite.	_
DIS184, La Bajada	Santa Fe, Sandoval	uranium	1900s	1914–1966	\$310,000	scoria, U, V, Cu, Ag, Mn	Te, Mo, Zn, Co, Ni, Fe, zeolites	epithermal manganese, igneous, Rio Grande Rift copper-silver (uranium) vein	Base-metal (with silver and uranium) veins filling a fault that cuts Oligocene Cieneguilla Limburgite and Espinaso Volcanics.	La Cienega district of File and Northrop (1966) combined with La Bajada because overlapping boundaries.
DIS185, Nambe	Rio Arriba, Santa Fe, Mora	industrial minerals	1900s	?	\$10,000	Nb, Be, mica	Cu, REE, garnet	pegmatite	Pegmatites in Proterozoic metamorphic rocks.	Aspen Mountain district of File and Northrop (1966) combined with Nambe because of overlapping boundaries.
IS186, New Placers	Santa Fe	metals	1839	1839–1968	\$5,750,000	Au, Ag, Cu, Pb, Zn, Mn, garnet	W, Mo, Fe, Te	GPM, placer gold	Skarn deposits in limestone adjacent to Tertiary San Lorenzo quartz monzonite stock, Castle Rock quartz monzonite and rhyolite dikes. Also veins filling fissures in porphyry and Madera Formation and placers derived from the lode deposits.	_
DIS187, Old Placers	Santa Fe	metals	1828	1828–1986	>\$4,000,000	Au, Ag, Cu, Pb	W, Fe, Te,	GPM, placer gold, porphyry copper	Mineralization filling faults in Tertiary monzonite stock and adjacent Cretaceous Mesaverde Formation. Disseminated mineralization in breccia (Mesaverde Formation and latite porphyry clasts) associated with latite sills and dikes. Gold placers derived from lodes.	One of the earliest gold rushes in western U.S. in 1828.
DIS188, San Jose	Rio Arriba, Santa Fe	uranium	1950s	1957	\$1,000	U, V	pyrophyllite	sandstone uranium	Uranium deposits in the Tesuque Formation.	Defined by location of uranium occurrenc NURE anonmalies, faults, and outcrop of Tesuque Formation
DIS189, Santa Fe	Santa Fe, San Miguel	metals	1880s	1956–1957	\$1,000	Ag, Cu, Mn, mica	Pb, Zn, W, Au, Mo, asbestos	Vein and replacement deposits in Proterozoic rocks, placer gold, VMS	Disseminated VMS deposits in Proterozoic schist and phyllite.	Jones Hill (NMSF0148) contains >5 millic short tons of ore (0.89% Cu, 1.98% Zn, 0.21% Pb, 20 ppm Ag, and 2 ppm Au) (histroic resource).
DIS272, Santa Fe Manganese	Santa Fe	metals	1917	1917	\$1,000	Mn	_	manganese	Manganese.	_
DIS190, Caballo Mountains	Sierra	metals	1881	1909–1960	\$430,000–1,750,000	Pb, F, Mn, Au, Ag, Fe, Cu, U, Mo, V	Th, Ba, REE, W, Nb, Ti, PGE, Be, Zn	Vein and replacement deposits in Proterozoic rocks, carbonate-hosted Pb- Zn (Cu, Ag) replacement, carbonate-hosted silver-manganese (Pb) replacement, episyenites (metasomatites), epithermal manganese, fluorite veins, igneous, placer gold, RGR, Rio Grande Rift copper-silver (uranium) vein, sandstone uranium, sedimentary, sedimentary iron, sedimentary-copper, syenite/gabbro-hosted Cu- Ag-PGE	Veins filling faults and jasperoids throughout range. Stratabound sedimentary-copper deposits in Permian Abo Formation. Veins in Proterozoic granite. Copper-silver veins cutting Proterozoic granite and overlying Paleozoic sedimentary rocks. Episyenites in Proterozoic rocks.	

8			
	District Id, District or Prospect Area (highlighted)	County	Major commo catergo

District Id, District or Prospect Area (highlighted)	County	Major commodity catergory	Year of Discovery	Year of Initial Production-Year of Last Production	Estimated Cumulative Production (all commodities)	Commodities Produced	Other commodities	Types of Deposits	Description	Comments
DIS191, Chloride	Sierra, Catron	metals	1879	1879	\$20,000,000	Ag, Cu, Pb, Zn, Au, Sn, zeolite	F, Be, Mo, Ba, gem, Sb, Te, V, U, Mn	Laramide skarn, placer gold, placer tin, tin veins, volcanic-epithermal vein, zeolites	Miocene veins filling faults in Tertiary andesite and latite flows, andesitic lahars, volcaniclastic sediments, and Pennsylvanian Madera Limestone. Amethyst (gemstone) found.	St. Cloud Mining Co. (a subsidiary of Imagin Minerals, Inc.) operates the largest zeolite mine in the U.S. at the Stone House mine (NMSI0915) and contains 18.3 million short tons of reserves with a yearly capacity of 100,000 short tons.
DIS192, Cuchillo Negro	Sierra, Socorro	metals	1879	1880	\$205,000	Cu, Pb, Zn, W, Fe, Ag, U, F	garnet, clay, Mo, Au, Be, Sn, asbestos, Te, Mn, zeolites	carbonate-hosted Pb-Zn (Cu, Ag) replacment, copper-lead-zinc skarn, Mo- W-Be contact-metasomatic deposits, placer tin, sedimentary-copper, tin veins, volcanic-epithermal vein	Skarn deposits in Pennsylvanian Madera Limestone near the contact with monzonite porphyry of the Cuchillo Mountain laccolith. Minor skarn deposits associated with rhyolite dikes. Stratabound sedimentary deposits in Abo Formation.	_
DIS274, Engle	Sierra	uranium	_	_	\$0	_	U, Mn	sandstone uranium	Small sandstone uranium occurrences.	no production
DIS193, Fra Cristobal	Sierra, Socorro	metals	1685	_	\$1,000	Mn	Cu, Pb, Zn, Au, Ag, F, Ba, REE, U, guano, gypsum	Vein and replacement deposits in Proterozoic rocks, epithermal manganese, sandstone uranium, RGR, sedimentary-copper, episyenites (metasomatites)	Veins filling faults in Proterozoic granite. Carbonate-hosted Au-Ag and epithermal manganese deposits are found in carbonate rocks. Gypsum deposits also are found in the Yeso Formation.	First mining claim in New Mexico filed by Pedro de Abalos on March 26, 1685.
DIS195, Grandview Canyon	Sierra	metals	1896	1907–1920	<\$20,000	Au, Cu, Ag, Pb	Te	RGR, sedimentary-copper, Vein and replacement deposits in Proterozoic rocks	Veins filling fissures and faults in Proterozoic schist. Veins and replacements filling faults along bedding planes in Lead Camp Limestone.	Combined with Sulphur Canyon district of File and Northrop (1966) because of overlapping boundaries and similar geology
DIS196, Hermosa	Sierra	metals	1879	1879–1956	<\$2,000,000	Au, Pb, Cu, Zn, Ag	Mo, Sb	carbonate-hosted Pb-Zn (Cu, Ag) replacment, carbonate-hosted silver- manganese (Pb) replacment	Veins filling fault zones in Silurian Fusselman Dolomite and Ordovician Cutter and Aleman Formations. Replacement deposits in Silurian Fusselman Dolomite near the contact with overlying Devonian Oñate Formation.	_
DIS197, Hillsboro	Sierra	metals	1877	1877–1982	\$8,500,000	Ag, Cu, Au, Pb, Zn, Mn, V, Mo	Mo, Te, As, W, asbestos, Fe	carbonate-hosted manganese replacement, carbonate-hosted Pb-Zn (Cu, Ag) replacment, carbonate-hosted silver-manganese (Pb) replacement, Laramide skarn, polymetallic vein, placer gold, porphyry copper	Veins filling faults in Late Cretaceous andesitic flows. Porphyry copper deposit in Late Cretaceous Copper Flat quartz-monzonite stock. Minor skarn and replacement deposits in Fusselman Formation. Gold placer deposits derived from lodes.	Copper Flat (NMSI0610) has 113 million short tons at 0.30% Cu, 0.009% Mo, .096 g/t Au, and 1.93 g/t Ag (NI43-101 reserves)
DIS198, Hot Springs	Sierra	metals	1930	1934–1956	\$70,000	Cu, Pb, Ag, Mn	U, Cu	carbonate-hosted manganese replacement, carbonate-hosted silver-manganese (Pb) replacement, RGR	Veinlets and disseminated deposits in limestone and dolomite of the Ordovician Bat Cave Formation and sandstone of the Cable Canyon Sandstone Member. Barite-galena veins in Aleman Formation limestone.	_
DIS199, Kingston	Sierra	metals	1880	1880–1957	\$6,600,000	Pb, Cu, Zn, Mn, Ag, Au	W, Sb, U, pumicite	carbonate-hosted Pb-Zn (Cu, Ag) replacment, carbonate-hosted silver- manganese, sedimentary- copper, volcanic-epithermal vein	Replacement and vein deposits in Silurian Fusselman Dolomite localized by faults and the contact with Devonian Percha Shale. Minor vein deposits in other Paleozoic and Proterozoic rocks.	_
DIS200, Lake Valley	Sierra	metals	1878	1878–1957	\$5,400,000	Ag, Mn, Pb, Cu, Au, limestone	Mo, V, As, Sb	aggregate, carbonate-hosted silver-manganese (Pb) replacment	Oxidized replacement deposits in Mississippian Lake Valley Limestone, the most important of which are near a fault contact with Tertiary Mimbres Peak Rhyolite.	_
DIS201, Macho	Sierra	metals	1879	1879–1977	\$679,000	Au, Ag, Pb, Cu, Zn	V, Mn, Ba, Mo	advanced argillic alteration, alunite, carbonate-hosted silver-manganese (Pb) replacment, volcanic- epithermal vein	Tertiary veins filling breccia zones and fissures in Tertiary Macho Andesite. Carbonate-hosted Pb-Zn replacement deposits found in drill core in the Fusselman Dolomite at depth of 3,795 ft.	_
DIS202, Pittsburg	Sierra	metals	1901	1902–1968	\$220,000	Au, Ag	-	placer gold	Gold placer deposits in Quaternary gravels derived from small Proterozoic vein deposits in the Caballo Mountains.	_

_

Comments

District Id, District or Prospect Area (highlighted)	County	Major commodity catergory	Year of Discovery	Year of Initial Production-Year of Last Production	Estimated Cumulative Production (all commodities)	Commodities Produced	Ty ities	Types of Deposits	Description	Comments
52.54, Salado Duntains	Sierra	industrial minerals	1970	_	\$0	Fe	rej	pegmatite, RGR, Vein and replacement deposits in Proterozoic rocks	Fluorite in jasperoids and marble along five parallel faults. Pegmatites and veins found in Proterozoic rocks.	No production. Minerals Explorat Department of Midwest Oil Corp. discovered a deposit containing 3.3 short tons of fluorite grading 17.6°
S203, Salinas Peak	Sierra	metals	1655	1935–1948	<\$5,000	Ag, Cu, Au, Pb, Zn, F	Gi (u:	replacement iron, RGR, Ric Grande Rift copper-silver (uranium) vein, sedimentary iron	unconformable contact between Proterozoic	Bearden Canyon and Goodfortune districts of File and Northrop (196 combined with Salinas Peak becaus similar geology.
IS194, San Mateo ountains	Sierra, Socorro	metals	1900s	_	\$10,000	Au, Ag, U	· 1	placer gold, placer tin, volcanic-epithermal vein	Veins in faults and fissures in Tertiary andesite, andesite breccia, and rhyolite tuff and flows.	
IS204, Taylor Creek	Sierra, Catron	metals	1918	1919–1969	\$7,000-8,000	Sn, Mn, kaolin	alı ma ka	advanced argillic alteration, alunite, epithermal manganese, hydrothermal kaolin, placer tin, rhyolite- hosted tin, tin veins	Tin found in miarolitic cavities within rhyolite, thin veins and veinlets cutting rhyolite, disseminations in rhyolite, and tin placer deposits. Several altered areas contain kaolin deposits.	At least 137,763 lbs of concentrate 15–60% tin produced. Kline Mour deposit is estimated to contain mo 200 million tons of kaolin (non 43 historic resource). In 1969, 900 sh were mined for absorbent.
IS205, Tierra Blanca	Sierra	metals	1885	1885–1972	\$270,000	Ag, Cu, Pb, Zn, Au, W	ma	carbonate-hosted silver- manganese (Pb) replacment. sedimentary iron, volcanic- epithermal vein	Vein and replacement deposits in Silurian Fusselman Dolomite near the contact with Devonian Percha Shale. Some veins in Tertiary rhyolite.	No production 1955–1970.
IS206, Abbe Spring	Socorro	metals	1870	1904	\$1,000	Cu, Pb, Ag	vo	volcanic-epithermal vein	Veins filling faults between Triassic Chinle Formation and Cretaceous Dakota Sandstone. Mineralized faults in Eocene Baca Formation.	_
S207, Bear ountains	Socorro	metals	1983	_	\$0	_	n, Cu vo	volcanic-epithermal vein	Veins in Oligocene La Jara Peak Basaltic Andesite along the Hells Mesa fault.	no production
IS209, Cat Iountain	Socorro	metals	1870	_	\$1,000	Ag, Cu, Au	J vo	volcanic-epithermal vein	Veins filling fissures in Oligocene Spears Formation and Permian Abo Formation. Also disseminated copper-silver mineralization in Oligocene Rockhouse Canyon Tuff.	_
S210, Chupadera ountains	Socorro	metals	1900s	_	\$0	_	ca ve de	volcanic-epithermal vein, carbonatite, REE-Th-U veins, Vein and replacement deposits in Proterozoic rocks	Fracture-filling zones in Proterozoic schist. Carbonatites.	no production
S211, Chupadero	Socorro	metals	1800s	1959–1960	<\$1000	Cu, Ag	sil sec an	Rio Grande Rift copper- silver (uranium) vein, RGR, sedimentary-copper, Vein and replacement deposits in Proterozoic rocks	granite and limestone.	_
IS212, Council ock	Socorro	metals	1881		\$1,000	Pb, Fe, Ag	Cu, vo	volcanic-epithermal vein	Veins filling faults in Oligocene Spears Formation. Highest grades at fault intersections.	Possible early Spanish workings.
IS213, Hansonburg	Socorro	metals	1872	1872–1957	\$1,700,000	Ag, Cu, Pb, Au, Zn, Fe, Ba	R	RGR	Veins and irregular bodies filling open spaces in karstified Council Springs Member of the Pennsylvanian Madera Limestone.	Combined with Carthage district of Northrop (1966) because of similar
IS214, Hook Ranch- iley	Socorro	uranium	1950s	1954–1961	\$40,000	U, V	vo	sandstone uranium, volcanic-epithermal vein, volcanogenic uranium	Roll-type sandstone uranium deposits are found along a paleosol formed at the top of the Crevasse Canyon Formation, just below the Eocene Baca Formation.	_
IS215, Hop Canyon	Socorro	metals	1880	1913–1941	\$1,000	Au, Ag, Cu, Pb	,Fe vo	volcanic-epithermal vein	Veins in fissures and faults in Oligocene Hells Mesa Tuff, Sawmill Canyon Formation, and along rhyolite and mafic dikes cutting Hells Mesa Tuff.	_
S216, Jones	Socorro	metals	1900	1942–1943	\$1,000	Fe	Gl	GPM-Fe skarn	Skarn deposits in Yeso limestone adjacent to monzonite dikes.	_
IS217, Joyita Hills	Socorro	metals	1880	1915	\$1,000	Ag, Pb, F	sil	Rio Grande Rift copper- silver (uranium) vein, RGR, sandstone uranium	Veins in fissures in Proterozoic gneiss and along the contact of Proterozoic rocks with Oligocene volcanic rocks and Pennsylvanian and Permian sedimentary rocks.	_

District Id, District or Prospect Area (highlighted)	County	Major commodity catergory	Year of Discovery	Year of Initial Production-Year of Last Production	Estimated Cumulative Production (all commodities)	Commodities Produced	Other commodities	Types of Deposits	Description
DIS218, Ladron Mountains	Socorro	metals	1868	_	\$503,500	U, V, Cu, Pb, F, Mn, Ag	Zn, Ba, Mo, W, Au	Rio Grande Rift copper- silver (uranium) vein, RGR, Vein and replacement deposits in Proterozoic rocks, placer gold	Veins filling fissures in Proterozoic Cap granite and Proterozoic metasediments. uranium veins along fault between Sant Group sedimentary rocks and Capirote at the Jeter mine (NMSO0023).
DIS219, Lemitar Mountains	Socorro	metals	1880	_	\$1,000	Cu, Pb, Ba, Ag, Mn, U	F, Zn, Ti, Nb, REE, Th	carbonatite, episyenites (metasomatites), REE- Th-U veins, RGR, Vein and replacement deposits in Proterozoic rocks	Veins with minor replacement along the unconformable contact of Proterozoic r overlying Paleozoic sedimentary rocks, the contact of Proterozoic mafic dikes i granite, associated with Ordovician car dikes, and in fissures in Paleozoic limes
DIS220, Luis Lopez	Socorro	metals	1910s	1942–1958	\$276,000	Mn, Fe	Au, Ag, Zn, Pb, W, Ni, Co, Ba	epithermal manganese, volcanogenic uranium	Miocene to Pliocene manganese veins in volcanic rocks.
DIS221, Magdalena	Socorro	metals	1866	1866–1970	>\$46,000,000	Zn, Pb, Cu, Ag, Mn, Au, perlite	F, Ba, W, V, Mo, asbestos, garnet	carbonate-hosted Pb-Zn (Cu, Ag) replacment, volcanic-epithermal vein	Skarn, replacement, and vein deposits in Mississippian Kelly Limestone and in Pennsylvanian Sandia and Madera Forr associated with Tertiary Nitt stock.
DIS222, Mockingbird Gap	Socorro, Sierra	metals	1900	1934–1941	\$4,000	Pb, Ba, F, Ag	Cu, Zn	Rio Grande Rift copper- silver (uranium) vein, RGR, Vein and replacement deposits in Proterozoic rocks	Veins filling faults between Proterozoic and quartzite and Paleozoic sedimentar
DIS223, North Magdalena	Socorro	metals	1863	1957	\$1,000	Ag, Pb, Ba, Cu, Au	V, Zn	carbonate-hosted Pb-Zn (Cu, Ag) replacement,volcanic- epithermal vein	Veins filling faults and fissures in Oligo Jara Peak Basaltic Andesite.
DIS230, Ojo Caliente No. 2	Socorro	metals	1900s	_	\$1,000	Cu, Ag, Pb, U?	Au, Mn, Be	volcanic-epithermal vein, volcanogenic Be	Volcanic-epithermal veins and beryllium veins filling fissures in Tertiary andesite flow in an intensely altered area.
DIS224, Rayo	Socorro	metals	1900s	1900s	\$1,000	Ag, Cu	U, V	sedimentary-copper	Stratabound sedimentary-copper depos sandstones of the Permian Yeso Format
DIS225, Rosedale	Socorro	metals	1882	1882–1981	\$500,000	Au, Ag	F, U, Cu, Mn	volcanic-epithermal vein, placer gold	Veins in faults cutting Oligocene South Tuff. Gold placers.
DIS226, San Jose	Socorro	metals	<1900	1900–1946	\$40,000	Au, Zn, Pb, Cu, Ag	Mo, Mn	advanced argillic alteration, alunite, volcanic-epithermal vein, volcanogenic uranium	Veins in faults cutting Oligocene Spears Formation and Vicks Peak Tuff. Acid-su alteration older than veins.
DIS227, San Lorenzo	Socorro	metals	1901	1901	\$1,000	Cu, Ag	Au, U	sandstone uranium, volcanic-epithermal vein, volcanogenic uranium	Veins filling faults in middle Tertiary an
DIS228, Socorro	Socorro	metals	1950s	1955–1963	\$70,000	U, V	Cu	Rio Grande Rift copper- silver (uranium) vein, sandstone uranium	Uranium veins along faults.
DIS229, Socorro Peak	Socorro	industrial minerals	1867	1867–present	\$11,000,000 (also \$18,000,000 from smelter)	Ag, perlite, Pb, kaolin	Ba, F, W, V, Au, As, Br, Mn, Mo	volcanic-epithermal vein, perlite, smelter	Miocene veins filling faults in Miocene Peak Rhyolite and underlying Popotosa Formation. Some veins also cut Pennsyl Sandia and Madera Formations. Perlite active mine in 2015.
DIS231, Water Canyon	Socorro	metals	1868	1904–1956	\$10,000	Cu, Pb, Au, Ag	Zn, Mn	carbonate-hosted Pb-Zn (Cu, Ag) replacment, volcanic-epithermal vein	Veins in volcanic rocks and skarn and replacement deposits in Mississippian K Limestone. Veins filling faults between Proterozoic and younger rocks.
DIS232, La Cueva	Taos	uranium	1950s	_	\$0	_	graphite, U, Be, mica, REE, Th, Au, Cu, Zn	Vein and replacement deposits in Proterozoic rocks, pegmatite, REE-Th-U veins	Quartz veins in Proterozoic granite.
DIS233, La Virgen	Taos	metals	1826		\$0		Cu, Ag, Pb, Zn, Au	VMS	VMS deposits in Proterozoic schists.
DIS234, M.I.C.A.	Taos	industrial minerals	1959	1959–2004	\$9,000,000	mica	_	mica	Mica produced from Proterozic muscov quartz schist.

rozoic Capirote asediments. Copper- etween Santa Fe Id Capirote granite 23).	
nt along the roterozoic rocks and tary rocks, along hafic dikes intruding lovician carbonatite lozoic limestone.	_
nese veins in Tertiary	_
n deposits stone and in 1adera Formations t stock.	Includes the Kelly mine, which is known for world-class smithsonite specimens. In 1904–1928, the district produced 42% of Zn and 34% of Pb mined in New Mexico.
Proterozoic granite sedimentary.	_
es in Oligocene La	
nd beryllium-bearing ry andesite-latite area.	The Beryllium Group, LLC controlled the Apache Warm Springs Be deposit in 2001–2002, drilled, and reported a resource of 43,060 short tons of Be.
pper deposits in eso Formation.	_
cene South Canyon	_
cene Spears Tuff. Acid-sulfate	_
Tertiary andesite.	_
	_
n Miocene Socorro 1g Popotosa cut Pennsylvanian ons. Perlite only	Silver produced 1867-1900. Perlite produced 1949-2015. Possible pre-1867 Spanish workings. Billings smelter produced \$18 million worth of Pb, Ag, Au. Socorro perlite mine was one of the first perlite mines in the US when it opened in 1949.
skarn and sissippian Kelly s between sks.	_
granite.	no production
e schists.	no production
ozic muscovite	Probable early Pueblo Indian production. Reserves exceed 4 million short tons. Property turned over to the Picuris Pueblo.

District Id, District or Prospect Area (highlighted)	County	Major commodity catergory	Year of Discovery	Year of Initial Production-Year of Last Production	Estimated Cumulative Production (all commodities)	Commodities Produced	Other comm	r nodities	Types of Deposits	Description
DIS235, No Agua	Taos, Rio Arriba	industrial minerals	1948	1950-present	>\$10,000,000	perlite, scoria	_		perlite, scoria	Perlite and scoria produ- materials.
DIS236, Picuris	Taos, Rio Arriba	metals	1900	1902–1955	\$3,000	Au, Ag, Cu, W, turquoise, Be, Li, Ta, Bi, Nb, mica, feldspar, calcite	Sn, sill	ca, Nb, limanite, e, asbestos, hyllite,	Vein and replacement deposits in Proterozoic rocks, pegmatite, placer gold	Mineralized quartz vein mineralization, and oxic mineralization filling fra Ortega Quartzite. Gold
DIS237, Questa	Taos	metals	1866	1918–2014	>\$100,000,000	Мо	Be, F, J	Mn, Fe	alunite, porphyry molybdenum (tungsten)	Porphyry molybedenum in altered areas.
DIS238, Red River	Taos, Colfax	metals	1826	1867–1956	>\$100,000	Au, Ag, Cu, Pb, Zn, U		, Te, Be, ros, Mn,	alunite, placer gold, porphyry molybdenum (tungsten), Vein and replacement deposits in Proterozoic rocks, volcanic- epithermal vein	Miocene quartz veins in rocks and Oligocene rhy andesite of the Latir vol fracture zone of Questa deposits.
DIS239, Rio Grande Valley	Taos	metals	1600	1902–1935	<\$20,000	Au	—		placer gold	Placer gold in the Rio G River and Embudo
DIS240, Twining	Taos	metals	1869	1880	\$5,000	Au, Ag, Cu	Mo, P	b, Zn, Bi	Vein and replacement deposits in Proterozoic rocks, VMS	Quartz veins and dissen Proterozoic mafic gneiss
DIS241, Chupadera Mesa	Torrance	metals	1900	1964–1975	\$1,000	Fe	Cu, Aş	g	GPM (Fe skarn)	Iron deposits, either ska adjacent to monzonite c
DIS271, Duran	Torrance	metals	?	_	<\$100	Fe	Au		GPM (Fe skarn)	Iron deposits, either skarr Formation adjacent to mo
DIS242, Edgewood	Torrance	metals	?	_	<\$1000	Ва	Ag, F,	Pb	RGR	Barite-fluorite veins in P Formation.
DIS243, Estancia Salt	Torrance	industrial minerals	1581	1660–1920s	\$1,000	salt	U, B, g Sr, Li,	gypsum, Mg	evaporite, salt, surfical uranium deposits, gypsum	Playa lakes surrounded
DIS256, Lobo Hill	Torrance	industrial minerals	1980	1990-present	<\$10,000	aggregate	REE, U	U, Th	aggregate, carbonatite, episyenites (metasomatites)	Carbonatite and episyer
DIS244, Manzano Mountains	Torrance, Valencia	metals	before 1960	_	\$0	_	Cu, Ph gems,	b, Ag, Au, talc	Vein and replacement deposits in Proterozoic rocks, gems, talc, volcanic- epithermal vein, VMS	Veins filling faults and s Proterozoic argillaceous
DIS245, Pedernal Hills	Torrance	metals	?	—	<\$1,000	Cu, Ag, Au	Fe, U,	Th, REE	episyenites (metasomatites), Vein and replacement deposits in Proterozoic rocks, VMS	Veins filling fissures in F greenstones. Episyenites et al. 1986).
DIS246, Scholle	Valencia, Socorro, Torrance	metals	1902, Spanish likely mined after 1629	1915–1961	\$300,000	Cu, Ag, Au, Pb, Ra, limestone	U, V		sandstone uranium, sedimentary-copper, Vein and replacement deposits in Proterozoic rocks	Stratabound sedimentai Permian Bursum, Abo, a High Ca limestone near
DIS247, Black Mesa	Union	metals	1900	1956	\$500	Cu, Ag	U, V		collapse breccia pipe,	Mineralization in clastic

	Torrance		after 1629			ra, miestone		and replacement deposits in Proterozoic rocks	High Ca limestone near Abo Pass.
DIS247, Black Mesa	Union	metals	1900	1956	\$500	Cu, Ag	U, V	collapse breccia pipe, sandstone uranium, sedimentary-copper	Mineralization in clastic plugs and sa in Triassic sandstones.
DIS248, Folsom	Union, Colfax	industrial minerals	1903	early 1900s–present	>\$10,000,000	scoria	Au	placer gold, scoria	Gold reported in quartz stringers in ⁷ basalt. Small amounts of placer gold gravels of the Cimarron River valley. scoria deposits.
DIS269, Northeastern Union County	Union	uranium	1958	_	\$0	—	U	limestone uranium	Uraniferous marlstones in Morrison
DIS249, Peacock Canyon	Union	metals	?	_	\$0	—	Cu, Au, Ag	, U sedimentary-copper	Stratabound sedimentary-copper dep sandstones of Triassic Chinle Format
DIS251, Mesa Aparejo	Valencia	industrial minerals	1950s	1961–present	>\$1,000,000	travertine	_	travertine	New Mexico Travertine Inc. is currer producing travertine for dimension st the Lucero quarry.
DIS252, Romero Ranch	Valencia, Cibola	metals	1929	1929–1956	\$3,000	Ag, Cu	U	sandstone uranium, sedimentary-copper	Stratabound sedimentary-copper dep limestones and conglomerates of Tria

Perlite and scoria produced for construction materials.	Includes the Cerro Montosa district of File and Northrop (1966).
Mineralized quartz veins, disseminated mineralization, and oxidized-copper mineralization filling fractures in Proterozoic Ortega Quartzite. Gold placers.	Mined lepidolite in 1919–1930, microlite in 1942–1947, and beryl in 1950–1958 from Harding mine (NMTA0015). Historic resources at Copper Hill (NMTA0014) are estimated at 46,500,000 short tons of 0.42% Cu.
Porphyry molybedenum deposit. Alunite found in altered areas.	Total production from Questa (NMTA0017) is >106 million short tons Mo with 442,000 contain tons Mo. Log Cabin (NMTA0496) 53,400 contained tons Mo.
Miocene quartz veins in Proterozoic granitic rocks and Oligocene rhyolite, latite, and andesite of the Latir volcanic field. Along ring- fracture zone of Questa caldera. Gold placer deposits.	Possible Spanish mining prior to 1680. PGE reported but not confirmed (McLemore et al., 1998).
Placer gold in the Rio Grande between Red River and Embudo	No significant resources remain.
Quartz veins and disseminated mineralization in Proterozoic mafic gneiss.	Gold placer discovered 1869 in Rio Hondo.
Iron deposits, either skarn or hydrothermal, adjacent to monzonite dikes and sills.	_
Iron deposits, either skarn or hydrothermal, in Yeso Formation adjacent to monzonite dikes and sills.	_
Barite-fluorite veins in Pennsylvanian Madera Formation.	_
Playa lakes surrounded by gypsum dunes.	Spanish found lakes in 1581. Prior mining by Pueblo Indians.
Carbonatite and episyenites at aggregate quarry.	Limestone production occurred in the 1990s. Episyenites and metamorphic rocks quarried for crushed rock.
Veins filling faults and shear zones in Proterozoic argillaceous metasediments.	No production.
Veins filling fissures in Proterozoic granite and greenstones. Episyenites. Possible VMS (Roberts et al. 1986).	Berry mine produced unkown amount of Au, Ag, Cu.
Stratabound sedimentary-copper deposits in the Permian Bursum, Abo, and Yeso Formations. High Ca limestone near Abo Pass.	_
Mineralization in clastic plugs and sandstones in Triassic sandstones.	_
Gold reported in quartz stringers in Tertiary basalt. Small amounts of placer gold in Recent gravels of the Cimarron River valley. Large scoria deposits.	_
Uraniferous marlstones in Morrison Formation.	No production, Included as a district by McLemore and Chenoweth (1989).
Stratabound sedimentary-copper deposits in sandstones of Triassic Chinle Formation.	No production.
New Mexico Travertine Inc. is currently producing travertine for dimension stone from the Lucero quarry.	_
Stratabound sedimentary-copper deposits in limestones and conglomerates of Triassic Chinle Formation.	_

BLANK PAGE

INSIDE BACK COVER



OUTSIDE BACK COVER