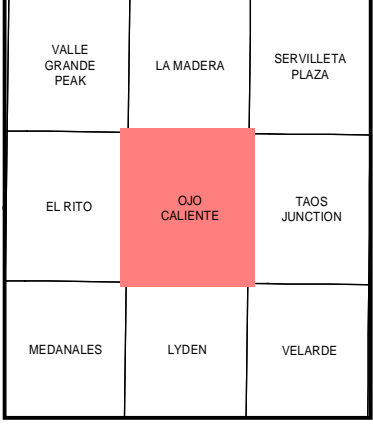


Base from U.S. Geological Survey 1953, from photographs taken 1947 and field checked in 1953.
Map edited in 1984
1927 North American datum, UTM projection -- zone 13N
1000-meter Universal Transverse Mercator grid, zone 13, shown in red

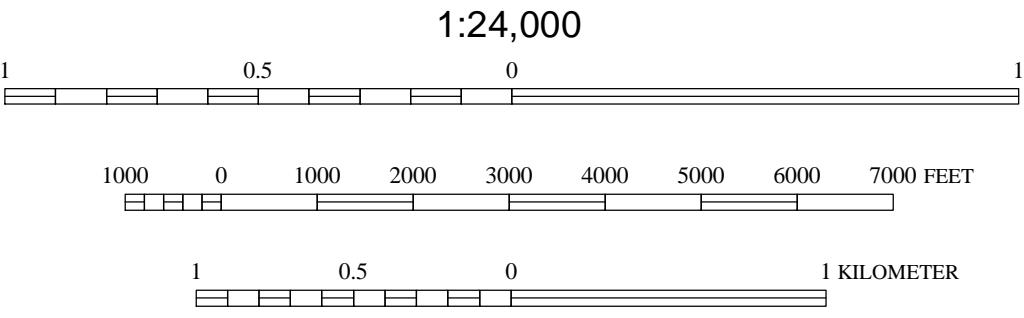



QUADRANGLE LOCATION

This draft geologic map is preliminary and will undergo revision. It was produced from either scans of hand-drafted originals or from digitally drafted original maps and figures using a wide variety of software, and is currently in cartographic production. It is being distributed in this draft form as part of the bureau's Open-file map series (OFGM), due to high demand for current geologic map data in these areas where STATEMAP quadrangles are located, and it is the bureau's policy to disseminate geologic data to the public as soon as possible.

After this map has undergone scientific peer review, editing, and final cartographic production adhering to bureau map standards, it will be released in our Geologic Map (GM) series. This final version will receive a new GM number and will supercede this preliminary open-file geologic map.

DRAFT



New Mexico Bureau of Geology and Mineral Resources

Open-file Geologic Map 101

New Mexico Bureau of Geology and Mineral Resources
New Mexico Tech
801 Leroy Place
Socorro, New Mexico
87801-4796

[505] 835-5490
<http://geoinfo.nmt.edu>

This and other STATEMAP quadrangles are (or soon will be) available for free download in both PDF and ArcGIS formats at:

<http://geoinfo.nmt.edu/publications/maps/geologic/ofgm/home.html>

Geologic map of the
Ojo Caliente 7.5 - Minute quadrangle,
Rio Arriba and Taos Counties, New Mexico

May 2005

by
Koning, Daniel; Karlstrom, Karl; May, Judson; Skotnicki, Steve;
Horning, Robert; Newell, Dennis; Muehlberger, William

COMMENTS TO MAP USERS

A geologic map displays information on the distribution, nature, orientation, and age relationships of rock and deposits and the occurrence of structural features. Geologic and fault contacts are irregular surfaces that form boundaries between different types or ages of units. Data depicted on this geologic quadrangle map may be based on any of the following: reconnaissance field geologic mapping, compilation of published and unpublished work, and photogeologic interpretation. Locations of contacts are not surveyed, but are plotted by interpretation of the position of a given contact upon a topographic base map; therefore, the accuracy of contact locations depends on the scale of mapping and the interpretation of the geologist(s). Any enlargement of this map could cause misunderstanding in the detail of mapping and may result in erroneous interpretations. Site-specific conditions should be verified by detailed surface mapping or subsurface exploration. Topographic and cultural changes associated with recent development may not be shown.

Cross sections are constructed based upon the interpretations of the author made from geologic mapping, and available geophysical, and subsurface (drillhole) data. Cross-sections should be used as an aid to understanding the general geologic framework of the map area, and not be the sole source of information for use in locating or designing wells, buildings, roads, or other man-made structures.

The map has not been reviewed according to New Mexico Bureau of Geology and Mineral Resources standards. The contents of the report and map should not be considered final and complete until reviewed and published by the New Mexico Bureau of Geology and Mineral Resources. The views and conclusions contained in this document are those of the authors and should not be interpreted as necessarily representing the official policies, either expressed or implied, of the State of New Mexico, or the U.S. Government.