
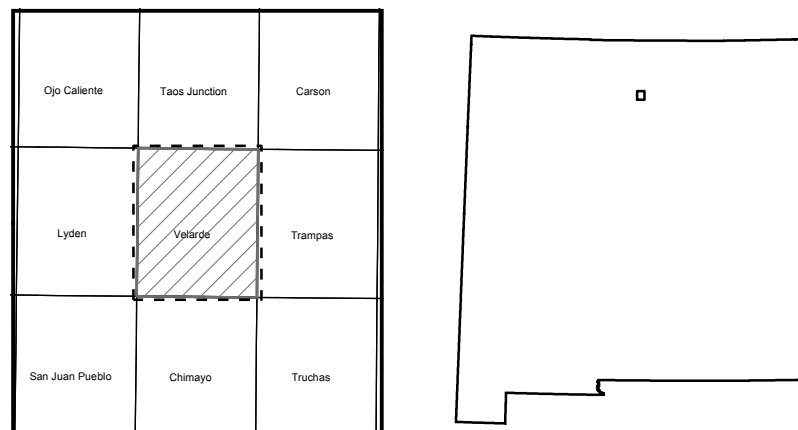
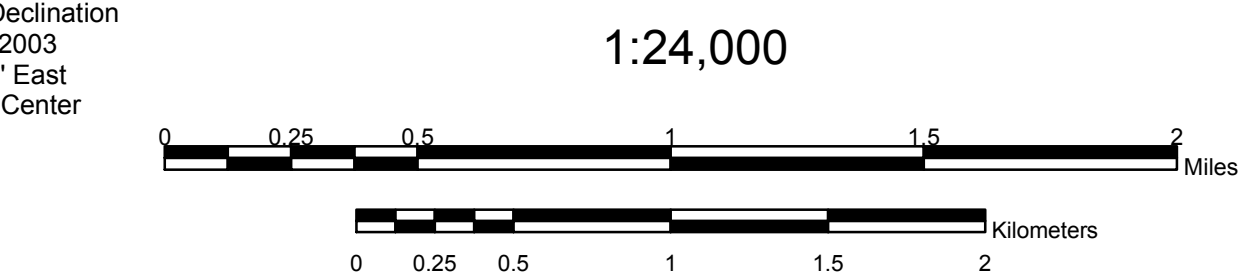


Base from U.S. Geological Survey 1953
1927 North American datum, UTM projection - zone 13
1000-meter Universal Transverse Mercator grid, zone 13, shown in red



Magnetic Declination
May, 2003
10° 10' East
At Map Center

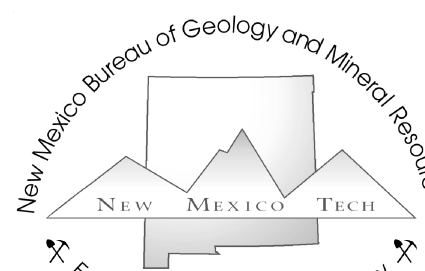


CONTour INTERVAL 25 FEET
NATURAL, GEOMETRIC MEANS, 1000 FEET

Geologic Map of the Velarde 7.5 - minute quadrangle by Daniel J. Koning and Scott Aby

May 2003

1:24,000



DRAFT
NMBGMR OF-GM 79

New Mexico Bureau of Geology
New Mexico Tech
801 Leroy Place
Socorro, NM 87801-4796

(505) 835-5420
http://geoinfo.nmt.edu

This and other maps are available in PDF format from:
http://geoinfo.nmt.edu/statemap

or contact:
NMBGMR Publications - (505) 835-5410
NMBGMR Geologic Information Center - (505) 835-5415

